ALLEN, TX 75002

EXECUTIVE SUMMARY



OFFERING SUMMARY

Available SF:

Lease Rate:

Building Size:

PROPERTY OVERVIEW

Strong visibility on the northwest corner of E Main St and N Malone Rd with up to 4,478 Sq Ft available. 87,120 sf vacant land available for BTS or land lease.

Currently Occupied | Inquire if Interested

9,641 SF

91,598 SF



http:legacypro.com

ALLEN, TX 75002

ADDITIONAL PHOTOS







ALLEN, TX 75002

	ADDITIONAL PHOTOS

ALLEN, TX 75002

PLANS



LEASE INFORMATION

Negotiable	Lease Term:	-	Lease Type:
Currently Occupied Inquire if Interested	Lease Rate:	-	Total Space:

AVAILABLE SPACES

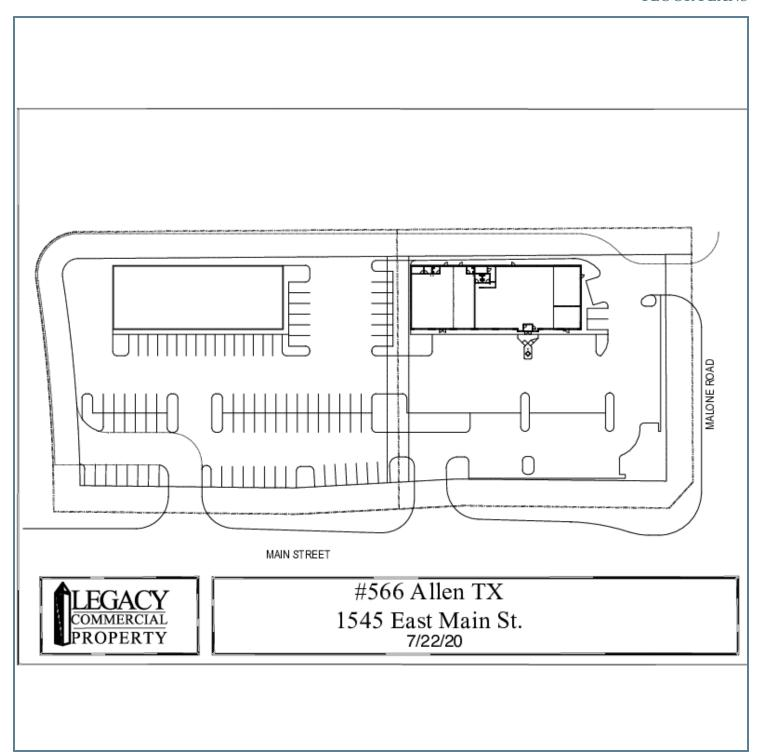
SUITE	TENANT	SIZE	TYPE	RATE	DESCRIPTION
1545 E Main St	Cozi Dental PLLC	2,400 SF	NNN	-	-
1545 E Main St					-
1545 E Main St					-
1545 E Main St					-

ALLEN, TX 75002

SITE PLAN

ALLEN, TX 75002

FLOOR PLANS



ALLEN, TX 75002

RETAILER MAP



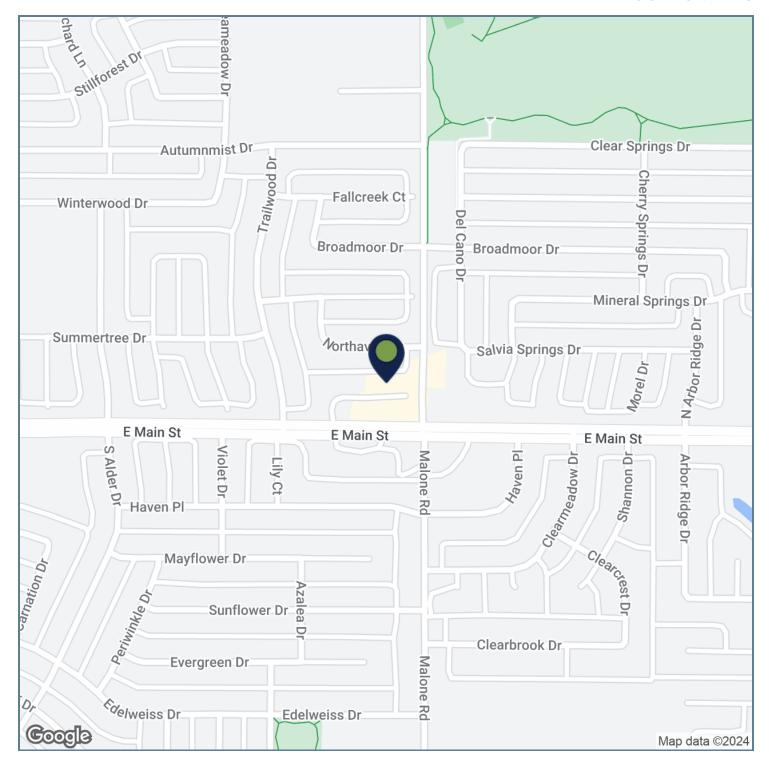
ALLEN, TX 75002

RENT ROLL

TENANT NAME				UNIT NUMBER	UNIT SIZE (SF)
COZI DENTAL VACANT GIDEON SCHOOL FAMILY VIDEO (AVAILABLE) MARCOS PIZZA VACANT LAND				A B C D E BTS	2,400 1,200 1,200 3,278 1,563 87,120
COZI DENTAL PLLC JUST SMOKE ATA/KARATE FOR KIDS MARCO'S PIZZA	200 260 400 500	2,400 1,200 4,478 1,563	\$0 \$0 \$0 \$0	24.89 12.45 46.45 16.21	\$0.00 \$0.00 \$0.00 \$0.00
Total					96,761

ALLEN, TX 75002

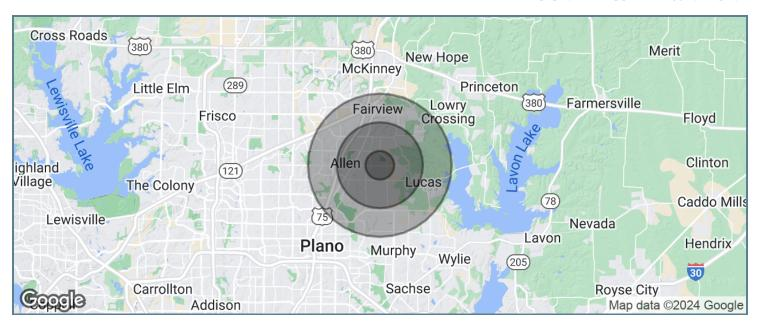
LOCATION MAPS





ALLEN, TX 75002

DEMOGRAPHICS MAP & REPORT



POPULATION	1 MILE	3 MILES	5 MILES
Total population	11,482	56,682	133,439
Median age	33.9	34.5	34.5
Median age (Male)	32.9	34.1	34.2
Median age (Female)	35.0	34.8	34.8
HOUSEHOLDS & INCOME	1 MILE	3 MILES	5 MILES
Total households	3,744	18,427	44,292
# of persons per HH	3.1	3.1	3.0
Average HH income	\$101,240	\$105,080	\$106,387
Average house value	\$193,807	\$232,598	\$250,799

^{*} Demographic data derived from 2020 ACS - US Census