

1.5 ACRE OUTPARCEL HWY 484 NORTHSIDE

SW HWY 484 OCALA, FL 34473

Bartow McDonald IV Managing Director O: 352.274.3800 bartow.mcdonald@svn.com

Google

ROPERTY

2018 Go

Im

Advisor

BARTOW MCDONALD IV

Managing Director



2452 NE 3rd Street Suite B Ocala, FL 34470 T 352.274.3800 C 352.274.3800 bartow.mcdonald@svn.com FL #BK3143865

PROFESSIONAL BACKGROUND

Bartow McDonald IV is an entrepreneur who serves as managing director for SVN in Ocala, FL, where he enjoys working on commercial real estate deals in North Central Florida.

Prior to joining SVN, McDonald served as the vice president of acquisitions and development for Cope Properties, Inc. in Ocala, Florida where he was responsible for the acquisition, entitlement, and marketing of portfolio and client properties.

Previously, McDonald served as the founder and chief executive officer of two start-up companies; Bluewire, a service based electrical solutions company and StoreParts, an e-commerce company that supplied supply chain management technology to the supermarket and food retail industries.

Before starting two companies, McDonald spent six years working for a fastgrowing international manufacturing firm, where he gained in-depth industrial experience through his leadership positions in manufacturing operations, distribution, logistics, and marketing.

In the early 1990's, McDonald served in college leadership with Young Life and interned with the Southwestern Company and Merrill Lynch.

McDonald previously served as chairman of the board for RMI (Reciprocal Ministries International), board member of Ocala Chamber of Commerce, the Central Florida Commercial Association of Realtors, chairman of the regional advisory board of directors for RBC Bank and as a director on the advisory board for Wachovia Bank. In addition, he has participated as a conference speaker for the Florida Venture Capital Forum, the Food Marketing Institute and has been quoted in the Wall Street Journal and Forbes.

McDonald earned his MBA and Bachelor of Science from the University of Florida in Gainesville, Florida.

Sight fishing and bow hunting are two things that will get him up before sunrise.

EDUCATION

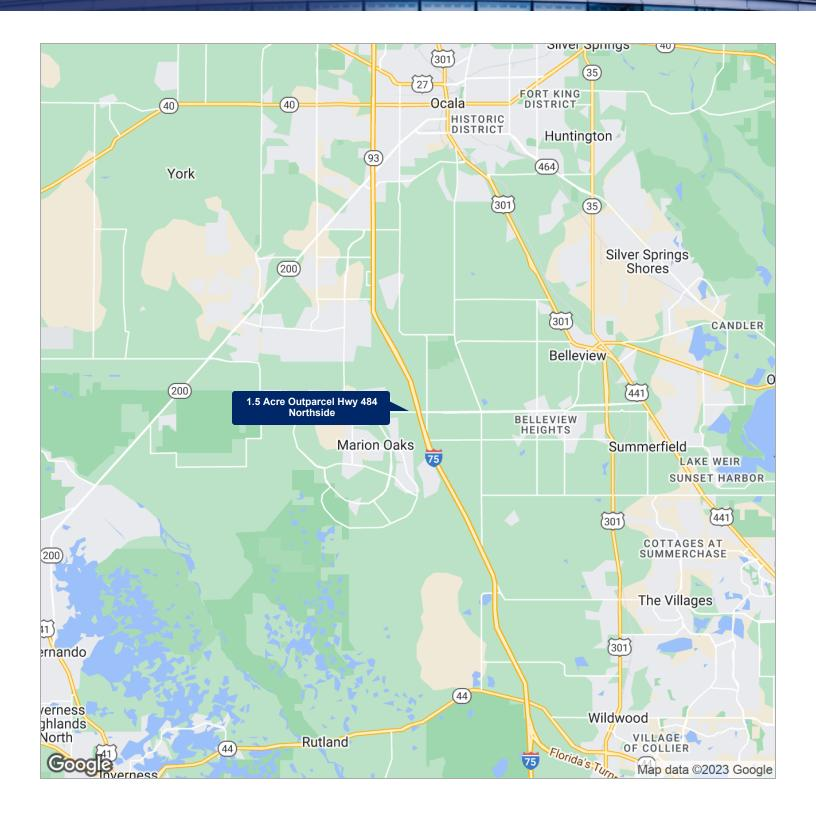
MBA, University of Florida BS, University of Florida

Property Summary

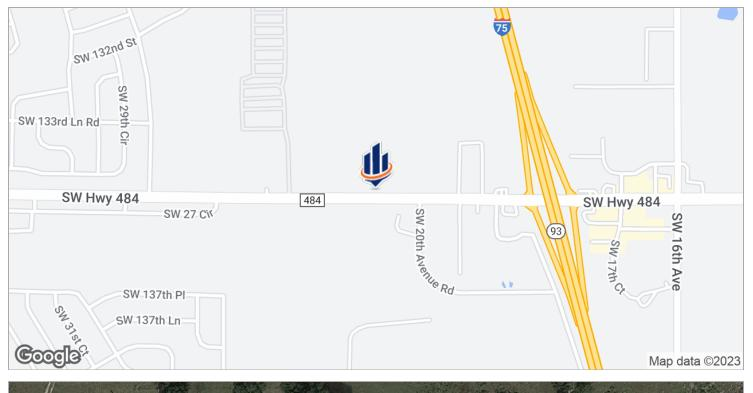


OFFERING SUMMARY		PROPERTY OVERVIEW
Sale Price:	\$549,000	1.5 acre out parcel of commercial land located on busy Hwy 484 near I-75. Excellent location for retail. Property dimensions are 209' \times 200.'
Lot Size:	1.5 Acres	PROPERTY HIGHLIGHTS
		200' Frontage
		• 34,000+ ADT
Zoning:	PUD	Water and Sewer Available
Market:	North Central Florida	
Submarket:	Ocala	
Price / SF:	\$8.40	

Regional Map



Location Maps




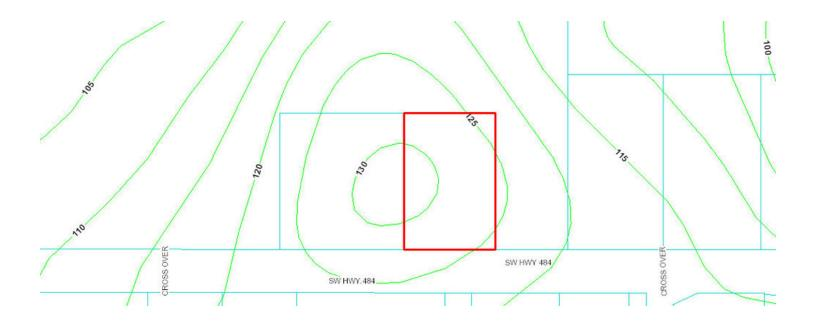


1.5 ACRE OUTPARCEL HWY 484 NORTHSIDE | SW HWY 484, OCALA, FL 34473

SVN | Florida Commercial Real Estate Advisors | Page 5

The information presented here is deemed to be accurate, but it has not been independently verified. We make no guarantee, warranty or representation. It is your responsibility to independently confirm accuracy and completeness. All SVN® offices are independently owned and operated.





1.5 ACRE OUTPARCEL HWY 484 NORTHSIDE | SW HWY 484, OCALA, FL 34473

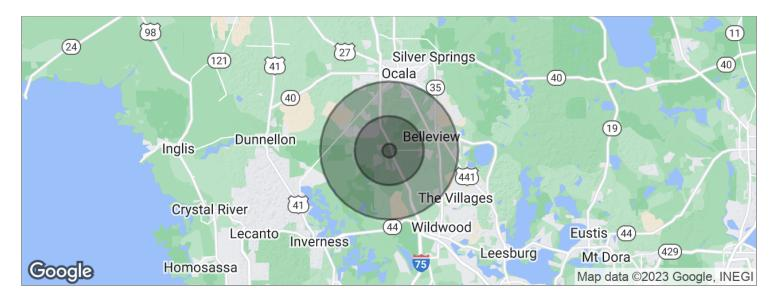
The information presented here is deemed to be accurate, but it has not been independently verified. We make no quarantee, warranty or representation. It is your responsibility to independently confirm accuracy and completeness. All SVN® offices are independently owned and operated.

Demographics Report

	1 MILE	5 MILES	10 MILES
Total population	1,044	29,304	120,114
Median age	44.3	47.8	48.6
Median age (male)	41.7	46.3	47.8
Median age (female)	46.8	49.4	49.5
	1 MILE	5 MILES	10 MILES
Total households	1 MILE 403	5 MILES 11,893	10 MILES 50,834
Total households Total persons per HH			
	403	11,893	50,834

* Demographic data derived from 2020 ACS - US Census

Demographics Map



POPULATION	1 MILE	5 MILES	10 MILES
Total population	1,044	29,304	120,114
Median age	44.3	47.8	48.6
Median age (Male)	41.7	46.3	47.8
Median age (Female)	46.8	49.4	49.5
HOUSEHOLDS & INCOME	1 MILE	5 MILES	10 MILES
HOUSEHOLDS & INCOME Total households	1 MILE 403	5 MILES 11,893	10 MILES 50,834
Total households	403	11,893	50,834

* Demographic data derived from 2020 ACS - US Census



2452 NE 3rd Street, Suite B Ocala, FL 34470 352.274.3800