45 DONNER RD A, ATLANTIC BEACH, FL 32233



OFFERING SUMMARY

| Building Size: | 2,400 SF |
|----------------|------------|
| Available SF: | |
| Lot Size: | 0.23 Acres |
| Price / SF: | \$291.25 |
| Year Built: | 1983 |
| Renovated: | 2017 |
| Zoning: | ACG |
| Submarket: | Beach Area |

PROPERTY OVERVIEW

Coveted Warehouse Space OR Development Site for Multifamily

This warehouse space is located next to a residential area in Atlantic Beach.

Option 1 - Purchase for use as coveted warehouse space for either light industrial or distribution. There is an additional building on the property current used as a living space that would convert easily to office space for up to 8 people. There is limited covered parking available as well.

Option 2 - Purchase as a development site for a multifamily project. Due to the location, this property would be ideal for a multifamily structure to produce a significant cash flow for investors.


PROPERTY HIGHLIGHTS



904.502.6450



45 DONNER RD A, ATLANTIC BEACH, FL 32233



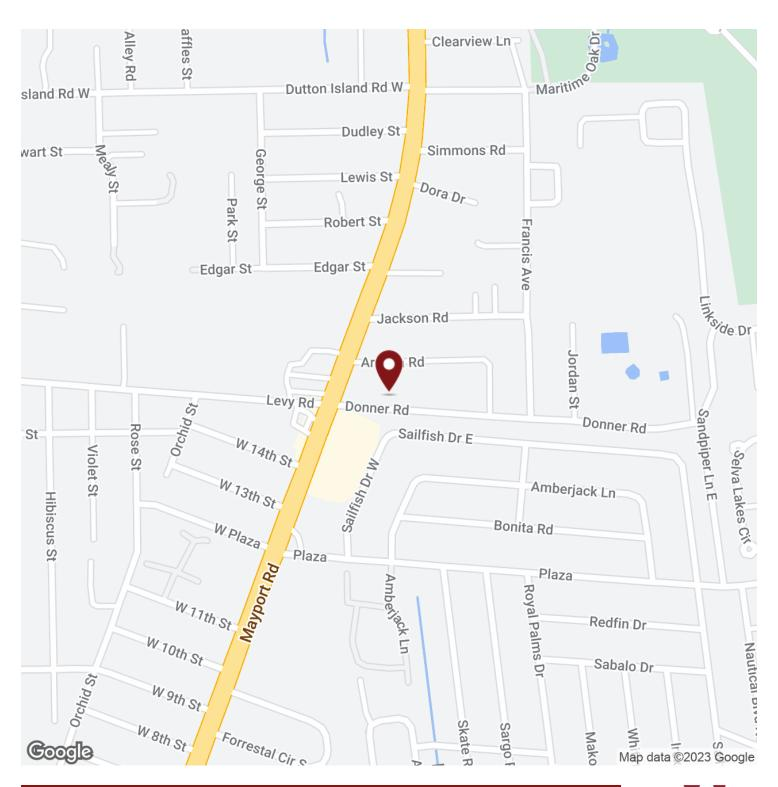


ERIC RAMIREZ

904.502.6450



45 DONNER RD A, ATLANTIC BEACH, FL 32233

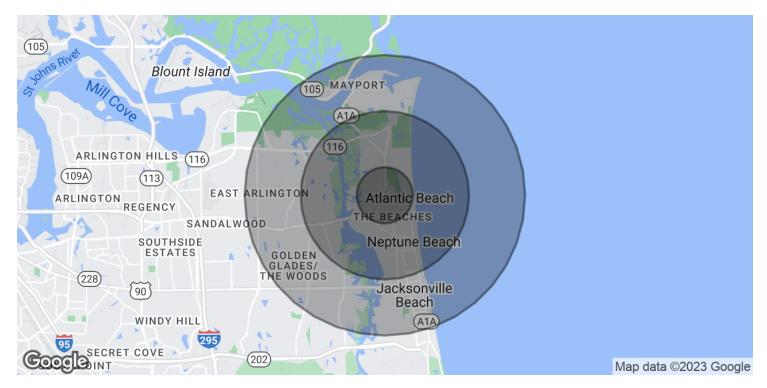


ERIC RAMIREZ

904.502.6450



45 DONNER RD A, ATLANTIC BEACH, FL 32233



| POPULATION | 1 MILE | 3 MILES | 5 MILES |
|---------------------|-----------|-----------|-----------|
| Total Population | 7,019 | 44,506 | 102,193 |
| Median age | 37.6 | 37.7 | 36.3 |
| Median age (Male) | 36.8 | 37.3 | 35.1 |
| Median age (Female) | 38.3 | 38.2 | 37.6 |
| HOUSEHOLDS & INCOME | 1 MILE | 3 MILES | 5 MILES |
| Total households | 2,756 | 18,079 | 39,102 |
| # of persons per HH | 2.5 | 2.5 | 2.6 |
| Average HH income | \$67,164 | \$73,286 | \$75,828 |
| Average house value | \$190,929 | \$321,070 | \$315,382 |
| | | | |

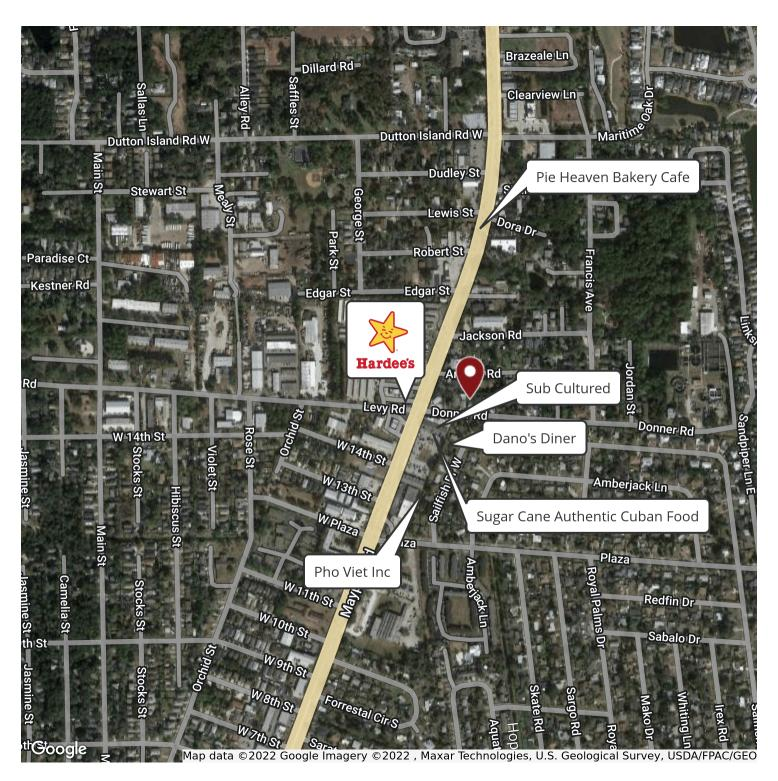
^{*} Demographic data derived from 2020 ACS - US Census



904.502.6450



45 DONNER RD A, ATLANTIC BEACH, FL 32233



ERIC RAMIREZ

904.502.6450

