# Property Summary





#### OFFERING SUMMARY

Sale Price: \$700,000

Lot Size: 0.47 Acres

Year Built: 1900

13.700 SF **Building Size:** 

Zoning: B-4


\$10,220,00 Taxes:

#### PROPERTY OVERVIEW

2 Office Buildings with parking (39 spots - 10 of which are currently lease to another business) located on Main Street in Downtown Hattiesburg, MS. This property is surrounded by federal and local government office buildings as well as a mix of residential, retail & professional office. Hattiesburg, commonly referred to as the "Hub City", is home to The University of Southern Mississippi as well as William Carey University. Hattiesburg is also home to one of the largest medical communities in Mississippi.

#### PROPERTY HIGHLIGHTS

- · Opportunity Zone
- Potential Historic Tax Credit Opportunity
- 11,300 SF of office space split between 3 floors
- · 2,400 SF building on Batson Street
- 5 Rest Rooms
- Elevator
- Wired for High Speed Internet
- 39 Parking Spaces (10 Currently Leased to another business)












































#### "Mule Barn" Interior







# Aerial Map



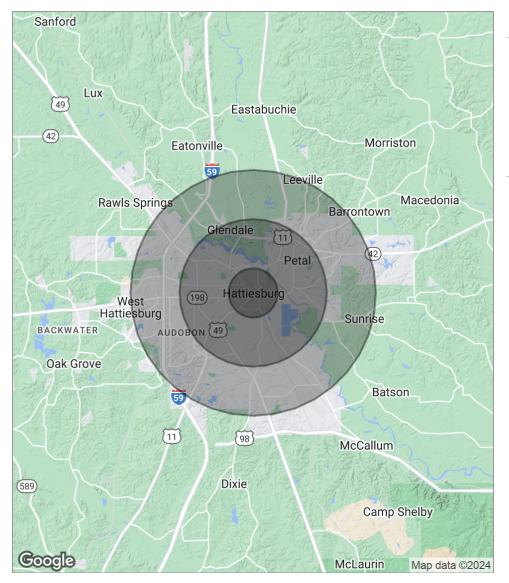


# Demographics Report

	1 MILE	3 MILES	5 MILES
Total population	5,572	31,921	59,496
Median age	31.5	29.8	30.8
Median age (male)	29.7	28.1	29.9
Median age (female)	32.9	31.1	31.6
Total households	2,143	12,223	23,156
Total persons per HH	2.6	2.6	2.6
Average HH income	\$35,141	\$37,555	\$44,615
Average house value	\$106,722	\$114,395	\$149,979

<sup>\*</sup> Demographic data derived from 2020 ACS - US Census

## Demographics Map



POPULATION	1 MILE	3 MILES	5 MILES
Total population	5,572	31,921	59,496
Median age	31.5	29.8	30.8
Median age (Male)	29.7	28.1	29.9
Median age (Female)	32.9	31.1	31.6
HOUSEHOLDS & INCOME	1 MILE	3 MILES	5 MILES
HOUSEHOLDS & INCOME  Total households	<b>1 MILE</b> 2,143	<b>3 MILES</b> 12,223	<b>5 MILES</b> 23,156
Total households	2,143	12,223	23,156

<sup>\*</sup> Demographic data derived from 2020 ACS - US Census