1850 NORTH MEMORIAL DRIVE

1850 North Memorial Drive, Lancaster, OH 43130





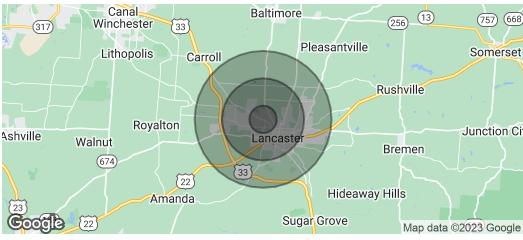




1850 NORTH MEMORIAL DRIVE

1850 North Memorial Drive, Lancaster, OH 43130





OFFERING SUMMARY

Available SF:

Lease Rate: \$32.00

Lot Size: 0.73 Acres

Building Size: 6,900

*TTA - True Trade Area

PROPERTY HIGHLIGHTS

- Pylon signage, ample parking & outdoor space for a patio available
- Anchored by Big Sandy Superstore
- Daytime population of over 25,000 within 3 miles
- Estimated #of visits (1 year) 66.4K

DEMOGRAPHICS

	1 MILE	3 MILES	*TTA
Total Households	3,539	17,009	71,905
Total Population	7,658	40,143	119,846
Median HH Income	\$49,397	\$53,156	\$50,339

NEARBY RETAILERS

























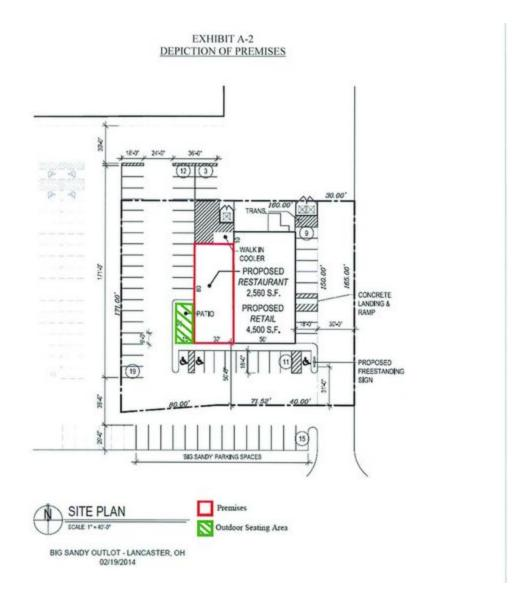
MICHAEL NOLAN

614.674.6942 mnolan@gilbertgrouprealestate.com SITE PLAN

RETAIL PROPERTY / FOR LEASE

1850 NORTH MEMORIAL DRIVE

1850 North Memorial Drive, Lancaster, OH 43130



MICHAEL NOLAN

614.674.6942 mnolan@gilbertgrouprealestate.com





RETAILER MAP

RETAIL PROPERTY / FOR LEASE

1850 NORTH MEMORIAL DRIVE

1850 North Memorial Drive, Lancaster, OH 43130



MICHAEL NOLAN

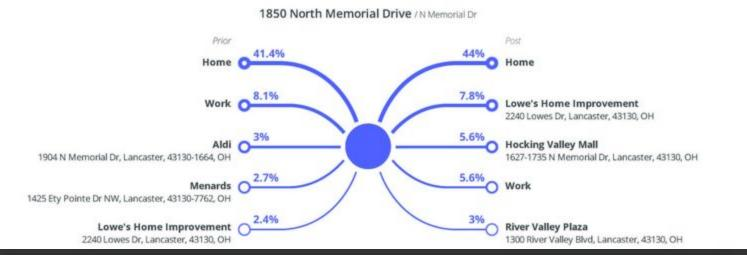
614.674.6942 mnolan@gilbertgrouprealestate.com



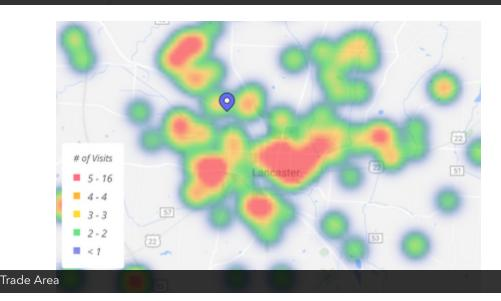


1850 NORTH MEMORIAL DRIVE

1850 North Memorial Drive, Lancaster, OH 43130



Top Prior / Post Locations



of Visits

1.5K - 13.4K

651 - 1.5K

364 - 650

189 - 363

< 188

Customer Routes

MICHAEL NOLAN 614.674.6942 mnolan@gilbertgrouprealestate.com



