1332 W BELMONT

1332 W Belmont, Fresno, CA 93728





OFFERING SUMMARY

SALE PRICE:	\$220,000
AVAILABLE SF:	
LOT SIZE:	23,318 SF
	\$9.43 per sq foot
BUILDING SIZE:	2,400 SF
ZONING:	NMX
PRICE / SF:	

PROPERTY OVERVIEW

Zoning NMX, Neighborhood Mixed-Use. Two Lots / Two APNs Currently being used as a church.

Plenty of space to build.

Could be used as a storage, retail, automotive, general retail.

Large Lot, 23,318 sq feet lot, @ \$9.43 per sq ft

Plenty of room for Parking

Close to a Valero Gas Station, Triangle Fast Food, The Fresno Zoo, Surrounded by many businesses.

PROPERTY HIGHLIGHTS

- property located on a main street Belmont Ave, Fresno
- property located 1 block from Freeway 99, on ramp and off ramp.
- Property Is Located In A Fresno Opportunity Zone.

VISALIA, CA 559.733.4100

MICHELLE GREENE

Realtor Associate 0: 559.303.1642 michellegreene@kwcommercial.com CA #01957062/01841795



1332 W BELMONT

1332 W Belmont, Fresno, CA 93728





VISALIA, CA 559.733.4100



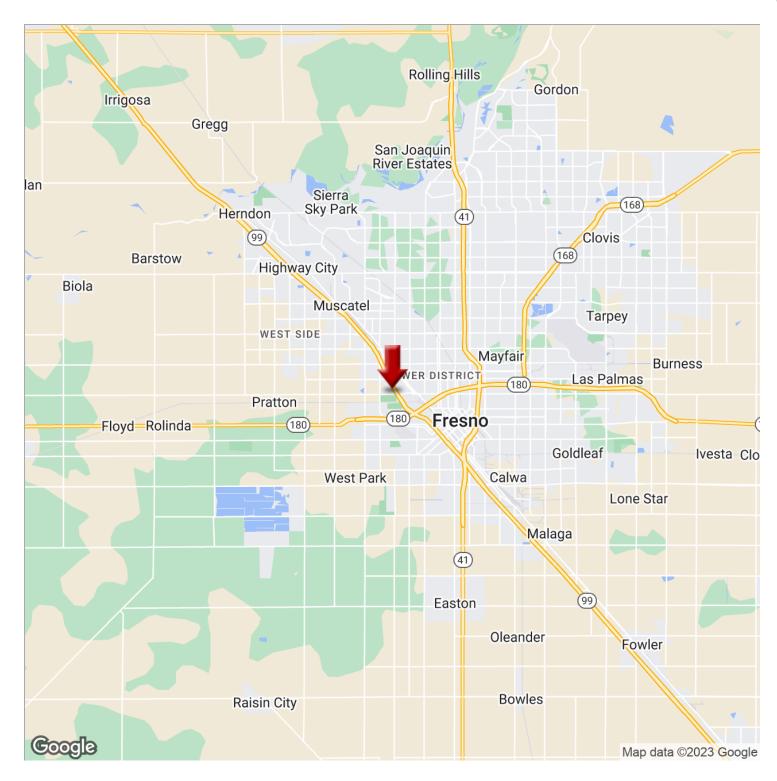
Realtor Associate
0: 559.303.1642
michellegreene@kwcommercial.com
CA #01957062/01841795



1332 W BELMONT

1332 W Belmont, Fresno, CA 93728





VISALIA, CA 559.733.4100

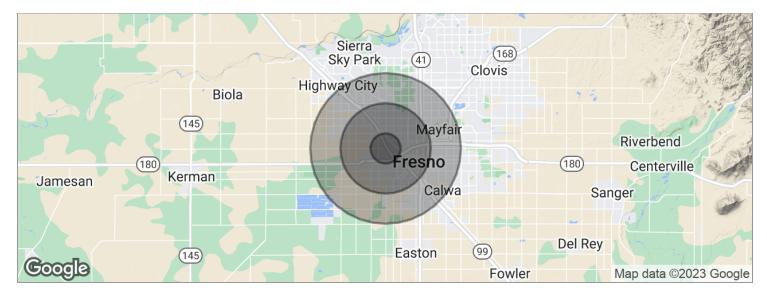
MICHELLE GREENE



1332 W BELMONT

1332 W Belmont, Fresno, CA 93728





POPULATION	1 MILE	3 MILES	5 MILES
Total population	9,817	111,595	273,926
Median age	30.3	29.9	29.7
Median age (male)	30.8	29.0	28.7
Median age (Female)	30.2	31.1	31.0
HOUSEHOLDS & INCOME	1 MILE	3 MILES	5 MILES
Total households	3,084	36,246	86,650
# of persons per HH	0.0	0.1	2.0
# of persons per firm	3.2	3.1	3.2
Average HH income	\$39,616	\$41,858	\$47,089

^{*} Demographic data derived from 2020 ACS - US Census

VISALIA, CA 559.733.4100



MICHELLE GREENE

1332 W BELMONT

1332 W Belmont, Fresno, CA 93728





VISALIA, CA 559.733.4100

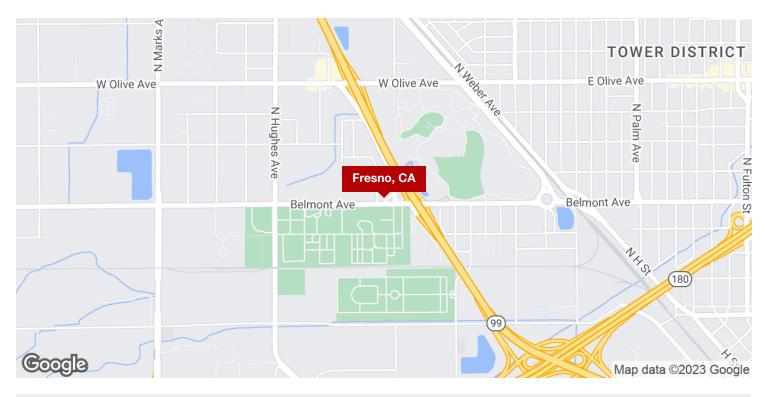
MICHELLE GREENE



1332 W BELMONT

1332 W Belmont, Fresno, CA 93728





LOCATION DETAILS

County

Cross Streets

Nearest Highway

Nearest Airport

Fresno

Belmont and Freeway 99

Freeway 99

Fresno Airport

VISALIA, CA 559.733.4100




MICHELLE GREENE

1332 W BELMONT

1332 W Belmont, Fresno, CA 93728











VISALIA, CA 559.733.4100



MICHELLE GREENE

Realtor Associate
0: 559.303.1642
michellegreene@kwcommercial.com
CA #01957062/01841795

1332 W BELMONT

1332 W Belmont, Fresno, CA 93728






© 2019 Courthouse Retrieval System. All Rights Reserved. Information Deemed Reliable But Not Guaranteed.

W Belmont Ave

© 2019 HERE,© 2019 Micross rm. All Rights Reserved. Information Deemed Reliable But No







VISALIA, CA 559.733.4100



MICHELLE GREENE

Realtor Associate 0: 559.303.1642 michellegreene@kwcommercial.com CA #01957062/01841795



Fresno is a city in and the <u>county seat</u> of <u>Fresno County</u>, <u>California</u>, <u>United States</u>.

It covers about 112 square miles in the center of the <u>San Joaquin Valley</u>, the southern portion of <u>California's Central Valley</u>.

The city has since become an economic hub of Fresno County and the San Joaquin Valley, with much of the surrounding areas in the <u>Metropolitan</u> <u>Fresno</u> region predominantly tied to large-scale agricultural production.

The population of Fresno census-estimated 2018 population of 530,093,

Fresno is the <u>fifth-most populous city in California</u>, the most populous inland city in California, and the 34th-most populous city in the nation.

Fresno is near the geographical center of California. It lies approximately 220 miles north of <u>Los Angeles</u>, 170 miles south of the state capital, <u>Sacramento</u>, and 185 miles) southeast of <u>San Francisco</u>.

Economy

Fresno serves as the economic hub of Fresno County and California's <u>San</u> <u>Joaquin Valley</u>. The unincorporated area and rural cities surrounding Fresno remain predominantly tied to large-scale agricultural production.

Transportation

Highways

Fresno is served by <u>State Route 99</u>, the main north/south freeway that connects the major population centers of the California Central Valley. <u>State Route 168</u>, the Sierra Freeway, heads east to the city of <u>Clovis</u> and <u>Huntington Lake</u>. <u>State Route 41</u> comes into Fresno from <u>Atascadero</u> in the south, and then heads north to <u>Yosemite National Park</u>. <u>State Route 180</u> comes from the west via <u>Mendota</u>, and then east through the city of Reedley to Kings Canyon National Park.

Airports

<u>Fresno Yosemite International Airport</u> (FAT), provides regularly scheduled commercial airline service. The airport serves an estimated 1.3 million passengers annually.

VISALIA, CA 559.733.4100



MICHELLE GREENE

Confidentiality & Disclaimer

KW COMMERCIAL

All materials and information received or derived from Visalia, CA its directors, officers, agents, advisors, affiliates and/or any third party sources are provided without representation or warranty as to completeness, veracity, or accuracy, condition of the property, compliance or lack of compliance with applicable governmental requirements, developability or suitability, financial performance of the property, projected financial performance of the property for any party's intended use or any and all other matters.

Neither Visalia, CA its directors, officers, agents, advisors, or affiliates makes any representation or warranty, express or implied, as to accuracy or completeness of the materials or information provided, derived, or received. Materials and information from any source, whether written or verbal, that may be furnished for review are not a substitute for a party's active conduct of its own due diligence to determine these and other matters of significance to such party. Visalia, CA will not investigate or verify any such matters or conduct due diligence for a party unless otherwise agreed in writing.

EACH PARTY SHALL CONDUCT ITS OWN INDEPENDENT INVESTIGATION AND DUE DILIGENCE.

Any party contemplating or under contract or in escrow for a transaction is urged to verify all information and to conduct their own inspections and investigations including through appropriate third party independent professionals selected by such party. All financial data should be verified by the party including by obtaining and reading applicable documents and reports and consulting appropriate independent professionals. Visalia, CA makes no warranties and/or representations regarding the veracity, completeness, or relevance of any financial data or assumptions. Visalia, CA does not serve as a financial advisor to any party regarding any proposed transaction.

All data and assumptions regarding financial performance, including that used for financial modeling purposes, may differ from actual data or performance. Any estimates of market rents and/or projected rents that may be provided to a party do not necessarily mean that rents can be established at or increased to that level. Parties must evaluate any applicable contractual and governmental limitations as well as market conditions, vacancy factors and other issues in order to determine rents from or for the property. Legal questions should be discussed by the party with an attorney. Tax questions should be discussed by the party with a certified public accountant or tax attorney. Title questions should be discussed by the party with a title officer or attorney. Questions regarding the condition of the property and whether the property complies with applicable governmental requirements should be discussed by the party with appropriate engineers, architects, contractors, other consultants and governmental agencies. All properties and services are marketed by Visalia, CA in compliance with all applicable fair housing and equal opportunity laws.

PRESENTED BY:

VISALIA, CA

559.733.4100

MICHELLE GREENE

Realtor Associate 0: 559.303.1642 michellegreene@kwcommercial.com CA #01957062/01841795