ART DISTRICT / WAREHOUSE / EVENT VENUE FOR SALE & LEASE

RIVERSIDE WAREHOUSE DISTRICT - SPACE 42

2670 Phyllis St, Jacksonville, FL 32204





SALE PRICE:	\$1,500,000	
NUMBER OF UNITS:	1	
AVAILABLE SF:		
LEASE RATE:	N/A	
LOT SIZE:	0.9 Acres	
BUILDING SIZE:	15,561 SF	
RENOVATED:	2018	
ZONING:	IL	
MARKET:	Riverside	
SUBMARKET:	Riverside Warehouse District	
PRICE / SF:	\$96.39	

PROPERTY HIGHLIGHTS

KELLER WILLIAMS FIRST COAST REALTY

151 College Dr, #14 Orange Park, FL 32065

COMMERCIAL

SANDRA KAHLE, CCIM

Managing Director 0: 904.541.0700 C: 904.838.6446 skahle@kahlecg.com

CYNTHIA MCLAIN, CCIM

Broker Associate 0: 904.541.0700 C: 904.545.4195 cmclain@kahlecg.com

We obtained the information above from sources we believe to be reliable. However, we have not verified its accuracy and make no guarantee, warranty or representation about it. It is submitted subject to the possibility of errors, omissions, change of price, rental or other conditions, prior sale, lease or financing, or withdrawal without notice. We include projections, ophions, assumptions or estimates for example only, and they may not the present current or future performance of the property. You and your tax and legal advisors should conduct your conduct view or investigation of the property and transaction.

RIVERSIDE WAREHOUSE DISTRICT - SPACE 42

2670 Phyllis Street, Jacksonville, FL 32204









KELLER WILLIAMS FIRST COAST REALTY 151 College Dr, #14 Orange Park, FL 32065

COMMERCIAL

LTY SANDRA KAHLE, CCIM Managing Director

Managing Director 0: 904.541.0700 C: 904.838.6446 skahle@kahlecg.com CYNTHIA MCLAIN, CCIM Broker Associate 0: 904.541.0700 C: 904.545.4195 cmclain@kahlecg.com

We obtained the information above from sources we believe to be reliable. However, we have not verified its accuracy and make no guarantee, warranty or representation about it. It is submitted subject to the possibility of errors, omissions, change of price, rental or other conditions, prior sale, lease or financing, or withrawal without notice. We include projections, opinions, assumptions or estimates for example only, and they may not represent current or future performance of the property. You and your tax and legal advers should conduct your conduct system investigation of the property and transaction.

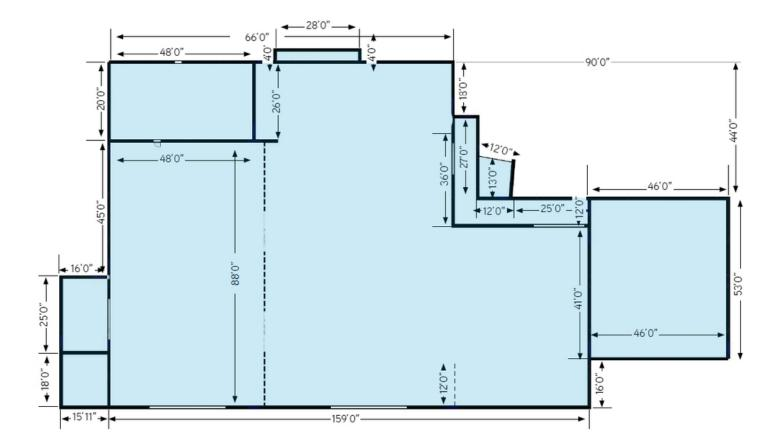
Each Office Independently Owned and Operated kahlecommercialgroup.com

ART DISTRICT / WAREHOUSE / EVENT VENUE FOR SALE & LEASE

RIVERSIDE WAREHOUSE DISTRICT - SPACE 42

2670 Phyllis Street, Jacksonville, FL 32204





KELLER WILLIAMS FIRST COAST REALTY

151 College Dr, #14 Orange Park, FL 32065



Y SANDRA KAHLE, CCIM

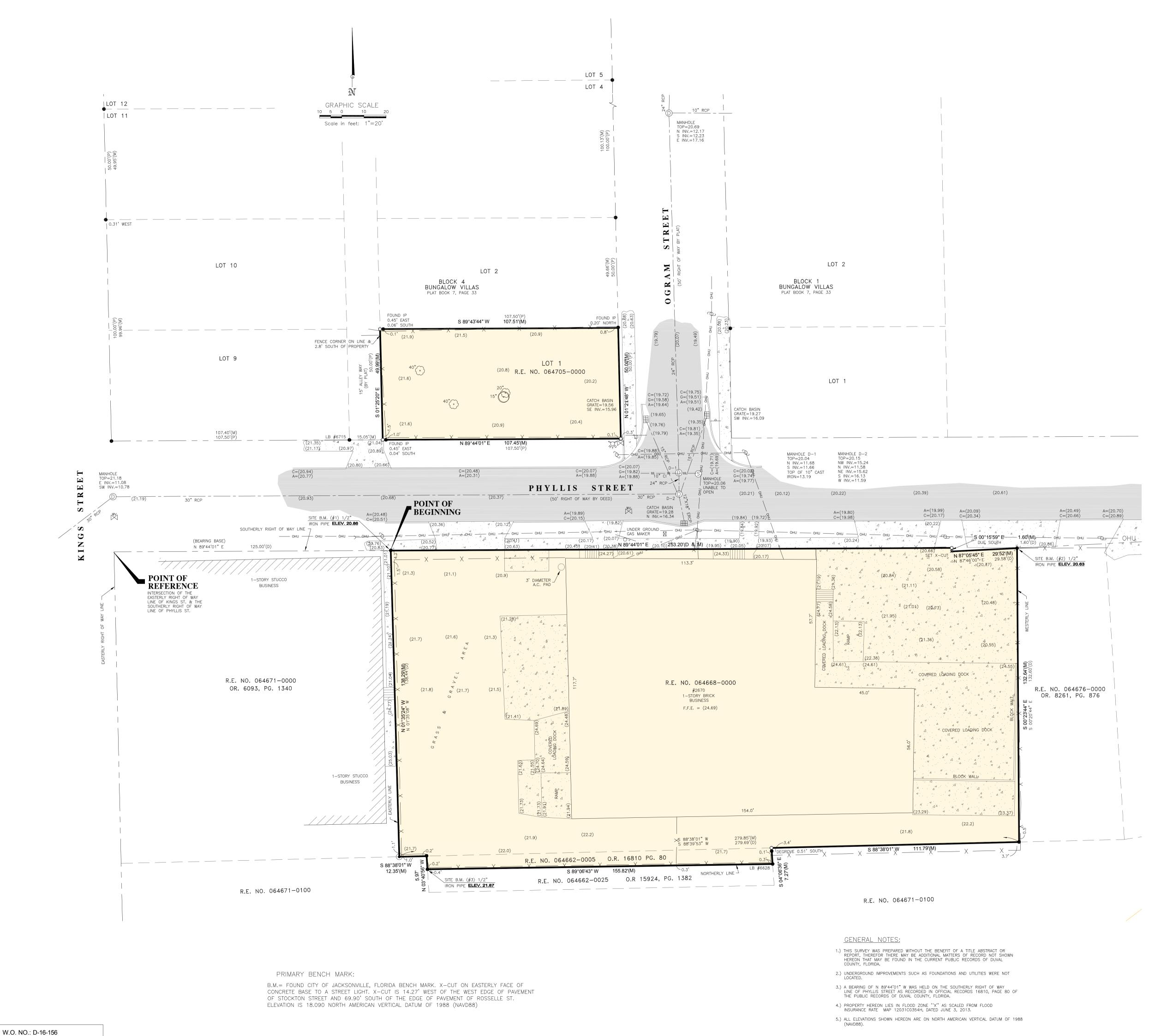
Managing Director 0: 904.541.0700 C: 904.838.6446 skahle@kahlecg.com

CYNTHIA MCLAIN, CCIM

Broker Associate 0: 904.541.0700 C: 904.545.4195 cmclain@kahlecg.com

We obtained the information above from sources we believe to be reliable. However, we have not verified its accuracy and make no guarantee, warranty or representation about it. It is submitted subject to the possibility of errors, omissions, change of price, rental or other conditions, prior sale, lease or financing, or withdrawal without notice. We include projections, ophions, assumptions or estimates for example only, and they may not the present current or future performance of the property. You and your tax and legal advisors should conduct your conduct view or investigation of the property and transaction.

Each Office Independently Owned and Operated kahlecommercialgroup.com





LOT 1, BLOCK 4, BUNGALOW VILLAS, AS RECORDED IN PLAT BOOK 7, PAGE 33 OF THE CURRENT PUBLIC RECORDS OF DUVAL COUNTY, FLORIDA. TOGETHER WITH:

A PORTION OF LOT 1, SECTION 22, TOWNSHIP 2 SOUTH, RANGE 26 EAST, DUVAL COUNTY, FLORIDA, AND BEING MORE PARTICULARLY DESCRIBED AS FOLLOWS:

FOR A POINT OF REFERENCE, COMMENCE AT THE INTERSECTION OF THE EASTERLY RIGHT OF WAY LINE OF KINGS STREET (AS NOW ESTABLISHED) WITH THE SOUTHERLY RIGHT OF WAY LINE OF PHYLLIS STREET (A 50 FOOT RIGHT OF WAY AS NOW ESTABLISHED): THENCE NORTH 89°44'01" EAST, ALONG THE SOUTHERLY RIGHT OF WAY LINE OF PHYLLIS STREET, A DISTANCE OF 125.00 FEET TO THE POINT OF BEGINNING; THENCE CONTINUE NORTH 89°44'01" EAST, ALONG SAID SOUTHERLY RIGHT OF WAY LINE, A DISTANCE OF 253.20 FEET TO AN ANGLE POINT IN SAID SOUTHERLY RIGHT OF WAY LINE; THENCE SOUTH 00'15'59" EAST, ALONG SAID RIGHT OF WAY LINE, A DISTANCE OF 1.60 FEET; THENCE NORTH 87°05'45" EAST, CONTINUING ALONG SAID SOUTHERLY RIGHT OF WAY LINE, A DISTANCE OF 29.52 FEET TO THE NORTHWEST CORNER OF THOSE LANDS AS DESCRIBED IN OFFICIAL RECORDS VOLUME 8261, PAGE 876 OF THE CURRENT PUBLIC RECORDS OF SAID DUVAL COUNTY; THENCE SOUTH 00'23'44" EAST, ALONG THE WESTERLY LINE OF SAID LANDS, A DISTANCE OF 132.64 FEET TO THE SOUTHWEST CORNER THEREOF; THENCE SOUTH 88°38'01" WEST A DISTANCE OF 111.79 FEET: THENCE SOUTH 04°06'36" EAST, A DISTANCE OF 7.27 FEET TO THE NORTH LINE OF THOSE LANDS DESCRIBED IN OFFICIAL RECORDS 15924 PAGE 1382 OF THE CURRENT PUBLIC RECORDS OF SAID DUVAL COUNTY; THENCE SOUTH 89'06'43" WEST ALONG SAID NORTH LINE, A DISTANCE OF 155.82 FEET; THENCE NORTH 03°40'56" WEST, DEPARTING SAID NORTHERLY LINE, A DISTANCE OF 5.97 FEET; THENCE SOUTH 88'38'01" WEST, A DISTANCE OF 12.35 FEET, TO THE SOUTHEAST CORNER OF THOSE LANDS AS DESCRIBED IN OFFICIAL RECORDS VOLUME 6093, PAGE 1340 OF THE CURRENT PUBLIC RECORDS OF SAID DUVAL COUNTY; THENCE NORTH 01"35'24" WEST, ALONG THE EASTERLY LINE OF SAID LANDS A DISTANCE OF 138.29 FEET TO THE POINT OF BEGINNING.

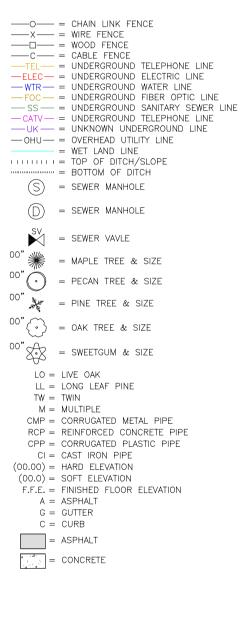
BOTH OF SAID PARCELS BEING THE SAME LANDS AS DESCRIBED IN DEED RECORDED IN OFFICIAL RECORDS VOLUME 16810, PAGE 80 OF THE CURRENT PUBLIC RECORDS OF DUVAL COUNTY, FLORIDA.

PARCEL ID NOS.: 064668-0000, 064705-0000 & 064662-0005; A/K/A 2670 PHYLLIS STREET, JACKSONVILLE, FL 32204



LEGEND:

- FOUND 1/2" IRON PIPE NO ID UNLESS OTHERWISE NOTED O = SET 1/2" IRON PIPE LB 7944
- = FOUND 4"x4" CONCRETE MONUMENT NO ID UNLESS OTHERWISE NOTED
- \Box = SET 4"x4" CONCRETE MONUMENT LB 7944 \odot = Found PK nail no id
- UNLESS OTHERWISE NOTED ◙ = SET PK NAIL LB 7944
- $\Delta = DELTA$ R = RADIUS
- L = ARC LENGTH CB = CHORD BEARING
- CD = CHORD LENGTHPC = POINT OF CURVATURE
- PT = POINT OF TANGENT D.B. = DEED BOOK
- 0.R. = OFFICIAL RECORD BOOK PG. = PAGE
- ID = IDENTIFICATION LB = LICENSED BUSINESS
- (M) = FIELD MEASURED(C) = CALCULATED
- (P) = PLATNO. = NUMBER
- W.O. = WORK ORDER A.C. = AIR CONDITIONING UNIT
- C = POWER POLE WOOD -D- = POWER POLE CONCRETE
- international and a state of the state of th
- \subseteq guy anchor - INFORMATION SIGN
- 🛛 = WATER METER
- 💢 = FIRE HYDRANT
- WV = WATER VALVE
- = MAIL BOX
- 🥥 = 5" POST
- 🖌 = 5" SQUARE POST E = WIRE PULL BOX

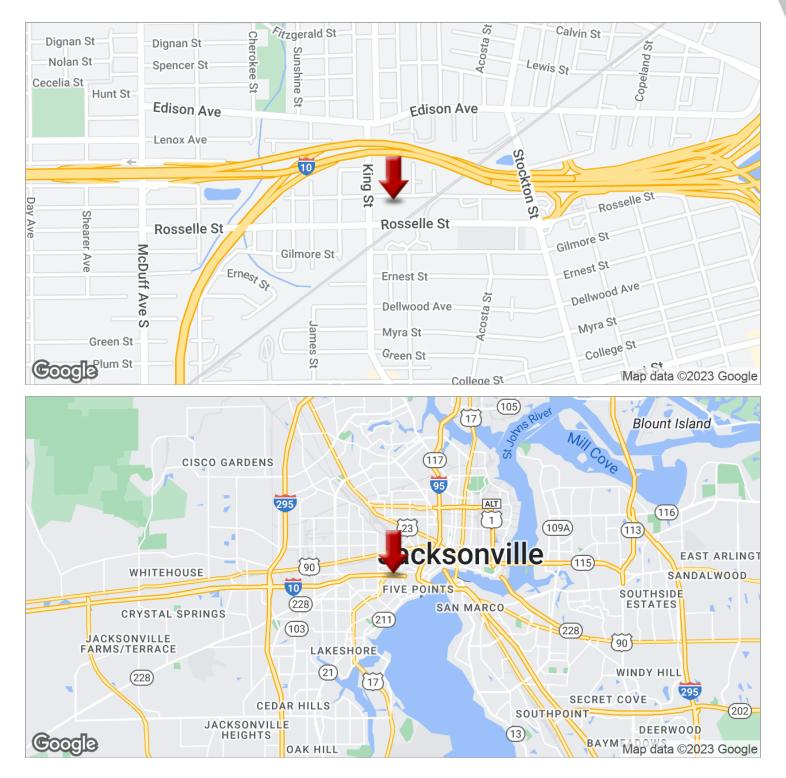


DONALD M. JOHNSON, JR. FLORIDA REGISTERED LAND SURVEYOR NO. 5613 NOT VALID WITHOUT THE SIGNATURE AND THE ORIGINAL RAISED SEAL OF A FLORIDA LICENSED SURVEYOR AND MAPPER

JOHNS SURVEYING & MAPPIN	10250 JAC LICE	N SURVEYING & MAPPING, INC. NORMANDY BLVD. SUITE 604 CKSONVILLE FLORIDA 32221 ENSED BUSINESS No. 7944 PHONE (904) 619-6630 FAX (904) 619-6786
W.O. NO.: 2016156	SURVEY DATE: 12-14-16	DRAFTED BY: GUITTAR
CHECKED BY: DMJ	CAD FILE: 16156.DWG	FB 23 PG 136-139, 142-144

RIVERSIDE WAREHOUSE DISTRICT - SPACE 42

2670 Phyllis St, Jacksonville, FL 32204



KELLER WILLIAMS FIRST COAST REALTY 151 College Dr, #14

Orange Park, FL 32065

COMMERCIAL

SANDRA KAHLE, CCIM Managing Director 0: 904.541.0700

C: 904.838.6446 skahle@kahlecg.com

CYNTHIA MCLAIN, CCIM Broker Associate

0: 904.541.0700 C: 904.545.4195 cmclain@kahlecg.com

We obtained the information above from sources we believe to be reliable. However, we have not verified its accuracy and make no guarantee, warranty or representation about it. It is submitted subject to the possibility of errors, onissions, change of price, rental or other conditions, prior sale, lease or financing, or withdrawal without notice. We include projections, opinions, assumptions or estimates for example only, and they may not represent current or future performance of the property. You and your tax and legal advisors should conduct your own investigation of the property and transaction.

Each Office Independently Owned and Operated kahlecommercialgroup.com

