

# Assumable Loan / Int Rate 5.1%


MARIETTA, GA



KW COMMERCIAL 200 Glenridge Point Pkwy NE, Suite 100 Atlanta, GA 30342 PRESENTED BY:



### **Executive Summary**



**OFFERING SUMMARY** 

SALE PRICE:	\$4,000,000
NUMBER OF UNITS:	8
AVAILABLE SF:	2,645 - 8,871 SF
BUILDING SIZE:	25,800 SF
RENOVATED:	2018
PRICE / SF:	\$155.04

#### **CLICK HERE TO VIEW VIDEO**

#### **PROPERTY OVERVIEW**

Great 1031 exchange opportunity with assumable debt. Owner/Occupy or Invest in the heart of East Cobb. Up to 8871 SF coming available. Located directly across from the new Northside Hospital Medical Campus and close proximity to Wellstar Health East Cobb Center. Minutes to Sandy Springs and Perimeter.

#### **PROPERTY HIGHLIGHTS**

- Private setting with ample parking.
- · Secured building.
- Easy access to Sandy Springs, Roswell, and Perimeter.
- Passenger elevator and terrace level walk-up with private entrances.
- Assumable non-recourse debt.
- New roof.
- https://youtu.be/hUxu0SIG\_8E



### **Property Details**

#### **SALE PRICE**

#### **LOCATION INFORMATION**

Street Address City, State, Zip County/Township Cross Streets

### \$4,000,000

4901 Olde Towne Parkway Marietta, GA 30068 Cobb Johnson Ferry Road

#### **BUILDING INFORMATION**

Building Size	25,800 SF
Price / SF	\$155.04
Last Renovated	2018
Building Class	А
Occupancy %	95%
Tenancy	Multiple
Number Of Floors	3
Average Floor Size	8,871 SF
Load Factor	Yes
Construction Status	Existing
Condition	Excellent
Free Standing	Yes

#### **PROPERTY DETAILS**

Office
Office Building
Yes
Yes

#### **PARKING & TRANSPORTATION**

Street Parking	Yes
Parking Type	Surface

#### **UTILITIES & AMENITIES**

Handicap Access	Yes
Number Of Elevators	1
Centrix Equipped	Yes
Leed Certified	Yes
Laundry Description	NA
Exterior Description	4-Sides Brick




### **Additional Photos**



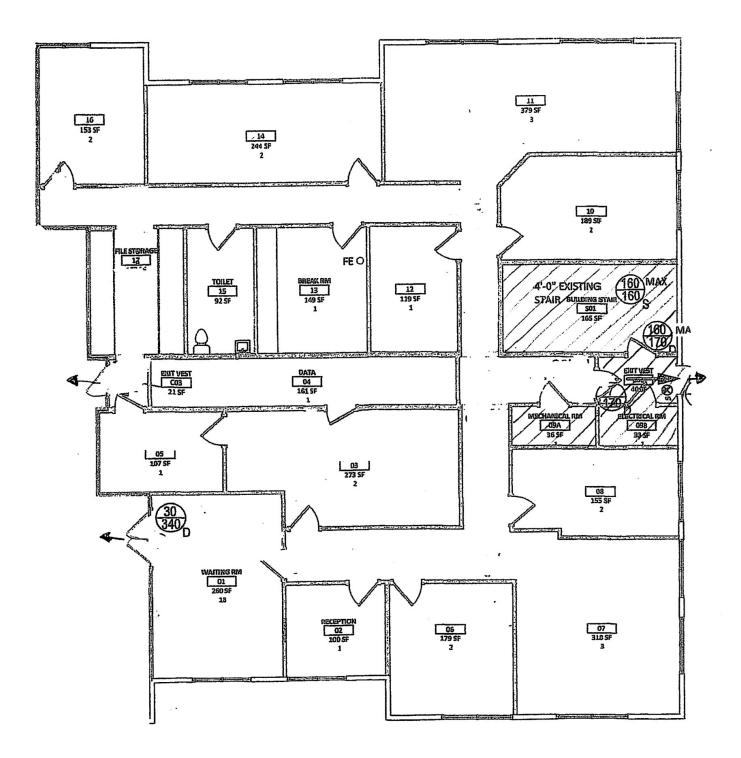


### **Additional Photos - Suite 200**





### Floor Plans - Main Available Apx 4702





### **Floor Plans - Third Floor Available**



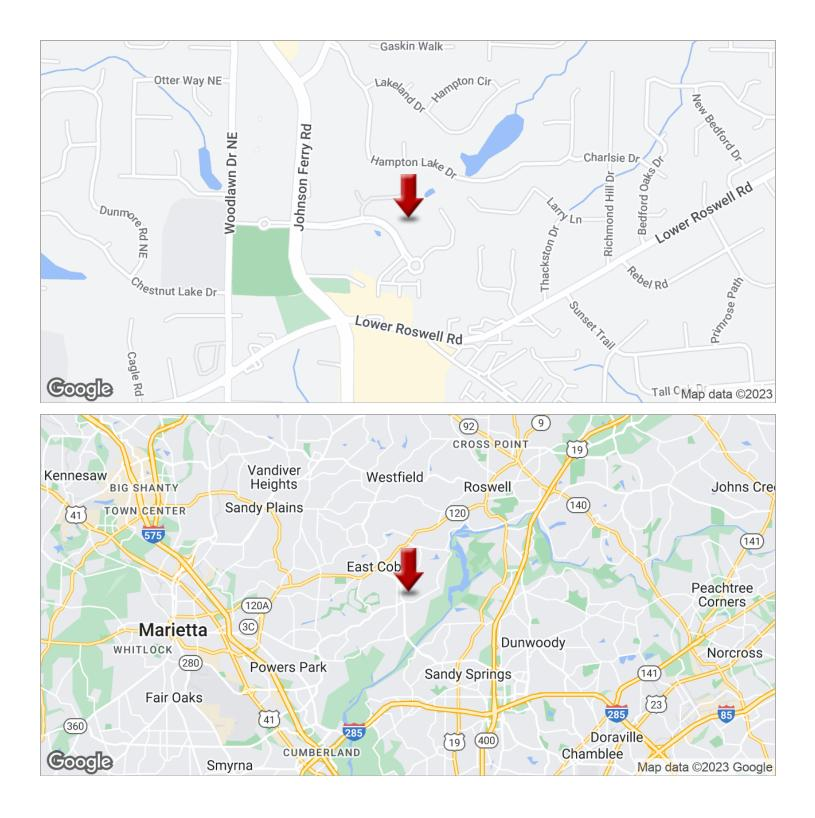


### **Regional Map**



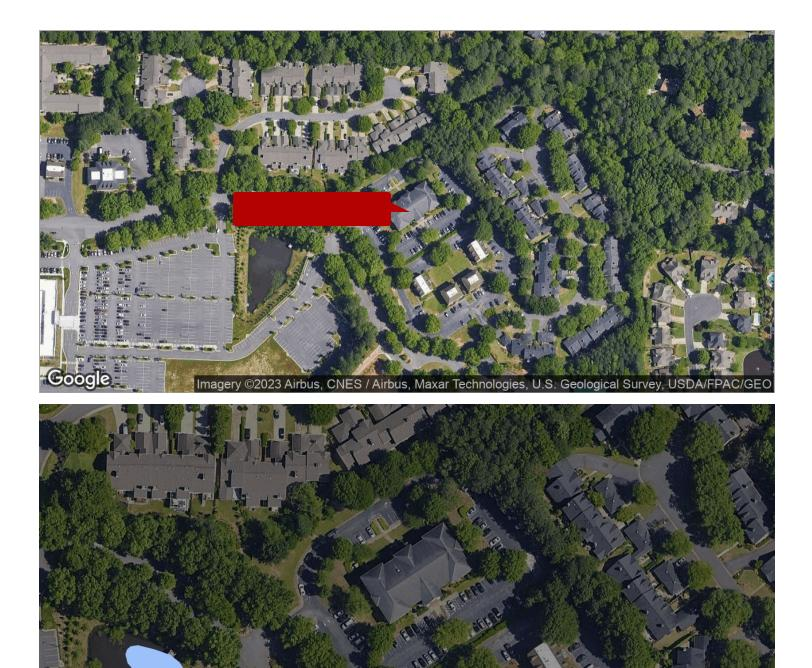


### **Location Maps**





## **Aerial Map**



2023 Airbus,

CNES

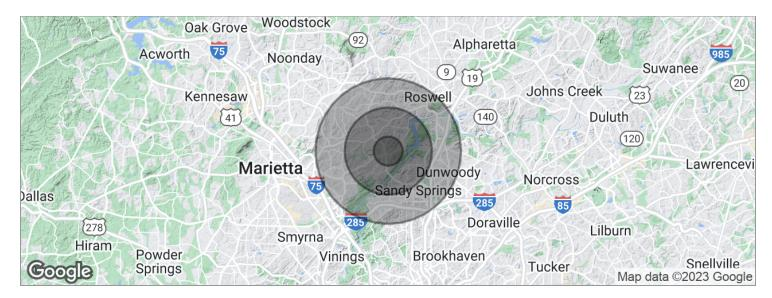


Google

Airbus, Maxar Technologies, U.S. Geological Survey, USDA/FPAC

/GEC

### **Demographics Map**



POPULATION	1 MILE	3 MILES	5 MILES
Total population	6,548	59,932	181,438
Median age	43.2	41.0	39.6
Median age (male)	42.8	40.5	39.0
Median age (Female)	44.0	41.8	40.1
HOUSEHOLDS & INCOME	1 MILE	3 MILES	5 MILES
Total households	2,356	22,661	72,761
# of persons per HH	2.8	2.6	2.5
Average HH income	\$147,371	\$134,778	\$118,931
Average house value	\$431,931	\$444,264	\$407,097

\* Demographic data derived from 2020 ACS - US Census



### **Retailer Map**

