EXECUTIVE SUMMARY

• 2401 N State Rd 7 Margate, FL 33063



OFFERING SUMMARY

PROPERTY OVERVIEW

Available SF: Sublease with 4 years remaining on term Retail space with covered outdoor area

Prominent monument signage

Easy access

Lease Rate: N/A

Average daily traffic count: 51,500

Lot Size: 1.2 Acres **LOCATION OVERVIEW**

Located on N State Road 7 | US Highway 441 Directly across from Towne Shoppes of Margate

Excellent access to I-95, Turnpike and Sawgrass Expressway

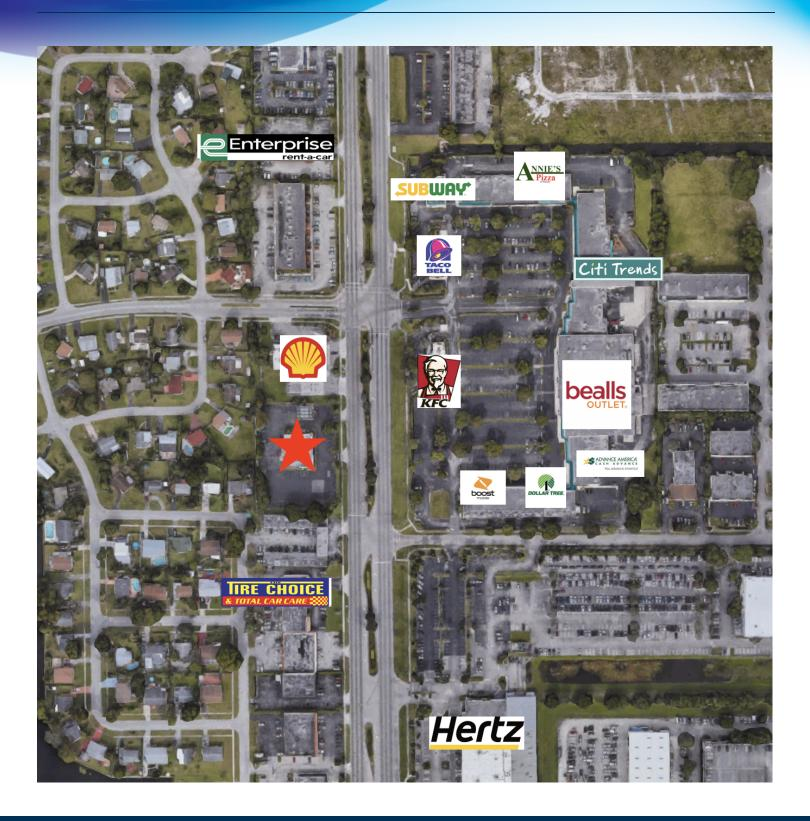
Year Built: 1993

6,325 SF **Building Size:**

Zoning: TOC-C

RETAIL MAP

• 2401 N State Rd 7 Margate, FL 33063




President | Broker 321.722.0707 X13 jeff@teamlbr.com Lightle Beckner Robison, Inc.

321.722.0707 • teamlbr.com 70 W. Hibiscus Blvd., Melbourne, FL 32901

AERIAL

• 2401 N State Rd 7 Margate, FL 33063

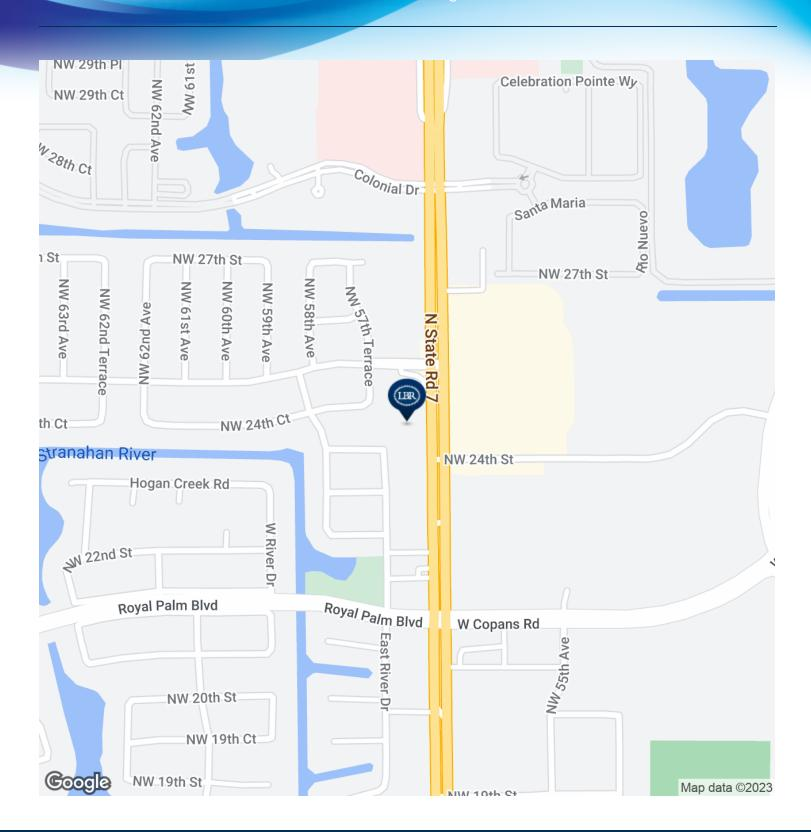


President | Broker 321.722.0707 X13 jeff@teamlbr.com Lightle Beckner Robison, Inc.

321.722.0707 • teamlbr.com 70 W. Hibiscus Blvd., Melbourne, FL 32901

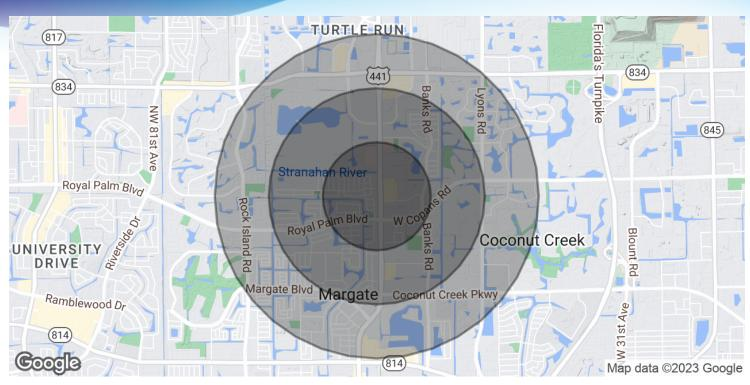
LOCATION MAPS

• 2401 N State Rd 7 Margate, FL 33063



DEMOGRAPHICS MAP & REPORT

• 2401 N State Rd 7 Margate, FL 33063



POPULATION	0.5 MILES	I MILE	1.5 MILES
Total Population	9,018	31,015	61,732
Average age	30.3	34.0	35.4
Average age (Male)	31.1	33.5	34.2
Average age (Female)	30.4	34.6	36.4
HOUSEHOLDS & INCOME	0.5 MILES	I MILE	1.5 MILES
Total households	3,147	11,150	22,255
# of persons per HH	2.9	2.8	2.8
Average HH income	\$41,358	\$41,336	\$41,619
Average house value	\$153,547	\$160,886	\$172,226

^{*} Demographic data derived from 2020 ACS - US Census