

















9570 IDA STREET

OMAHA, NE 68122

BUILDING INFORMATION

Main Building	10,040 SF (40x251)
Exterior Description	Block and Metal
Ceiling Height	19'
Restrooms	Yes
HVAC	No

PARKING & TRANSPORTATION

Parking Description	6' Chainlink Fenced Outdoor Storage
Parking Type	Surface
Rail	No

REAL ESTATE TAXES

9570 Ida: \$4,784

6920 S 94th Plaza: \$2,918 6930 N 94th Plaza: \$2,585

SITE INFORMATION

Cross-Streets	94th & Ida
County	Douglas
Zoning	Ind
Lot Size 9570	36,329 SF
Lot Size 6920	45,302 SF
Lot Size 6930	44,605 SF
Flood Plain	E 1/2 of 6930 N 94 Plaza is F.F.

UTILITIES & AMENITIES

Power Description	Electric: 400 Amps
Gas Description	Gas

PROPERTY HIGHLIGHTS

ADDITIONAL STRUCTURES

One shed Four lean-to's

OFFERING SUMMARY

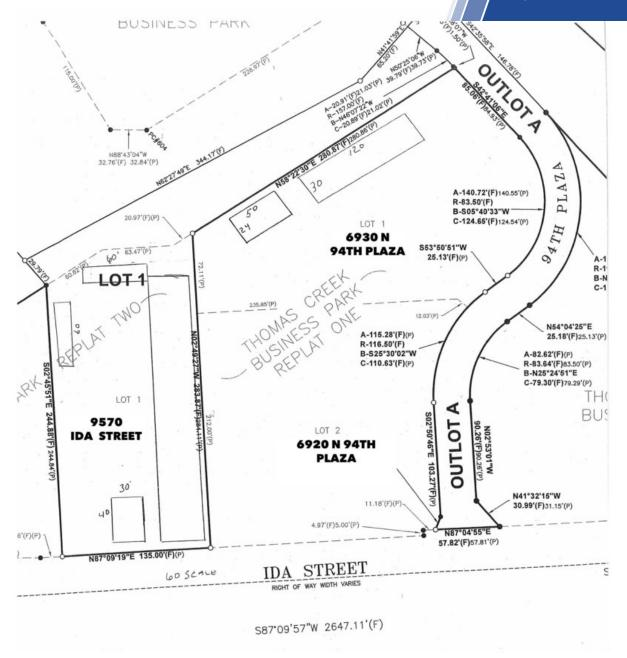
SALE PRICE:	\$1,150,000
Property Type	Industrial

DEMOGRAPHICS

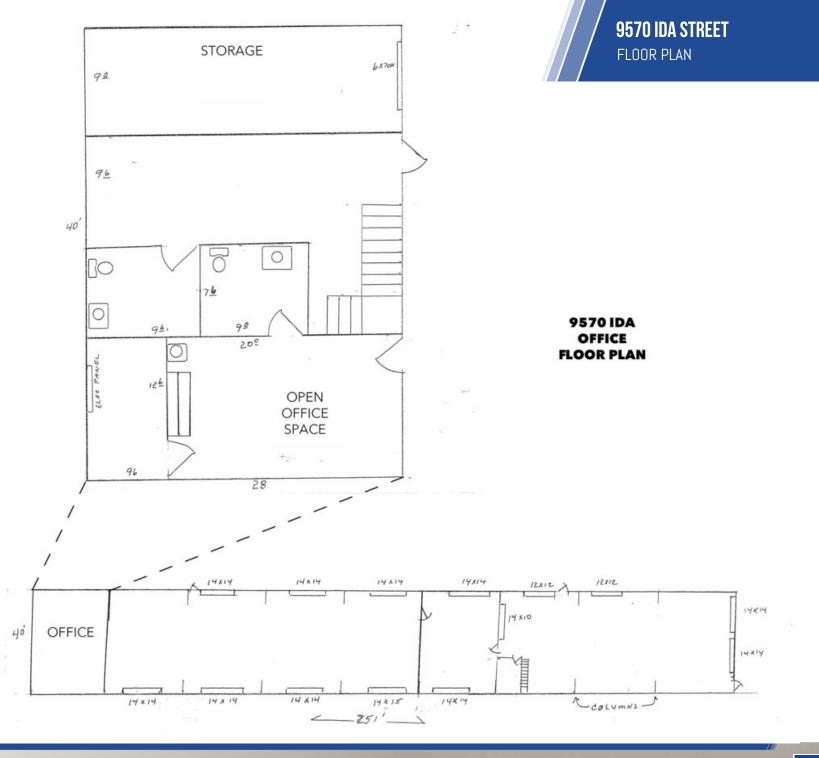
POPULATION	1 MILE	3 MILES	5 MILES
Total Population	4,979	59,123	153,587
Average Age	33.9	34.2	34.9
HOUSEHOLDS			
Total Households	2,228	24,107	64,924
People Per HH	2.2	2.5	2.4
Average HH Income	\$57,176	\$61,389	\$63,812
Average HH Value	\$140,434	\$136,951	\$140,655




9570 IDA STREET SITE PLAN


















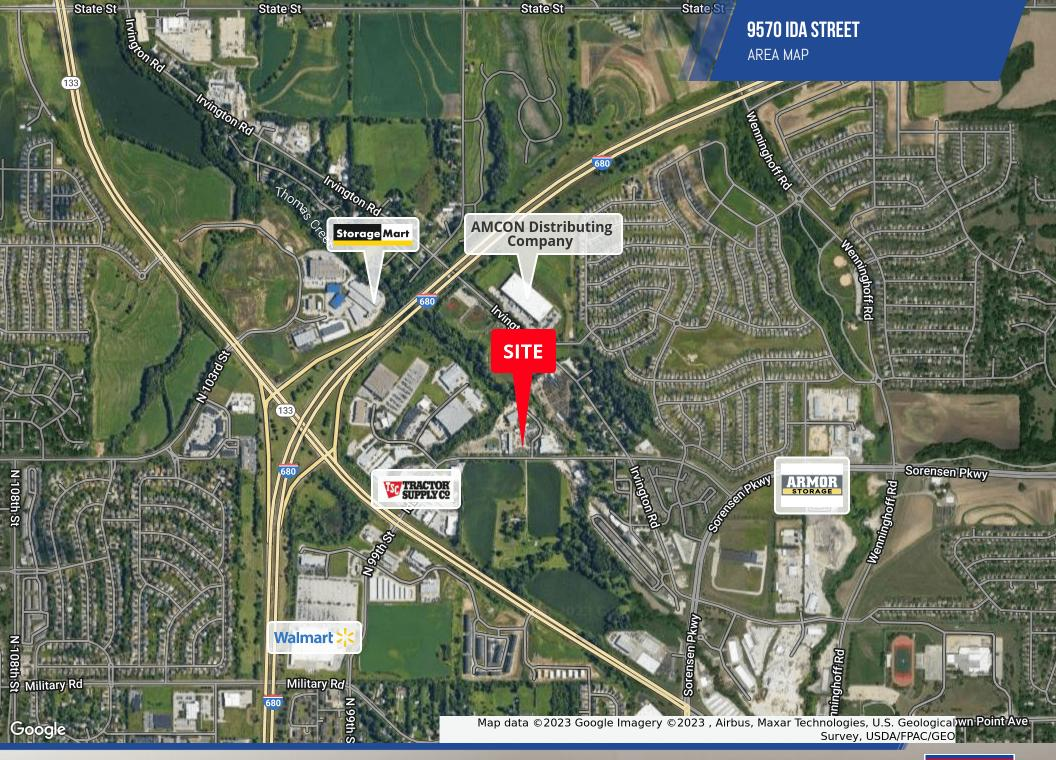






JERRY HEINRICHS, CCIM

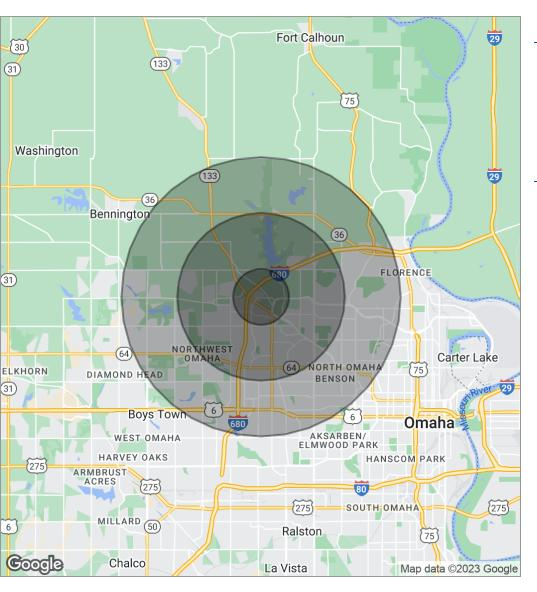




JERRY HEINRICHS, CCIM



9570 IDA STREET DEMOGRAPHICS MAP



POPULATION	1 MILE	3 MILES	5 MILES
Total population	4,979	59,123	153,587
Median age	33.9	34.2	34.9
Median age (Male)	30.2	33.8	33.6
Median age (Female)	37.4	34.5	35.9
HOUSEHOLDS & INCOME	1 MILE	3 MILES	5 MILES
HOUSEHOLDS & INCOME Total households	1 MILE 2,228	3 MILES 24,107	5 MILES 64,924
Total households	2,228	24,107	64,924

^{*} Demographic data derived from 2020 ACS - US Census



