875 FREEMAN DR, ATHENS, GA 30601



EXECUTIVE SUMMARY





OFFERING SUMMARY

Sale Price:

\$510,720

2,390 Nowhere Rd

Price / Acre \$10,500

Lot Size: $48.64 \pm \text{Acres}$

Lot Frontage: 945 ft Freeman Dr

Zoning: RS-25

Market: Clarke County

Traffic Count: 16,900 Hwy 106

PROPERTY OVERVIEW

Property located on Freeman Dr & Hawkins Lane in north Athens-Clarke County. Subject being only minutes from the Loop 10 with easy access to shopping, grocery stores, and downtown Athens. Tract is heavily wooded with pine and hardwood mix and adjoining Sandy Creek Park to the rear boundary. Property ideally suited for residential development.

LOCATION OVERVIEW

Properties located on Hawkins Lane & Freemen Dr. Short walking distance to Fowler Drive Elementary School.

PROPERTY HIGHLIGHTS

- Utilities include water, gas and electricity.
- Excellent old growth timber.
- Easy access to Loop 10.
- ACC bus system in close proximity.
- Short walking distance from Fowler Dr Elementary School.

The information contained herein is derived from a variety of sources including the owner, public records and other source Whitworth land Corporation deems to be reliable. Whitworth Land Corporation has no reason to doubt, but does not guarantee the accuracy of this information.

GRANT WHITWORTH 706.548.9300 grantwhitworth@gmail.com

Revised: 10-13-2022

875 FREEMAN DR, ATHENS, GA 30601



LOCATION MAP





GRANT WHITWORTH 706.548.9300

875 FREEMAN DR, ATHENS, GA 30601



AERIAL MAP



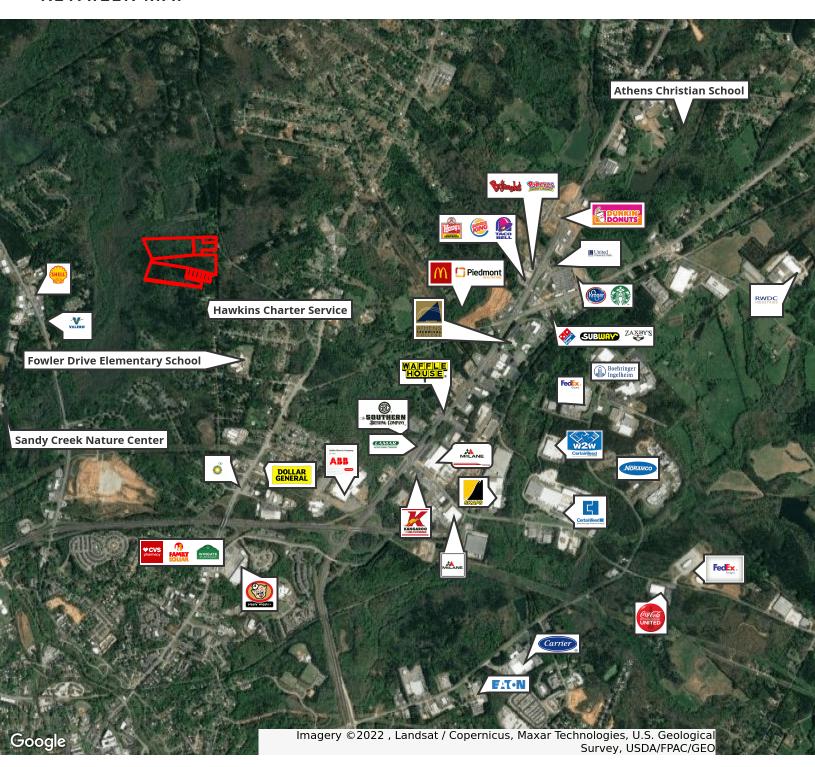
GRANT WHITWORTH 706.548.9300

grantwhitworth@gmail.com

875 FREEMAN DR, ATHENS, GA 30601



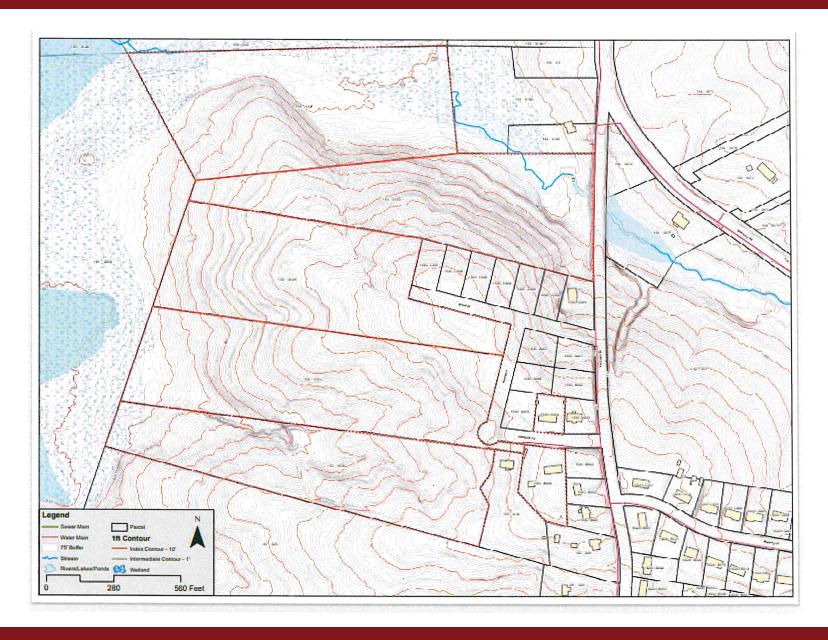
RETAILER MAP



706.548.9300 grantwhitworth@gmail.com

875 FREEMAN DR, ATHENS, GA 30601





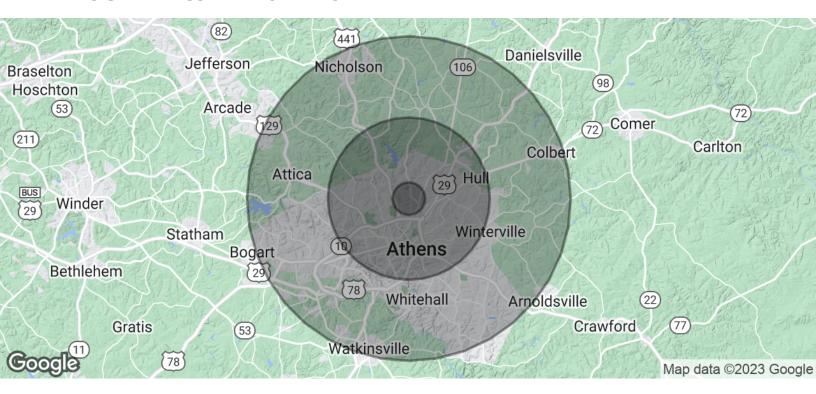
GRANT WHITWORTH

706.548.9300 grantwhitworth@gmail.com

875 FREEMAN DR, ATHENS, GA 30601



DEMOGRAPHICS MAP & REPORT



POPULATION	1 MILE	5 MILES	10 MILES
Total Population	1,335	80,971	169,381
Average Age	28.9	27.1	30.3
Average Age (Male)	29.9	26.5	29.5
Average Age (Female)	28.1	27.6	31.0
HOUSEHOLDS & INCOME	1 MILE	5 MILES	10 MILES
Total Households	470	27.437	61.174

HOOSEHOLDS & INCOME	INILE	2 MILES	IO MILES
Total Households	470	27,437	61,174
# of Persons per HH	2.8	3.0	2.8
Average HH Income	\$41,405	\$40,234	\$55,382
Average House Value	\$138,414	\$157,009	\$187,387

^{*} Demographic data derived from 2020 ACS - US Census