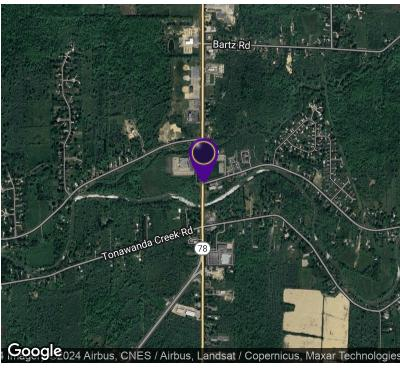
Transit Road and Tonawanda Creek Road, Pendleton, NY 14094





### OFFERING SUMMARY

Sale Price:

Lot Size:

Subject To Offer

### PROPERTY OVERVIEW

646' +/- Frontage on Tonawanda Creek Rd with 960 +/- FT of Irregular Depth. This 6.3+/- Acres is just west 400+/- FT off the corner of Transit Road. Building plans and all permits in place to construct 5 buildings two-story each with 8 apartments in each, for a total of 40 apartments. Also available are 2+/- acres of Vacant Land to the north available with the potential to build a few more apartment buildings. Owner will be starting construction summer of 2022.

#### **LOCATION OVERVIEW**

Located 0.5 mile North of Millersport Highway in the town of Amherst. Excellent visibility, high traffic volume, over 30,000 cars daily. Development in the area consists of retail outlets, automobile dealerships, restaurants, hotels, gasoline service stations, banks, apartments, office buildings, and residences. Northwest corner of Transit Road and Tonawanda Creek Road. Some of these businesses include New York Beer Project Bar and Restaurant, and Dollar General. Newly expanded and remodeled Niagara Produce Grocery Market across Transit Road and the Northwest Corner of Transit Road and Tonawanda Creek Road.

#### and me Normweer eer

- Zoned and Approved with all building plans and permits for 40 Apartments
- Excellent Development Opportunity

PROPERTY HIGHLIGHTS

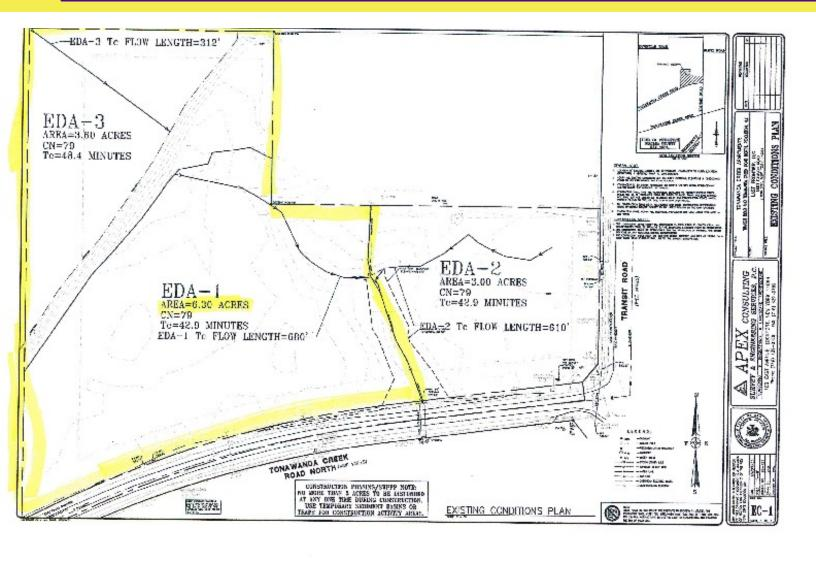
6.3 +/- Acres

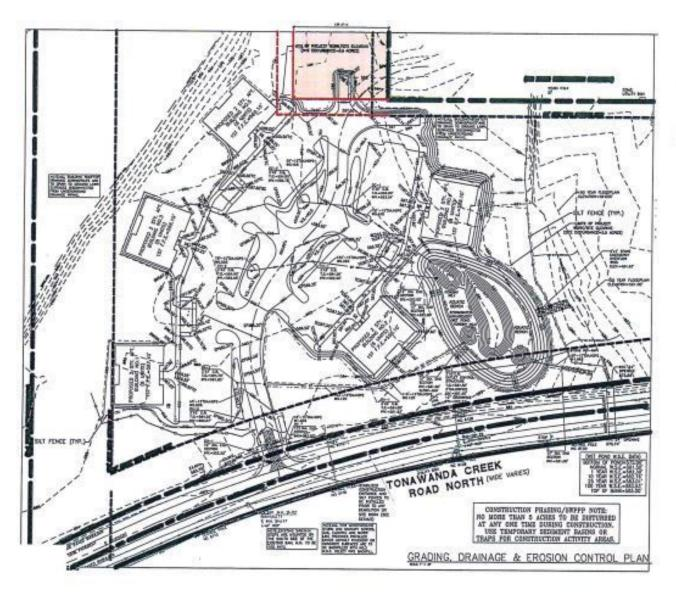


RICK RECCKIO 716.998.4422 rick@recckio.com

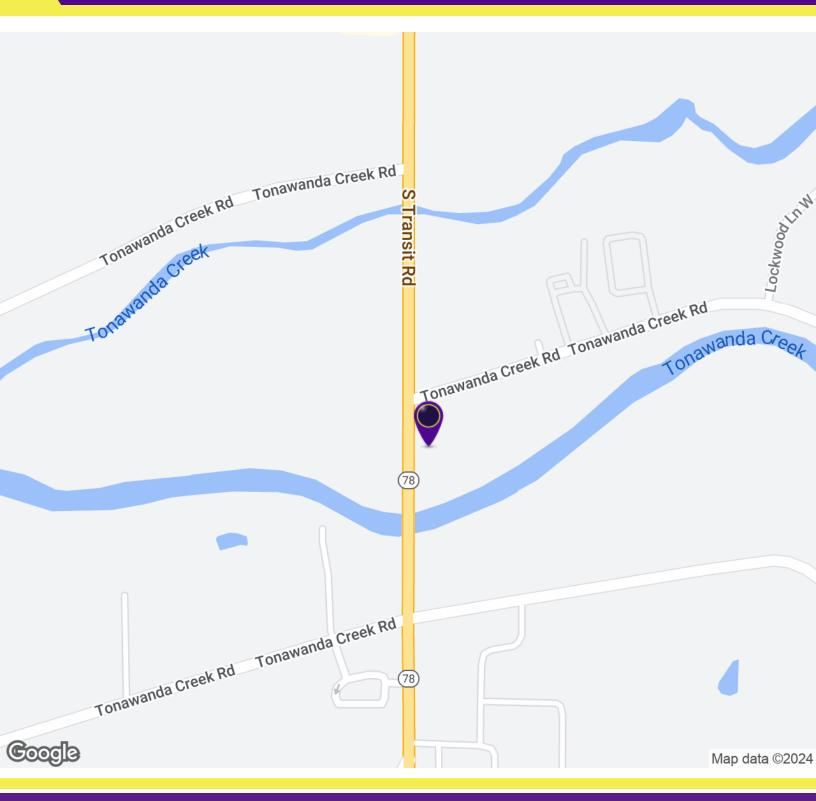
6.3 Acres

4455 TRANSIT ROAD, SUITE 3B Williamsville, NY 14221 (O) 716.631.5555 // (F) 716.632.6666 www.recckio.com

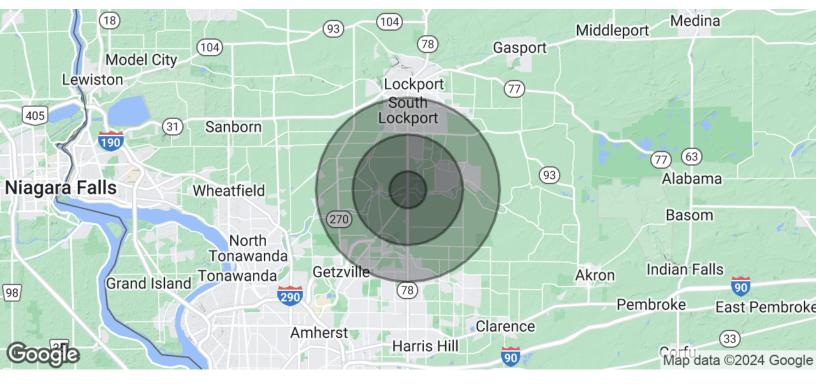












POPULATION	1 MILE	3 MILES	5 MILES
Total Population	843	9,456	31,566
Average Age	45.4	43.3	43.5
Average Age (Male)	44.1	42.8	42.8
Average Age (Female)	45.9	43.9	44.3
HOUSEHOLDS & INCOME	1 MILE	3 MILES	5 MILES
Total Households	395	4,141	13,527
# of Persons per HH	2.1	2.3	2.3
Average HH Income	\$87,001	\$89,941	\$95,905
			\$395,272

<sup>\*</sup> Demographic data derived from 2020 ACS - US Census

