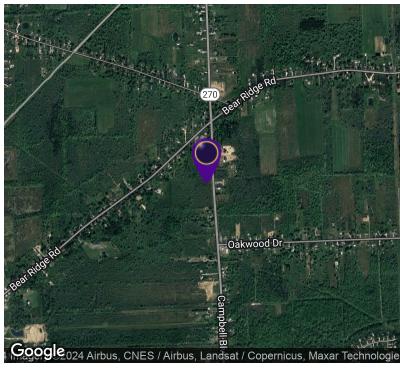
6934 Campbell Boulevard, Pendleton, NY 14120





OFFERING SUMMARY

Sale Price:

\$299,000

PROPERTY OVERVIEW

4.6+/- Acres of Residential Land has Sewers, Water and Gas available at the street. Great site to build your dream home. Excellent Location very accessible. The local population within a 7 mile radius is 59,095 persons with an average household income of \$65,074. Entire site can be sub-divided into 5 single family house building lots. Consisting of 9/10th of an Acre for each lot with 105' +/- of frontage and 404' +/- of depth. Asking \$69,900 for each lot if sub-divided.

LOCATION OVERVIEW

Located within a few minutes of the Town of Pendleton's Town Park. Between Bear Ridge Road and Oakwood Drive. Just a few minutes from Transit Road.

Lot Size: 4.6 Acres

PROPERTY HIGHLIGHTS

- 4.6+/- Acres Vacant Land
- Motivated Seller
- Flat Land
- Very Accessible
- Excellent for Residential use
- Zoned Single Family
- · Any Reasonable offer Accepted

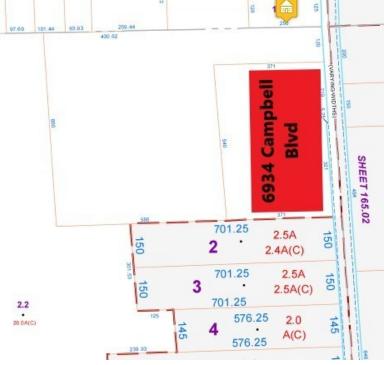


RICK RECCKIO 716.998.4422 rick@recckio.com 4455 TRANSIT ROAD, SUITE 3B Williamsville, NY 14221 (O) 716.631.5555 // (F) 716.632.6666 www.recklo.com

6934 Campbell Boulevard, Pendleton, NY 14120

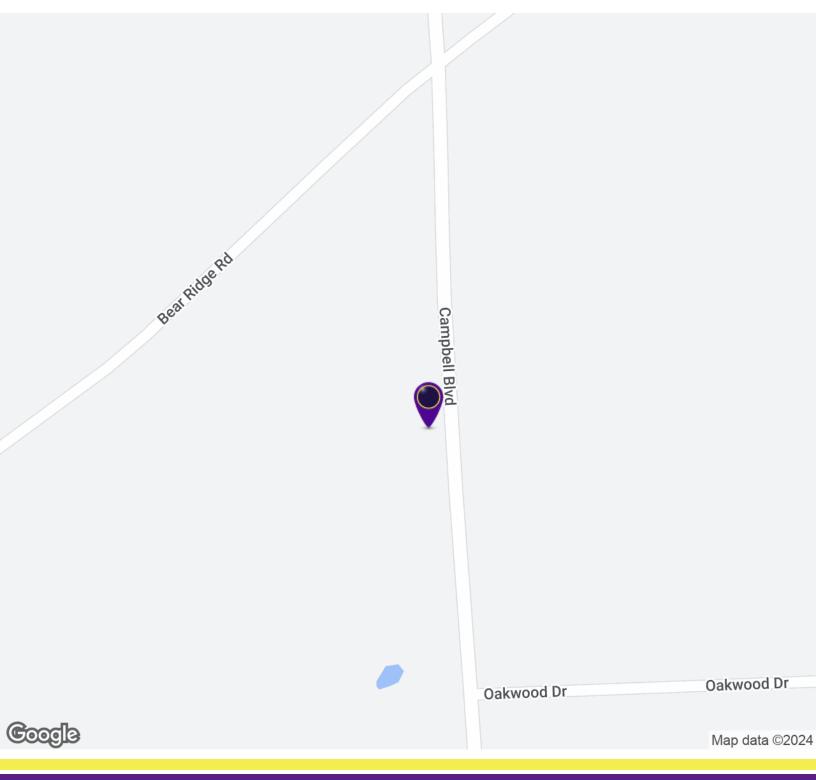






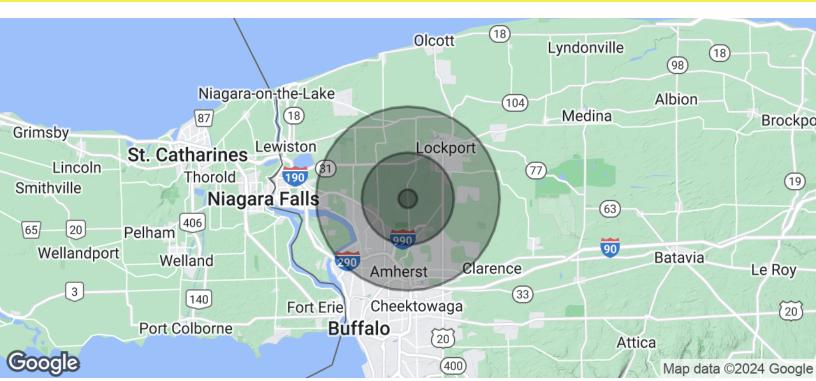


6934 Campbell Boulevard, Pendleton, NY 14120





6934 Campbell Boulevard, Pendleton, NY 14120



POPULATION	1 MILE	5 MILES	10 MILES
Total Population	1,024	36,866	318,857
Average Age	40.3	40.9	43.2
Average Age (Male)	42.6	39.0	41.3
Average Age (Female)	38.2	42.2	44.8
HOUSEHOLDS & INCOME	1 MILE	5 MILES	10 MILES
Total Households	399	15,355	143,979
# of Persons per HH	2.6	2.4	2.2
Average HH Income	\$109,233	\$94,272	\$85,426
Average House Value	\$931,212	\$452,575	\$220,118

^{*} Demographic data derived from 2020 ACS - US Census

