

Maplewood Office Park

PORTSMOUTH, NH



PRESENTED BY:

KELLER WILLIAMS COASTAL REALTY

603.610.8500 750 Lafayette Rd. Suite 201 - Coastal Land & Commercial Group Portsmouth, NH 03801

ETHAN ASH

Commercial & Investment Specialist, MiCP 0: +16036108500 X1430 C: 603.707.2319 ethan.ash@kw.com NH #071469

DAVE GARVEY Managing Director 0: 603.610.8523 C: 603.491.2854 davegarvey@kwcommercial.com NH #004637

Property Summary



PROPERTY DESCRIPTION

This office space is excellent for professional needing a small space with multiple offices, reception area, private bath and kitchenette area. With views of the bay and a short walk from Portsmouth downtown, this space has a designated parking spot along with additional visitor parking. The space is available now!

PROPERTY HIGHLIGHTS

- Short walk from Foundry Parking Garage
- Good foot and driving traffic
- Quiet working space abutting North Mill Pond and North Cemetery

OFFERING SUMMARY

Lease Rate:	Negotiable
Number of Units:	1
Available SF:	Fully Leased
Building Size:	556 SF

DEMOGRAPHICS	0.5 MILES	1 MILE	1.5 MILES
Total Households	1,929	4,988	7,337
Total Population	3,044	8,782	13,536
Average HH Income	\$111,044	\$110,735	\$106,459



Property Details

Lease Rate	NEGOTIABLE
LOCATION INFORMATION	
Building Name	Maplewood Office Park
Street Address	118 Maplewood Ave
City, State, Zip	Portsmouth, NH 03801
Signal Intersection	No
Road Type	Paved
Market Type	Medium
Nearest Highway	I-95
Nearest Airport	Pease International Airport

BUILDING INFORMATION

Building Size	556 SF
Building Class	В
Tenancy	Single
Year Built	1990
Gross Leasable Area	556 SF
Construction Status	Existing
Framing	Wood
Condition	Good
Roof	Asphault Shingle
Free Standing	Yes
Number of Buildings	3

PROPERTY INFORMATION

Property Type	Office
Property Subtype	Office Building
Zoning	CD4-L1
Lot Size	0 Acres
APN #	0124-0005-00C4
Lot Frontage	100 ft
Corner Property	No
Traffic Count	10834
Traffic Count Street	Maplewood Ave
Amenities	Central A/C, City Water/Sewer
Waterfront	Yes

PARKING & TRANSPORTATION

Street Parking	Yes
Parking Type	Surface
Parking Ratio	0.5
Number of Parking Spaces	1

UTILITIES & AMENITIES

Security Guard	No
Handicap Access	No
Restrooms	1
Gas / Propane	Yes




Additional Photos





Additional Photos



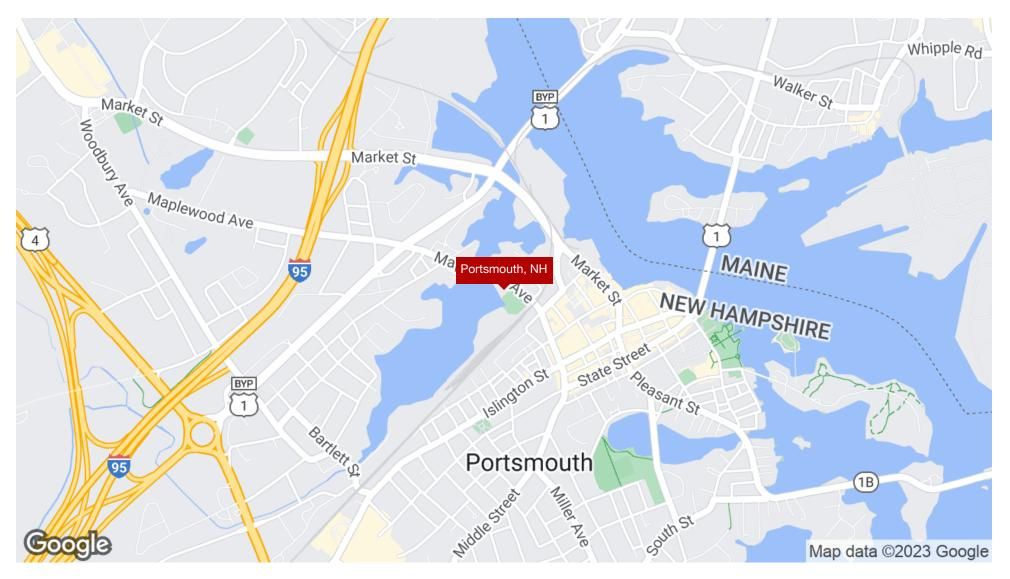




LOCATION INFORMATION

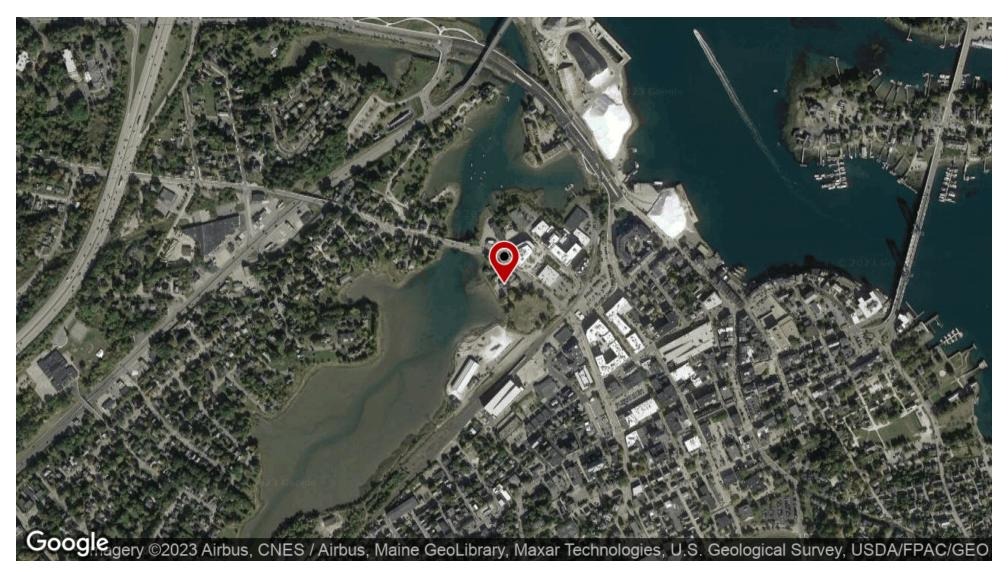
REGIONAL MAP

Regional Map





Aerial Map







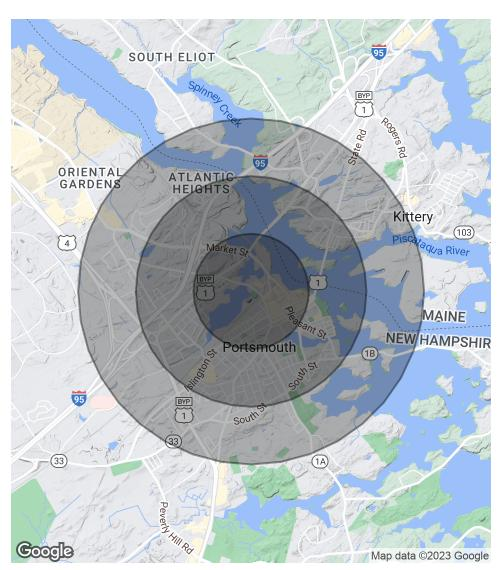


DEMOGRAPHICS MAP & REPORT

Demographics Map & Report

POPULATION	0.5 MILES	1 MILE	1.5 MILES
Total Population	3,044	8,782	13,536
Average Age	39.1	44.7	45.4
Average Age (Male)	38.1	43.6	44.0
Average Age (Female)	41.2	44.4	46.3
HOUSEHOLDS & INCOME	0.5 MILES	1 MILE	1.5 MILES
Total Households	1,929	4,988	7,337
# of Persons per HH	1.6	1.8	1.8
Average HH Income	\$111,044	\$110,735	\$106,459
Average House Value	\$518,457	\$569,039	\$543,925

* Demographic data derived from 2020 ACS - US Census





10