

# FOR LEASE | RETAIL SPACE 1,650 SF | 99 Varet St | Retail Space for Lease

99 Varet St, Brooklyn, NY 11206

Shlomi Bagdadi 718.437.6100 sb@tristatecr.com Eddie Keda 718.437.6100 x117 Eddie.K@TriStateCR.com



99 Varet St, Brooklyn, NY 11206



#### **Executive Summary**



#### **OFFERING SUMMARY**

Number of Units:

#### PROPERTY OVERVIEW

Lease Rate: Call: 718-437-6100

Vanilla boxed Basement

Available SF: Fully Leased

10.5 ft ceilings

Building Size: 4,125 SF

LOCATION OVERVIEW

Lot Size: 2,500 SF

Located in the Bushwick neighborhood of Brooklyn between Graham Ave & Humboldt St near the Flushing Ave subway station.

ot size. 2,300 si Ti

1 Nearest Transit: J & M trains at Flushing Ave and the B43 bus line.

Zoning: R6

Nearby tenants include Chase Bank, McDonald's, Walgreens, Bank of America, Food Bazaar, Bushwick Grind Cafe, Dunkin', Taco Bell, Burger King, TD Bank, T-Mobile, Planet

Fitness, and more!



99 Varet St, Brooklyn, NY 11206



#### **Additional Photos**









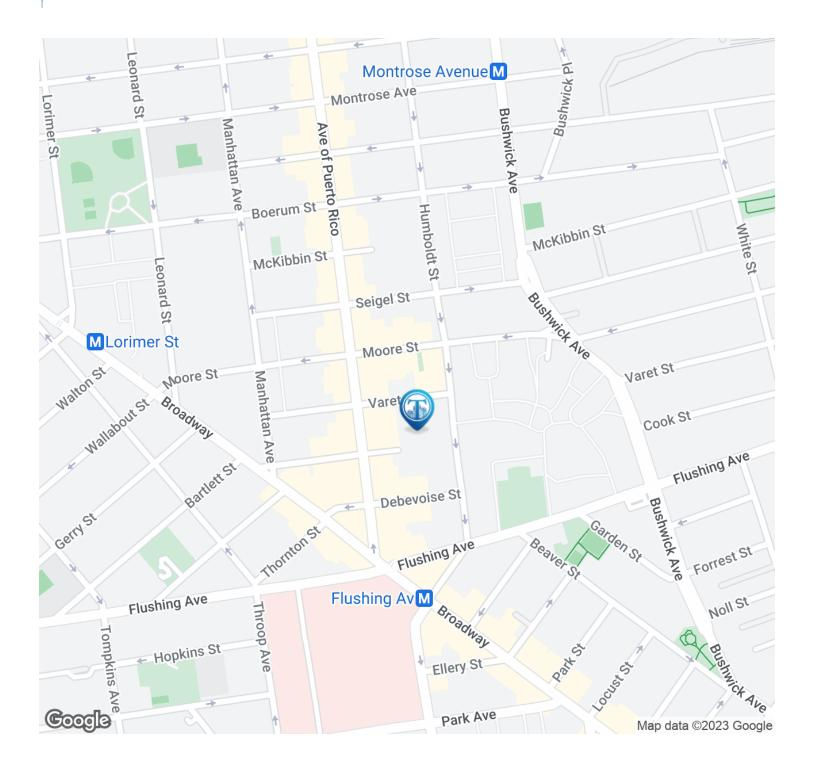




99 Varet St, Brooklyn, NY 11206



### Location Map

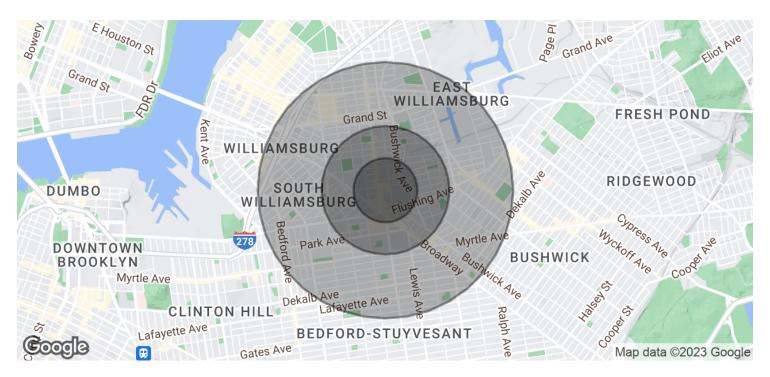




99 Varet St, Brooklyn, NY 11206



#### Demographics Map & Report



POPULATION	<b>0.25 MILES</b>	0.5 MILES	1 MILE
Total Population	13,457	43,797	174,377
Average Age	34.0	32.4	29.3
Average Age (Male)	28.4	28.8	27.6
Average Age (Female)	38.1	35.8	30.9
HOUSEHOLDS & INCOME	0.25 MILES	0.5 MILES	1 MILE
HOUSEHOLDS & INCOME Total Households	<b>0.25 MILES</b> 5,428	<b>0.5 MILES</b> 17,306	<b>1 MILE</b> 66,740
Total Households	5,428	17,306	66,740

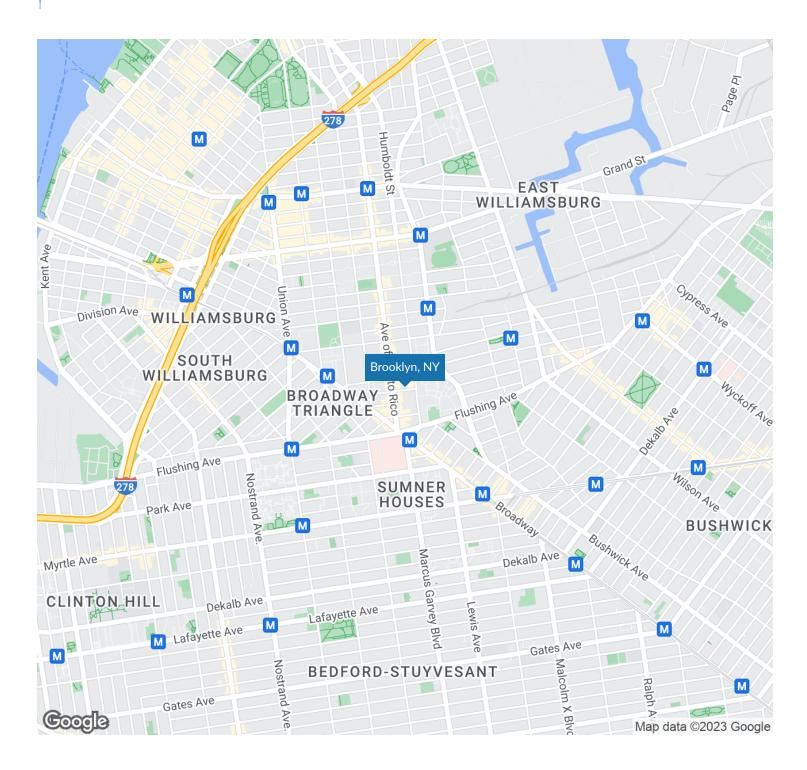
<sup>\*</sup> Demographic data derived from 2020 ACS - US Census



99 Varet St, Brooklyn, NY 11206



Regional Map





99 Varet St, Brooklyn, NY 11206



### Retailer Map

