985 Ridge Rd Webster, NY 14580









985 Ridge Rd Webster, NY 14580





PROPERTY DESCRIPTION

Large, freestanding building with a drive-through on a corner lot with multiple curb cuts. The landscaping on this property allows for outstanding visibility from all directions. The building can be subdivided for creditable tenants. This location in Webster's retail corridor provides opportunities for a variety of uses, including restaurants, medical offices, professional office space, and standard retail concepts.

LOCATION DESCRIPTION

This corner lot sits at a signalized intersection in the heart of a growing retail corridor that runs between Ridge Road and NY-104 in Webster. There are multiple national retailers in the area, including (but not limited to) Wegmans, Lowes, Hobby Lobby, Starbucks, Walgreens, Wendy's, HomeGoods, Burger King, TJ Maxx, Red Robin, Uno, Panera, Barnes & Noble, Kohls, Michaels, and Dick's Sporting Goods.

PROPERTY HIGHLIGHTS

- Corner Lot
- Signalized intersection
- Excellent visibility
- Monument signage
- Drive-thru

SPACES	LEASE RATE	SIZE (SF)
Available Building	\$30.00 SF/yr	14,690





985 Ridge Rd Webster, NY 14580








716.998.2943 | brian@donovanres.com 460 East Ave, Rochester, NY 14607 www.donovanres.com NY #10491202934



985 Ridge Rd Webster, NY 14580







Interior photo





716.998.2943 | brian@donovanres.com 460 East Ave, Rochester, NY 14607 www.donovanres.com NY #10491202934



985 Ridge Rd Webster, NY 14580







Interior photo of rear storage/loading area

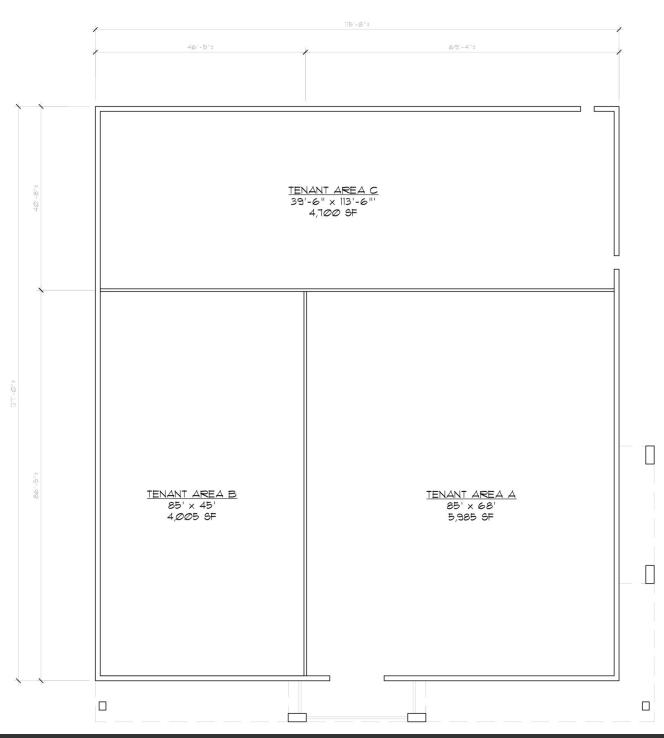


716.998.2943 | brian@donovanres.com 460 East Ave, Rochester, NY 14607 www.donovanres.com NY #10491202934



985 Ridge Rd Webster, NY 14580





Concept site plan for a multi-tenant building





985 Ridge Rd Webster, NY 14580





Concept facade updates for a multi-tenant building







985 Ridge Rd Webster, NY 14580









985 Ridge Rd Webster, NY 14580



DEMOGRAPHICS	1 MI	2 MI	3 MI	10 MIN
Population				
2022 Estimated Population	6,347	26,342	46,667	69,482
2027 Projected Population	6,275	26,043	46,109	68,673
2020 Census Population	6,167	26,624	47,125	69,993
2010 Census Population	5,432	22,969	42,412	64,473
2022 Median Age	49.8	44.8	44.0	44.2
Households				
2022 Estimated Households	3,349	11,263	19,381	28,834
2027 Projected Households	3,304	11,117	19,121	28,453
2020 Census Households	3,288	11,378	19,575	29,023
2010 Census Households	2,922	9,616	17,048	26,014
Race and Ethnicity				
2022 Estimated White	83.6%	85.6%	85.0%	83.2%
2022 Estimated Black or African American	4.4%	3.7%	4.1%	5.4%
2022 Estimated Asian or Pacific Islander	3.7%	2.9%	3.0%	2.9%
2022 Estimated American Indian or Native Alaskan	-	0.2%	0.2%	0.2%
2022 Estimated Other Races	8.3%	7.6%	7.8%	8.4%
2022 Estimated Hispanic	6.7%	5.4%	5.7%	6.5%
Income				
2022 Estimated Average Household Income	\$71,118	\$95,644	\$105,702	\$101,606
2022 Estimated Median Household Income	\$59,437	\$80,157	\$85,751	\$84,561
2022 Estimated Per Capita Income	\$37,722	\$40,982	\$43,973	\$42,257
Education (Age 25+)				
2022 Estimated High School Graduate	25.4%	21.8%	20.1%	21.3%
2022 Estimated Some College	21.1%	17.2%	16.2%	16.0%
2022 Estimated Associates Degree Only	16.3%	13.2%	12.9%	12.8%
2022 Estimated Bachelors Degree Only	19.6%	23.6%	25.9%	25.5%
2022 Estimated Graduate Degree	13.2%	19.0%	19.7%	19.0%
2022 Estimated College Educated	70.2%	73.0%	74.7%	73.3%
Business				
2022 Estimated Total Businesses	255	761	1,272	1,918
2022 Estimated Total Employees	4,729	9,053	13,172	25,307
2022 Estimated Employee Population per Business	18.5	11.9	10.4	13.2
2022 Estimated Residential Population per Business	24.9	34.6	36.7	36.2



