

FOR LEASE | RETAIL SPACE 1,000 SF | 798 Southern Blvd | Highly Visible Corner Retail Space for Lease

798 Southern Blvd, Bronx, NY 10455

Shlomi Bagdadi 718.437.6100 sb@tristatecr.com Dov Bleich 718.437.6100 x111 Dov.B@TriStateCR.com





Executive Summary



OFFERING SUMMARY

Lease Rate: Call to: 718-437-6100

Available SF: Fully Leased

Building Size: 10,000 SF

Lot Size: 2,500 Acres

Number of Units: 1

Zoning: C8-3

PROPERTY OVERVIEW

Prime Woodstock, Bronx

Sitting on the Longwood train station

Near all major highways

Highly visible corner retail

High ceiling

Turn key space

LOCATION OVERVIEW

Located in the Woodstock neighborhood of the Bronx between Longwood Ave & E 156th St near the Longwood Ave subway station.

Nearest Transit: 6 train at Longwood Ave and the Bx19 & Bx46 bus lines.

Nearby tenants include McDonald's, Mister Softee, CTown Supermarkets, Dunkin', Kennedy Fried Chicken, Dollar General, Blink Fitness, Mobil, Exxon, and more!






Additional Photos



















Additional Photos









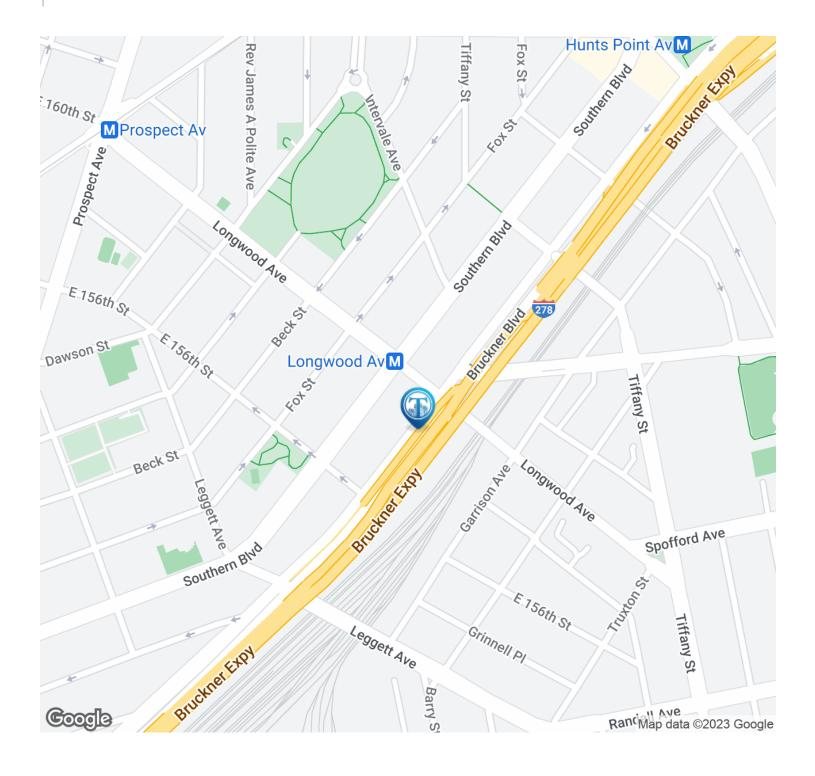








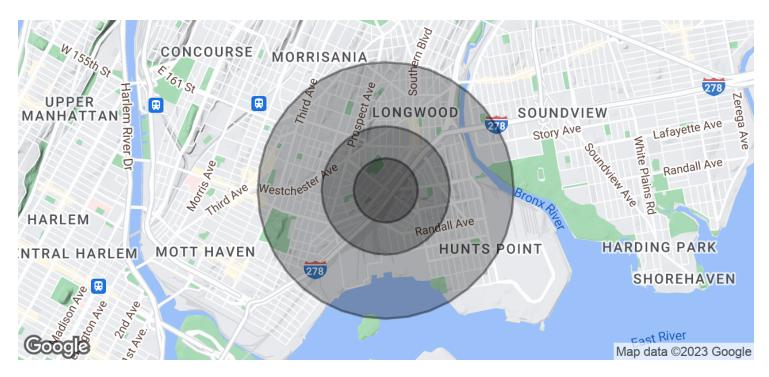
Location Map







Demographics Map & Report



| POPULATION | 0.25 MILES | 0.5 MILES | 1 MILE |
|---------------------------------------|----------------------------|-------------------------|----------------------|
| Total Population | 9,224 | 37,021 | 113,741 |
| Average Age | 34.5 | 32.6 | 32.2 |
| Average Age (Male) | 34.3 | 30.8 | 29.4 |
| Average Age (Female) | 35.4 | 35.9 | 34.9 |
| | | | |
| | | | |
| HOUSEHOLDS & INCOME | 0.25 MILES | 0.5 MILES | 1 MILE |
| HOUSEHOLDS & INCOME Total Households | 0.25 MILES 3,391 | 0.5 MILES 13,736 | 1 MILE 42,544 |
| | | | |
| Total Households | 3,391 | 13,736 | 42,544 |

^{*} Demographic data derived from 2020 ACS - US Census





Retailer Map

