

FOR SALE



6201 Metal Dr

Fort Pierce, FL 34945

PROPERTY OVERVIEW

8.45+/- Acres available for sale at Crossroads Park of Commerce in high growth Fort Pierce, Florida! Direct frontage along Interstate 95 on-ramp providing excellent visibility from the I-95 and Okeechobee Road (SR 70). The property sits next door to the under construction Interstate Commerce Center (211,000 SF Distribution Warehouse) and just north of the newly constructed Interstate Crossroads Logistics Center containing over 1M SF. Perfect location for flex warehouse projects, recreational retail, dealerships, truck stop, and more! Strategically located on the Treasure Coast, one day truck travel to Florida metros of Jacksonville, Orlando, Tampa, Miami with excellent accessibility to I-95 and the Florida Turnpike.

LOCATION OVERVIEW

Located at the Southwest corner of Interstate 95 and Okeechobee Road (SR 70) in Fort Pierce, FL.

OFFERING SUMMARY

Land Size: 8.45 +/- Acres
Land Use: GC - General Commercial
Zoning: C-3

Utilities: FPL Electric. Water and Sewer through Fort Pierce Utilities

SALE PRICE \$1,975,000



COOPER OSTEEN
VICE PRESIDENT/BROKER
Mobile 772.332.9544
costeen@slccommercial.com



SAM ZUKER
ASSOCIATE
Mobile 561.856.4116
szuker@slccommercial.com

772.220.4096 | slccommercial.com





Property Details

6201 METAL DR

FOR SALE

SALE PRICE \$1,975,000

Location Information

Street Address 6201 Metal Dr
City, State, Zip Fort Pierce, FL 34945
County/Township Saint Lucie

Zoning / Land Use Details

Zoning C-3 Land Use GC - General Commercial

LINK TO FLYOVER VIDEO

Property Details

Property Type Land
Lot Size 8.45 Acres
APN# 2324-432-0010-000-1
Utilities Fort Pierce Utility and FPL

Utilities & Amenities

Sewer Fort Pierce Utilities Authority
Water Fort Pierce Utilities Authority
Electricity FPL Electric

Location Overview

Located at the Southwest corner of Interstate 95 and Okeechobee Road (SR 70) in Fort Pierce, FL.



Additional Photos

6201 METAL DR

FOR SALE

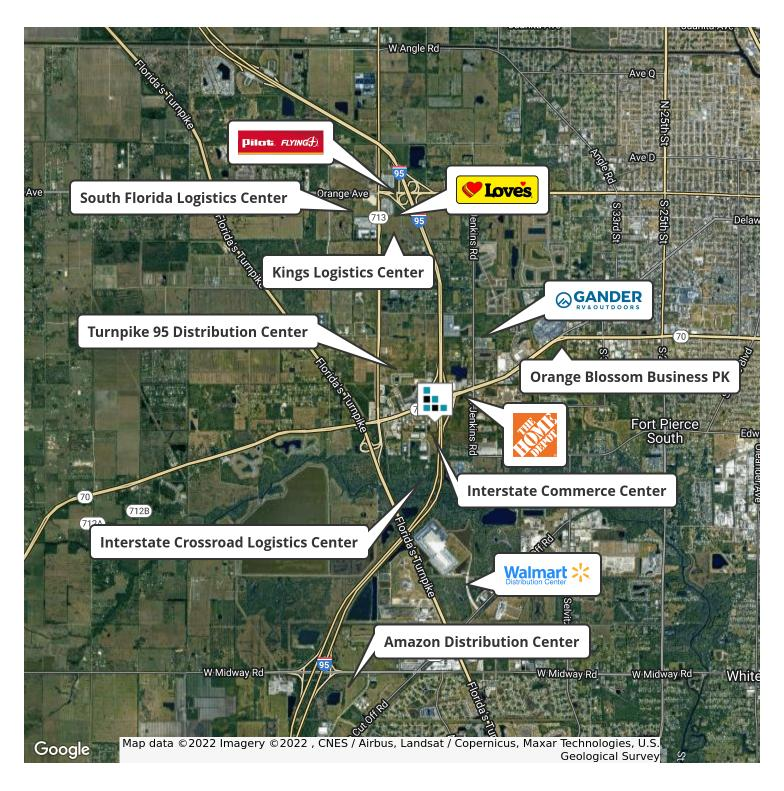




Retailer Map

6201 METAL DR

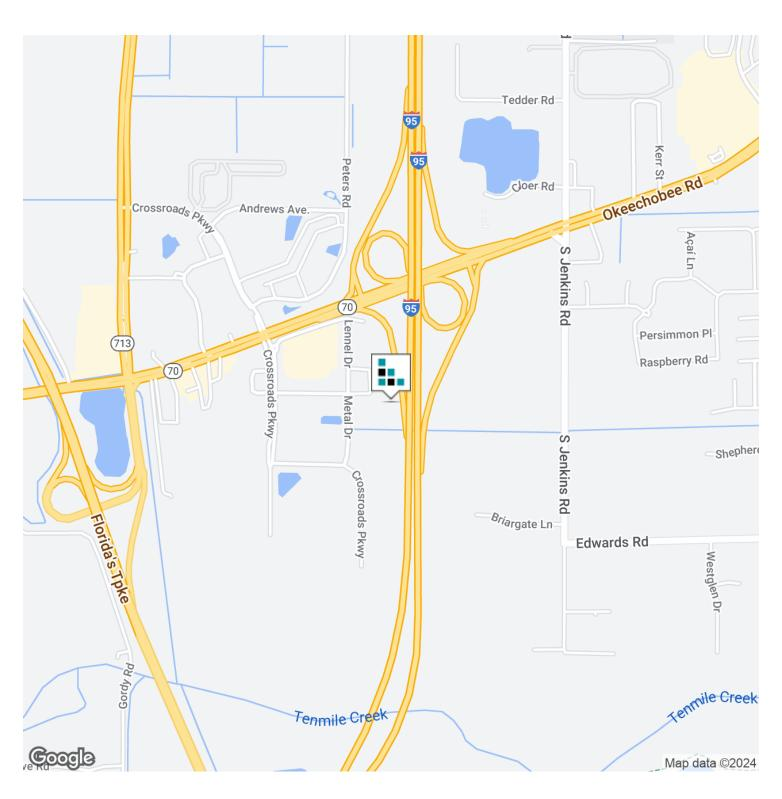
FOR SALE





Location Map

6201 METAL DR



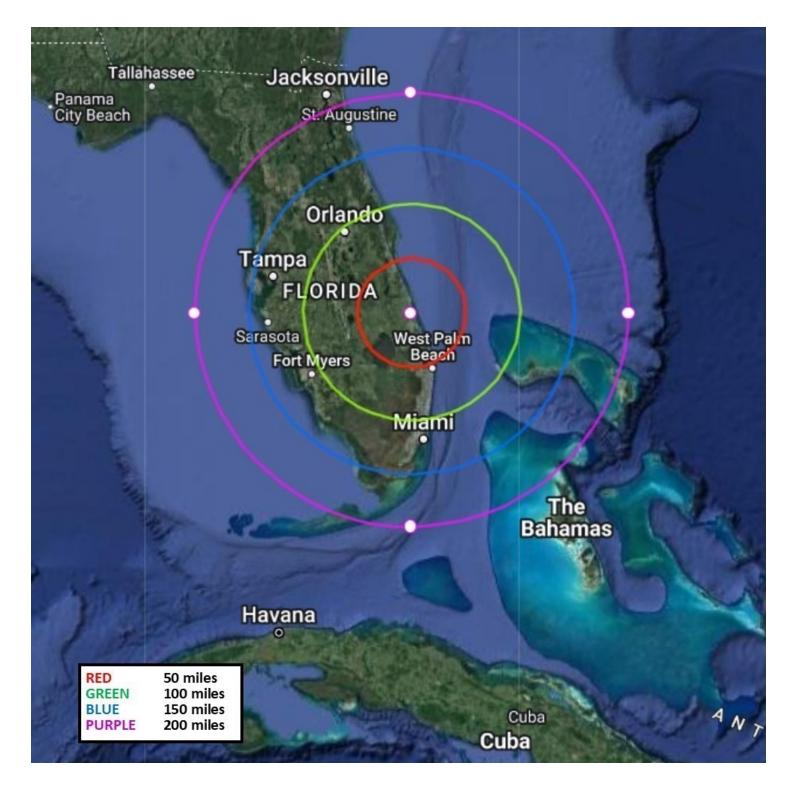


5

Metros/Radius Map

6201 METAL DR

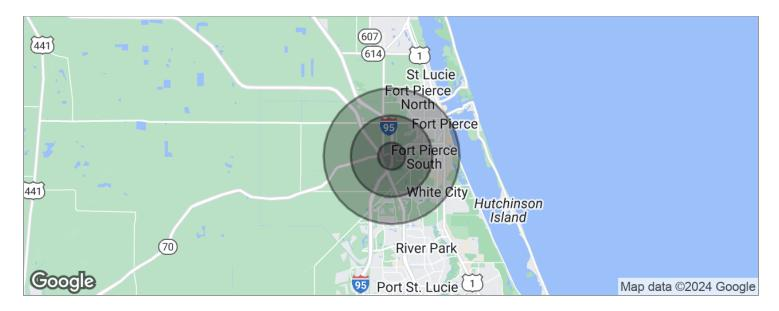
FOR SALE





Demographics Map

6201 METAL DR



POPULATION	1 MILE	3 MILES	5 MILES
Total population	1,184	17,138	72,579
Median age	41.0	36.8	39.2
Median age (Male)	35.6	32.8	36.7
Median age (Female)	44.3	41.3	41.9
HOUSEHOLDS & INCOME	1 MILE	3 MILES	5 MILES
HOUSEHOLDS & INCOME Total households	1 MILE 435	3 MILES 6,397	5 MILES 27,787
Total households	435	6,397	27,787

 $^{^{\}ast}$ Demographic data derived from 2020 ACS - US Census



FOR SALE

Disclaimer

6201 METAL DR

This presentation package has been prepared by the company representing the property for informational purposes only

and does not purport to contain all information necessary to reach a purchase decision.

The information herein has been given by the Owner or other sources believed to be reliable, but it has not necessarily been independently verified by the Company representing the property and neither its accuracy nor its completeness is guaranteed.

This information is subject to errors, omissions, changes, prior sale or withdrawal without notice by the Company representing the property and does not constitute a recommendation, endorsement or advice as to the value for the purchase of any property. Each prospective lessee or purchaser is to rely upon his/her own investigation, evaluation and judgment as to the advisability of leasing or purchasing the property.

Furthermore, any financial information and calculations presented in this analysis are believed to be accurate, but are not guaranteed and are intended for the purposes of projection and analysis only. The user of this financial information contained herein should consult a tax specialist concerning his/her particular circumstances before making any investment.

