


NORWICH DEVELOPMENT PAD

6082 State Highway 12, Norwich, NY 13815



PROPERTY DESCRIPTION

Development parcel on busy north/south state highway just outside Norwich. Currently holds established locally owned diner. Located in an established commercial district with successful businesses including Pizza Hut, Aldi, Arby's KwikFill and more. Excellent AADT at 13,000 +. Site is being offered as a retail pad for regional/national operator. Public utilities in place. Friendly zoning allows for a variety of uses and building size options. 10-year ground lease preferred. Outright sale may be considered.

| DEMOGRAPHICS | 1 MILE | 3 MILES | 5 MILES |
|-------------------|----------|----------|----------|
| Total Households | 1,726 | 4,314 | 5,750 |
| Total Population | 3,298 | 8,294 | 11,310 |
| Average HH Income | \$59,023 | \$57,338 | \$59,641 |

PROPERTY HIGHLIGHTS

- Large Flat 1.5 +/- Acre Lot
- Over 13,500 AADT
- Friendly Open Zoning to Many Uses
- Neighbors include: Aldi, Pizza Hut, Abry's & KwikFill.

OFFERING SUMMARY

| Lease Rate: | Negotiable |
|----------------|---------------------|
| Available SF: | 3,742 |
| Lot Size: | 1.5 Acres |
| Building Size: | 1,500-15,000 +/- SF |

DAVIS YOHE 315.329.1328 davis@c21bridgeway.com



SITE PICTURES

NORWICH DEVELOPMENT PAD

6082 State Highway 12, Norwich, NY 13815







21 (21 (21 (21 (





DAVIS YOHE 315.329.1328 davis@c21bridgeway.com CENTURY 21 COMMERCIAL. Bridgeway Realty

21 (21 (

21 (21 (21 (

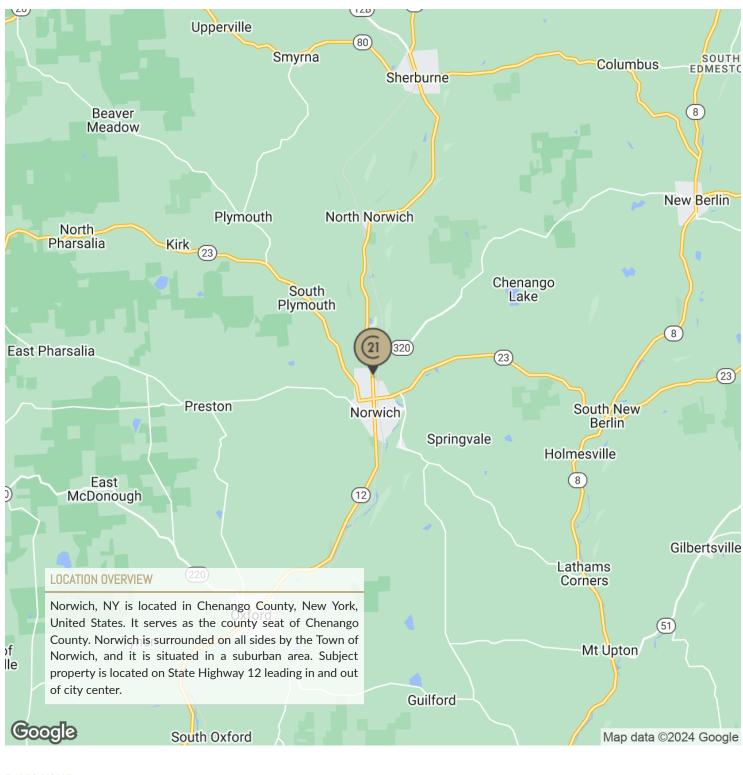
21 (



(21

NORWICH DEVELOPMENT PAD

6082 State Highway 12, Norwich, NY 13815

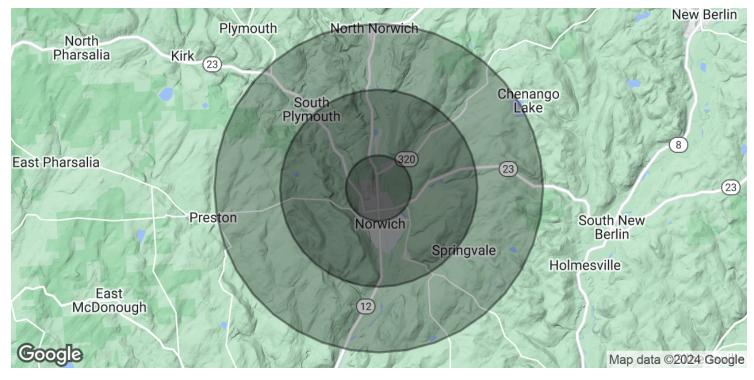


DAVIS YOHE 315.329.1328 davis@c21bridgeway.com CENTURY 21 COMMERCIAL. Bridgeway Realty



NORWICH DEVELOPMENT PAD

6082 State Highway 12, Norwich, NY 13815



| POPULATION | 1 MILE | 3 MILES | 5 MILES |
|----------------------|-----------|-----------|-----------|
| Total Population | 3,298 | 8,294 | 11,310 |
| Average Age | 45.1 | 44.2 | 44.2 |
| Average Age (Male) | 37.8 | 40.7 | 41.7 |
| Average Age (Female) | 53.2 | 47.2 | 46.7 |
| HOUSEHOLDS & INCOME | 1 MILE | 3 MILES | 5 MILES |
| Total Households | 1,726 | 4,314 | 5,750 |
| # of Persons per HH | 1.9 | 1.9 | 2.0 |
| Average HH Income | \$59,023 | \$57,338 | \$59,641 |
| Average House Value | \$113,536 | \$100,116 | \$107,136 |
| | | | |

* Demographic data derived from 2020 ACS - US Census



