## **FOR SALE**

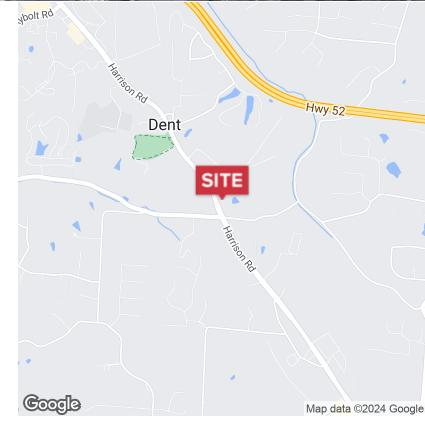




## Land | 0.73 Acres

- .73 Acre Parcel for Retail Development
- 32,000+ CPD
- Neighboring retailers include: Lowes, O'Reilly Autoparts, Panera Bread, McAlisters, United Dairy Farmers, and more!
- 130 feet of Frontage
- Call for Pricing

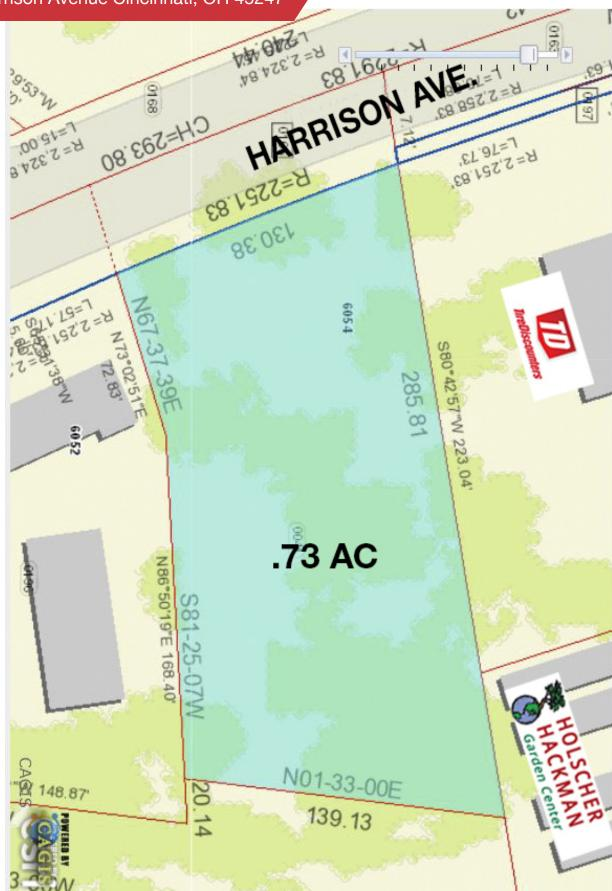
DEMOGRAPHICS			
POPULATION	AVG. HH INCOME		
5,663	\$83,461		
57,567	\$85,969		
163,450	\$73,297		
	<b>POPULATION</b> 5,663 57,567		



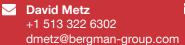
## **FOR SALE**

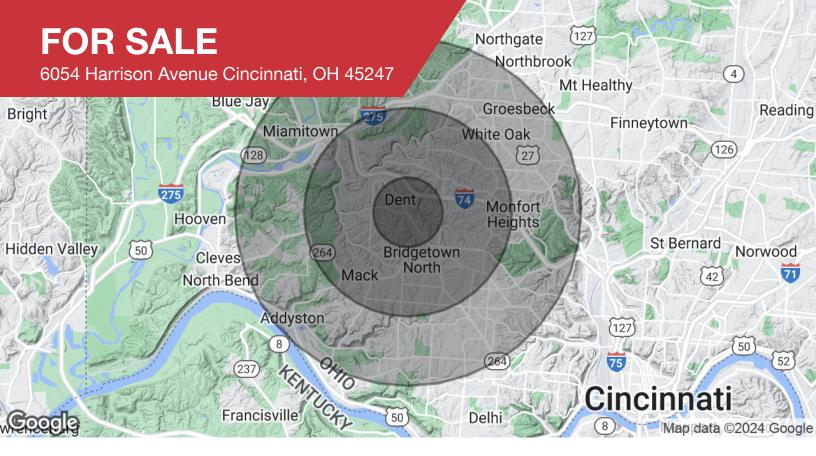


6054 Harrison Avenue Cincinnati, OH 45247









Population	1 Mile	3 Miles	5 Miles
Total population	5,663	57,567	163,450
Median age	40.1	40.9	38.6
Median age (male)	39.4	40.2	37.4
Median age (Female)	39.2	41.4	39.9
Households & Income	1 Mile	3 Miles	5 Miles
Households & Income  Total households	1 Mile 2,492	3 Miles 24,641	5 Miles 71,894
Total households	2,492	24,641	71,894

<sup>\*</sup> Demographic data derived from 2020 ACS - US Census