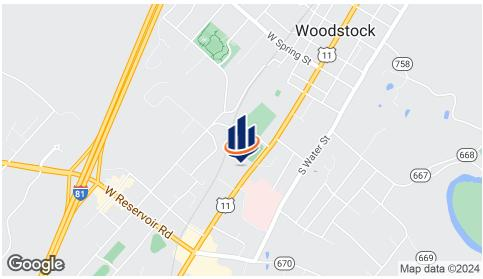


### Property Summary







#### **OFFERING SUMMARY**

Sale Price: \$1.399.000 20.490 SF **Building Size:** Lot Size: 2.156 Acres Price / SF: \$68.28 Year Built: 1950 Commercial Zoning: Northern Virginia Market: Submarket: Woodstock APN: 045A4 A 031A

#### **PROPERTY OVERVIEW**

SVN is proud to announce that we have a great redevelopment opportunity with almost 400 linear ft. on Main St in Woodstock, VA. 20,490 sq. ft. building on 2016 acres of land zoned for commercial use. This property comes with a City approved redevelopment for 48 apartments over commercial. Site plan and architecturals will need to be completed for development. Imagine this property redeveloped as a neighborhood Shopping Center with retail and office, property is across the street from The Woodstock Medical center. Explore the possibilities! Priced at \$68psf or \$1,399.000! Also available for lease at \$7.00psf NNN!

#### PROPERTY HIGHLIGHTS

- 400 ft. of Rt. 11 frontage, high visibility Main St location with plenty of parking
- Approved mixed use, 48 apartments over commercial, retail/office shopping center, big box retail, amusement center


### Additional Photos









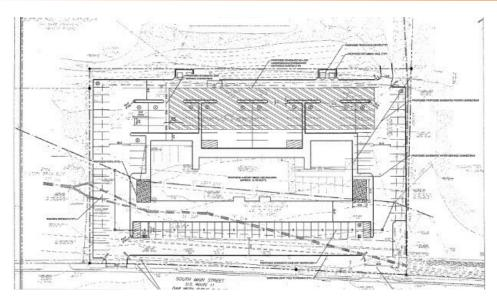






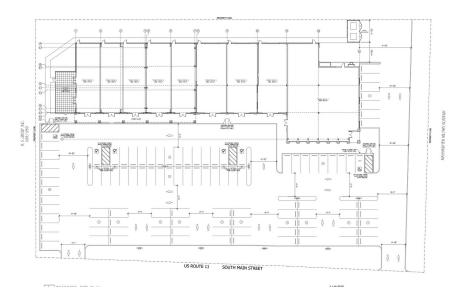
# Redevelopment Options





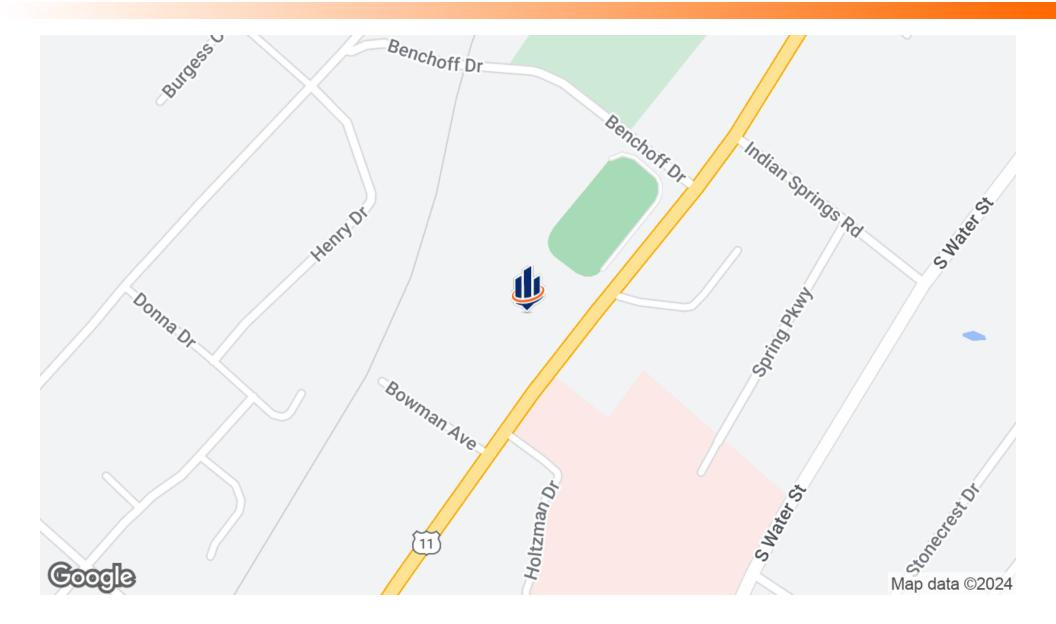






## Location Map





## Demographics Map & Report



POPULATION	5 MILES	10 MILES	15 MILES
Total Population	12,883	24,095	52,170
Average Age	42.2	44.9	45.8
Average Age (Male)	39.1	42.9	43.7
Average Age (Female)	44.9	46.3	46.6
HOUSELIOLDS & INCOME	5 MU 50	40 1411 50	45 140 50
HOUSEHOLDS & INCOME	5 MILES	10 MILES	15 MILES
HOUSEHOLDS & INCOME Total Households	<b>5 MILES</b> 5,843	<b>10 MILES</b> 11,338	<b>15 MILES</b> 25,290
Total Households	5,843	11,338	25,290

2020 American Community Survey (ACS)

