

### FOR LEASE | RETAIL/OFFICE SPACE 600 SF | 134 Lexington Ave | Prime Retail/Office Space for Lease

134 Lexington Avenue, New York, NY 10016

Shlomi Bagdadi 718.437.6100 sb@tristatecr.com

718.437.6100 x110 Avi.A@TriStateCR.com



## 600 SF | 134 Lexington Ave | Prime Retail/Office Space for Lease

134 Lexington Avenue, New York, NY 10016



#### **Executive Summary**



#### **OFFERING SUMMARY**

Lease Rate: Call: 718-437-6100

Available SF: 600 SF

Building Size: 3,982 SF

Lot Size: 1,320 SF

Zoning: C6-2A

#### **PROPERTY OVERVIEW**

Retail/office space in a prime, high-traffic location 500 SF Lower-level space with backyard access is optionally available

#### **LOCATION OVERVIEW**

Located in the Kips Bay neighborhood between E 28th & E 29th St. Close to a plethora of high-traffic brands and plenty of easy means of commute.

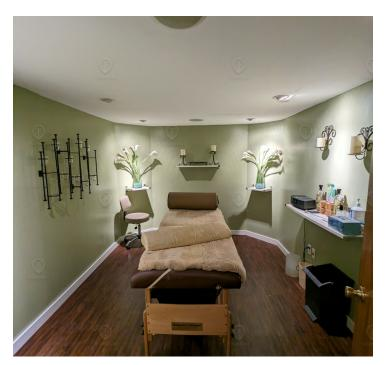
Nearest Transit: 4 & 6 lines at 28th St and M102 & M101 bus lines.

Nearby tenants include Whole Foods Market, McDonald's, Dunkin', Felix Roasting Co., Chick-fil-A, Starbucks, Chipotle Mexican Grill, Capital One Bank, Walgreens Pharmacy, Trader Joe's, Popeyes Louisiana Kitchen, Chase Bank, CAVA, Wingstop, and more!





#### **Additional Photos**







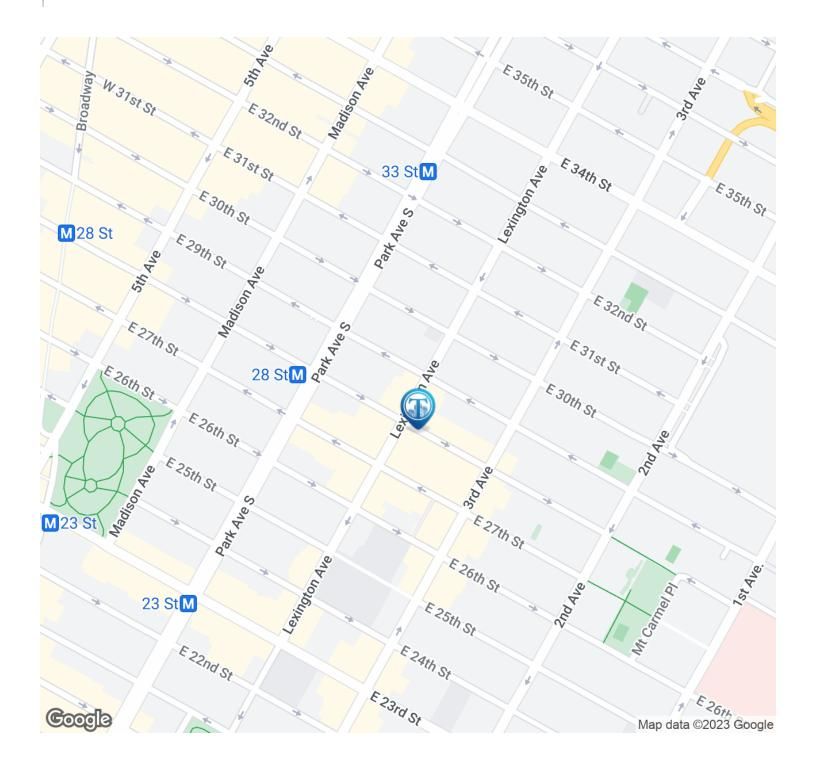








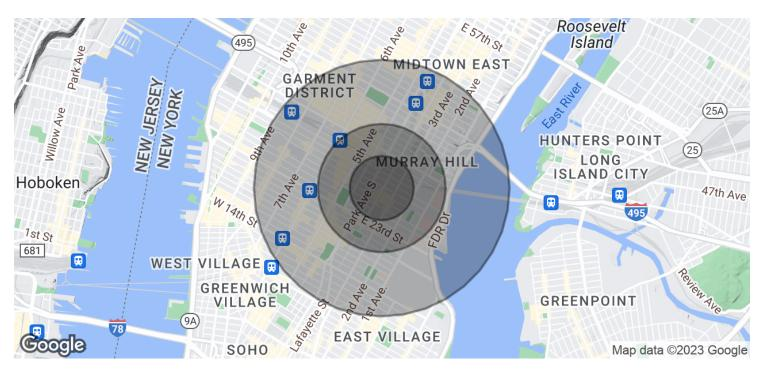
### Location Map







### Demographics Map & Report



POPULATION	0.25 MILES	0.5 MILES	1 MILE
Total Population	20,618	69,535	206,915
Average Age	34.2	36.3	37.2
Average Age (Male)	35.1	35.9	37.2
Average Age (Female)	36.1	36.6	37.3
HOUSEHOLDS & INCOME	0.25 MILES	0.5 MILES	1 MILE
HOUSEHOLDS & INCOME Total Households	<b>0.25 MILES</b> 13,343	<b>0.5 MILES</b> 44,777	<b>1 MILE</b> 128,685
Total Households	13,343	44,777	128,685

<sup>\*</sup> Demographic data derived from 2020 ACS - US Census





### Retailer Map



