

FOR LEASE | RETAIL SPACE 1,500 SF | 373 Stockton St | Renovated Retail Space for Lease

373 Stockton Street, Brooklyn, NY 11206

Shlomi Bagdadi 718.437.6100 sb@tristatecr.com Avi Akiva 718.437.6100 x110 Avi.A@TriStateCR.com




1,500 SF | 373 Stockton St | Renovated Retail Space for Lease

373 Stockton Street, Brooklyn, NY 11206



Executive Summary



OFFERING SUMMARY

Zoning:

Lease Rate:Call: 718-437-6100Available SF:1,500 SFBuilding Size:7,815 SFLot Size:3,729 SF

LOCATION OVERVIEW

Located in the Bushwick neighborhood of Brooklyn between Broadway & Lewis Ave near the Myrtle Ave subway station.

Nearest Transit: J & M trains at Myrtle Ave and the B47 & B46 bus lines.

Nearby tenants include Cafe Ezrulie, Wingstop, Dunkin', Shop Fair of Myrtle Ave, drip coffee makers, Popeyes, Starbucks, Planet Fitness, Boost Mobile, Chipotle, SKYTOWN, Rebecca's, and more!

PROPERTY HIGHLIGHTS

- Across from brand-new residential spaces
- Renovated
- · Great signage opportunity

Broker is relying on Landlord or other Landlord-supplied sources for the accuracy of said information and has no knowledge of the accuracy of it. Broker makes no representation and/or warranty, expressed or implied, as to the accuracy of such information.



C4-4L



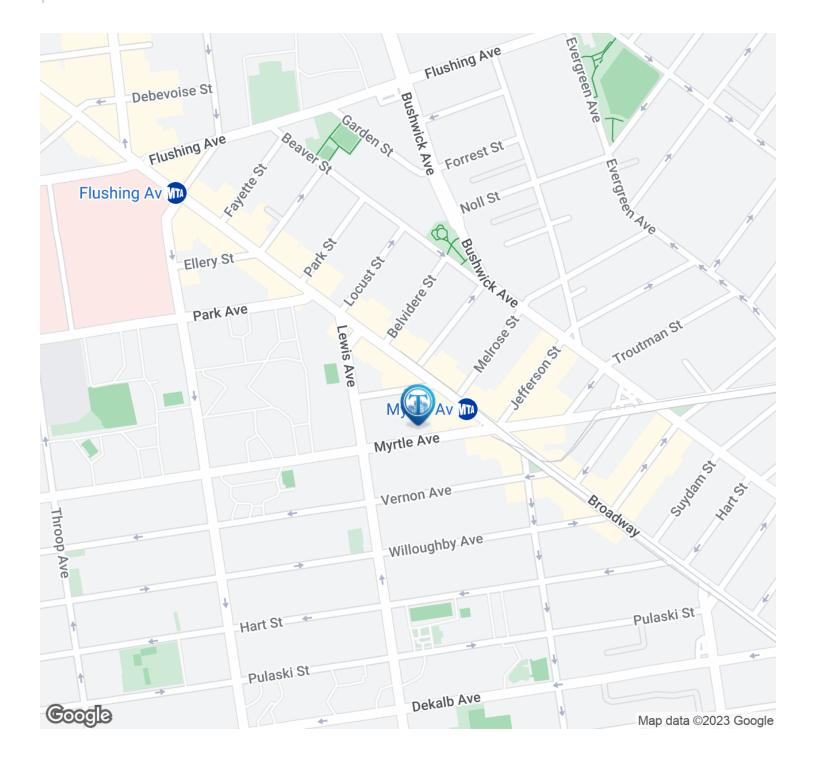
Additional Photo







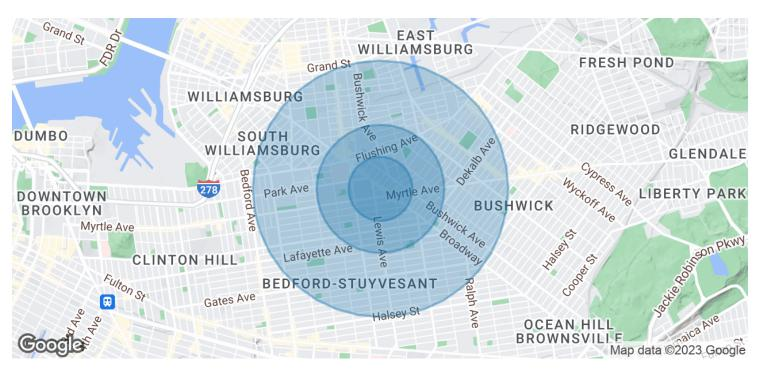
Location Map







Demographics Map & Report



POPULATION	0.25 MILES	0.5 MILES	1 MILE
Total Population	10,966	45,388	182,488
Average Age	34.4	31.8	31.3
Average Age (Male)	31.1	28.4	29.5
Average Age (Female)	36.1	33.5	33.0
HOUSEHOLDS & INCOME	0.25 MILES	0.5 MILES	1 MILE
HOUSEHOLDS & INCOME Total Households	0.25 MILES 4,524	0.5 MILES 18,620	1 MILE 73,448
Total Households	4,524	18,620	73,448

^{*} Demographic data derived from 2020 ACS - US Census





Retailer Map

