

FOR LEASE | RETAIL SPACE 1,200 SF | 164 Stanton St | Turn-Key Nail Salon for Lease

164 Stanton St, New York, NY 10002

Shlomi Bagdadi 718.437.6100 sb@tristatecr.com Chandler Slate 718.437.6100 x108 ChandlerS@TriStateCR.com



164 Stanton St, New York, NY 10002



Executive Summary



OFFERING SUMMARY

Lease Rate: Call: 718-437-6100

Available SF: 1,200 SF

Lot Size: 1,875 SF

Zoning: R7A

LOCATION OVERVIEW

Located in the Lower East Side neighborhood of Manhattan between Suffolk St & Clinton St near the Delancey St - Essex St subway station.

Nearest Transit: J, F, & M trains at Delancey St - Essex St and the M21 & M9 bus lines.

Nearby tenants include Supermoon Bakehouse, Verlaine, Beauty & Essex, Donnybrook, Koneko, Clinton St. Baking Company, The Mayfly, Only NY, Dunkin', Pianos, and more!

PROPERTY HIGHLIGHTS


- Turn-key nail salon
- All equipment is in place including the air filtration system, 6 pedicure stations, and 2 waxing rooms
- Ownership is open to other uses including coffee shops, pastry shops, barbershops and salons, dog grooming, tattoo shops, art galleries, and boutiques
- 9ft 2in ceilings
- 200 AMPs electric
- FIOS internet available
- Heavy cooking is not permitted




164 Stanton St, New York, NY 10002



Additional Photos









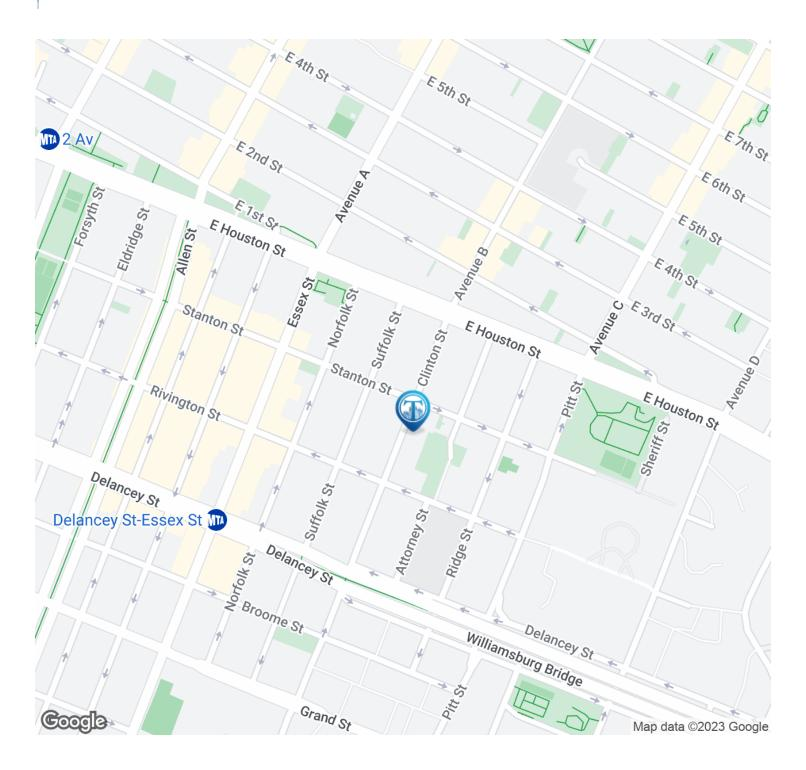




164 Stanton St, New York, NY 10002



Location Map

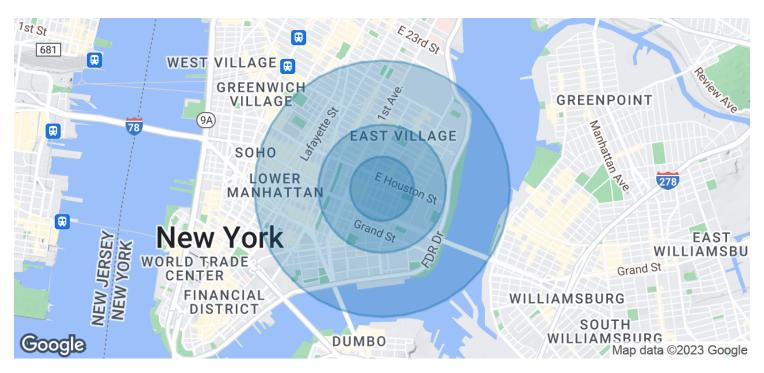




164 Stanton St, New York, NY 10002



Demographics Map & Report



POPULATION	0.25 MILES	0.5 MILES	1 MILE
Total Population	17,008	70,504	212,972
Average Age	35.8	41.0	39.7
Average Age (Male)	33.8	39.5	38.0
Average Age (Female)	39.0	42.3	41.4
HOUSEHOLDS & INCOME	0.25 MILES	0.5 MILES	1 MILE
Total Households	9,451	37,611	110,915
# of Persons per HH	1.8	1.9	1.9
Average HH Income	\$84,785	\$89,804	\$110,256

^{*} Demographic data derived from 2020 ACS - US Census



164 Stanton St, New York, NY 10002



Retailer Map



