# .80 ACRE PARCEL | ZONED M-2 INDUSTRIAL IN WARREN INDUSTRIAL CORRIDOR

VACANT LAND ON BUNERT RD WARREN, MI 48089



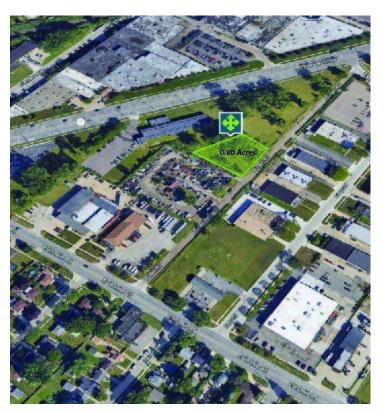
- .80 Acre Parcel
- Zoned M-2 Industrial
- 500' of Frontage on Bunert Rd

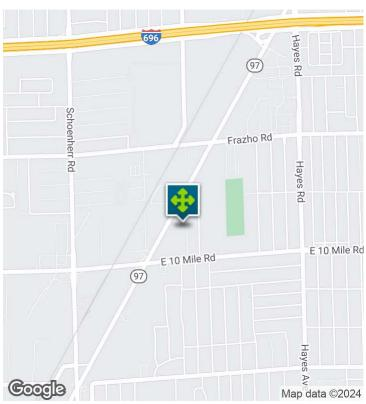
• Industrial uses or Storage yard potential



26555 Evergreen Road, Suite 1500 Southfield, MI 48076 248.358.0100 pacommercial.com

### **EXECUTIVE SUMMARY**





#### **OFFERING SUMMARY**

Lot Size:	0.8 Acres
Price / Acre:	\$187,500
Zoning:	M-2 Industrial
Market:	Detroit
Submarket:	Groesbeck South

#### **PROPERTY OVERVIEW**

.80 acre parcel, Zoned industrial M-2 in Warren industrial corridor. 500' frontage on Bunert Rd, topography is flat with trees and shrubs. Located next to an outside storage yard. Fantastic location on Groesbeck Hwy, just north of 10 Mile Rd and close to I-696 & I-94. Ideal for industrial, manufacturing, storage, warehousing, logistics, and wholesale. Taxes are \$2,766.26

#### **LOCATION OVERVIEW**

Located on the north side of 10 Mile Rd, just east of Groesbeck Rd. Central location in Warren industrial corridor with quick access to I-696.

#### **PROPERTY HIGHLIGHTS**

- .80 Acre Parcel
- Zoned M-2 Industrial
- 500' of Frontage on Bunert Rd
- Industrial uses or Storage yard potential

#### VACANT LAND ON BUNERT RD, WARREN, MI 48089 // FOR SALE

## PROPERTY DETAILS

Sale Price	\$150,000

#### **LOCATION INFORMATION**

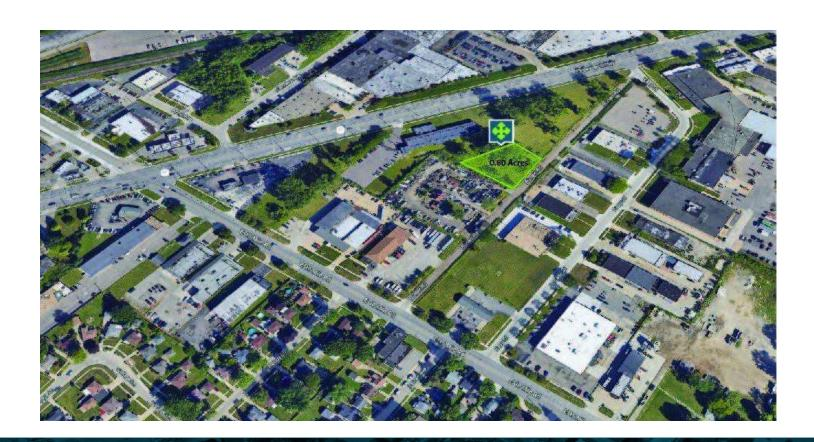
Building Name	Vacant Land on Bunert Rd		
Street Address	Vacant Land on Bunert Rd		
City, State, Zip	Warren, MI 48089		
County	Macomb		
Market	Detroit		
Sub-market	Groesbeck South		
Cross-Streets	10 Mile Rd & Bunert Rd		

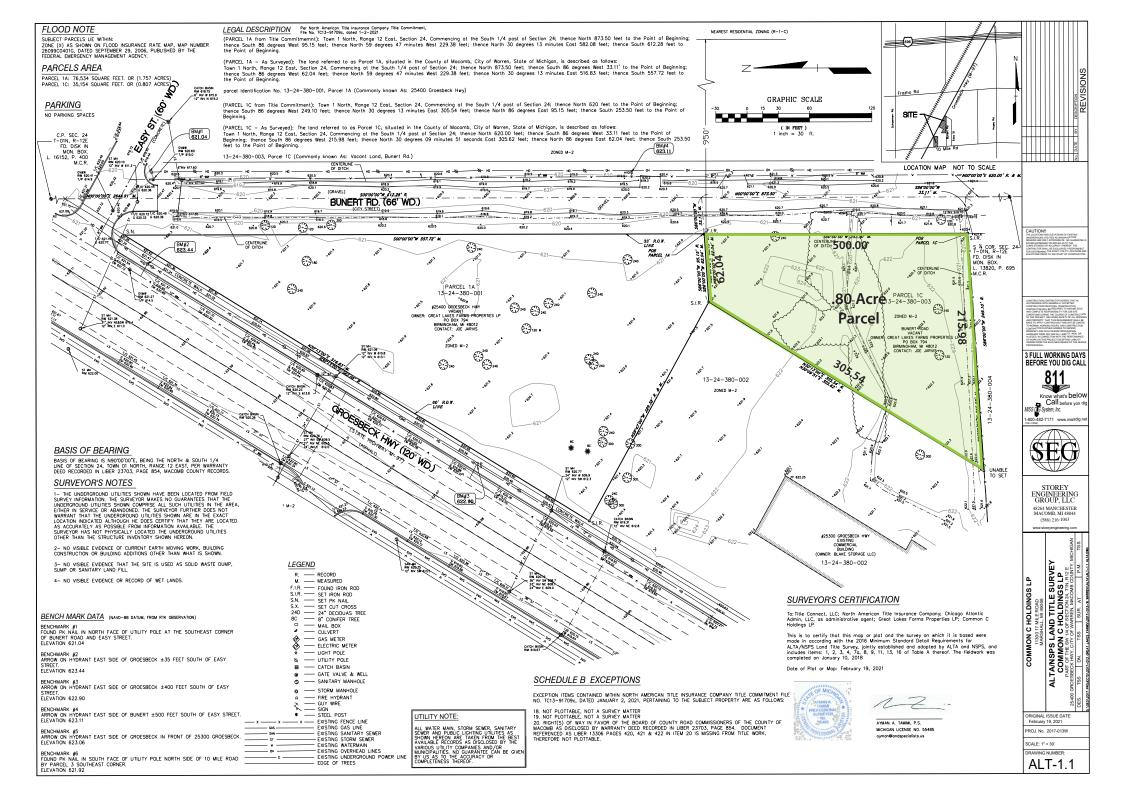
#### **BUILDING INFORMATION**

|--|

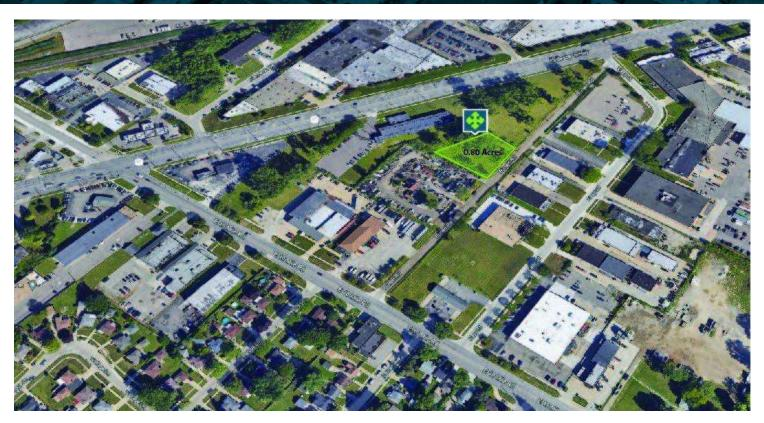
#### PROPERTY INFORMATION

Property Type	Land
Property Subtype	Industrial
Zoning	M-2 Industrial
Lot Size	0.8 Acres
APN#	13-24-380-003
Lot Frontage	500 ft
Lot Depth	215.95 ft





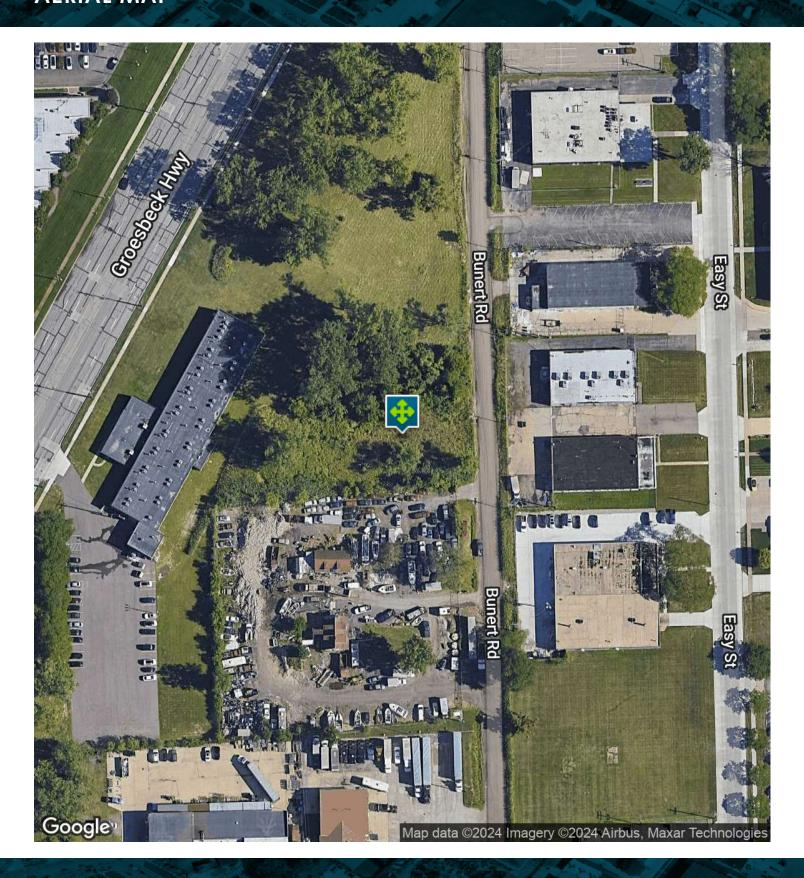
## ADDITIONAL PHOTOS





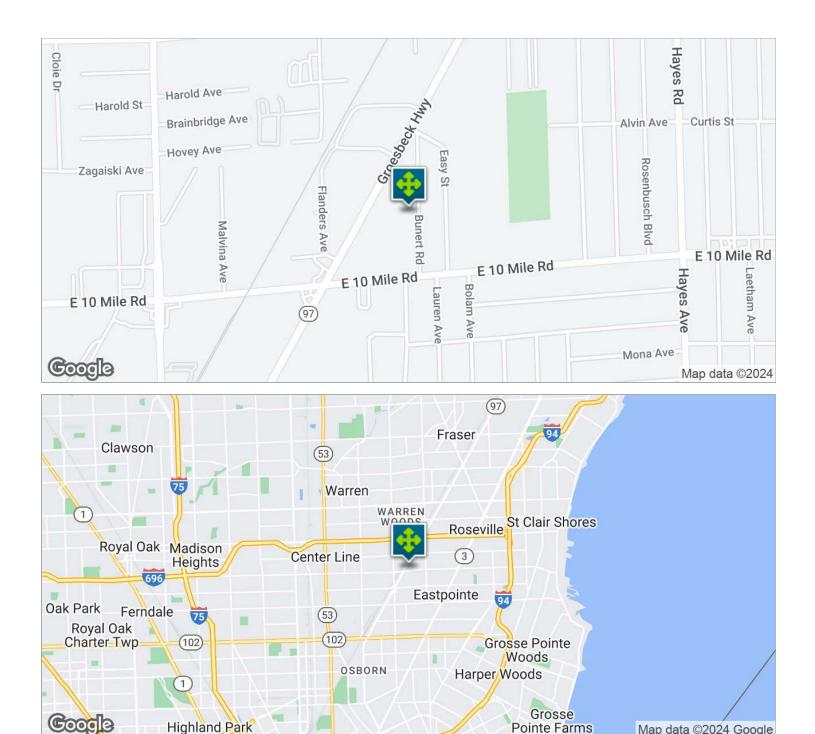


## AERIAL MAP





### VACANT LAND ON BUNERT RD, WARREN, MI 48089 // FOR SALE **LOCATION MAPS**

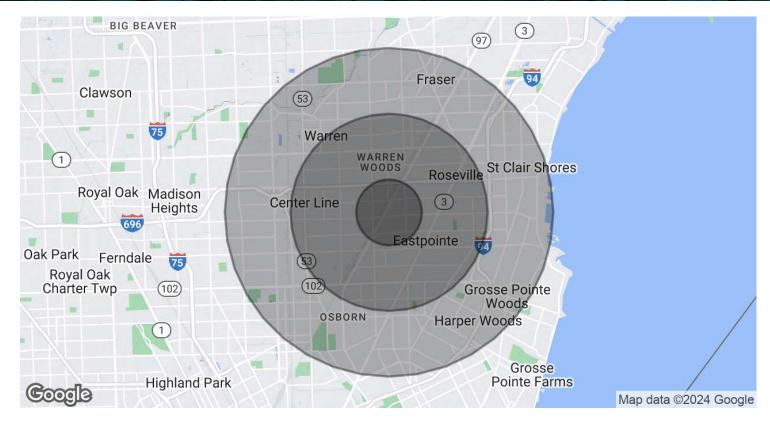




Map data ©2024 Google

#### VACANT LAND ON BUNERT RD, WARREN, MI 48089 // FOR SALE

## **DEMOGRAPHICS MAP & REPORT**




POPULATION	1 MILE	3 MILES	5 MILES
Total Population	12,739	142,606	360,124
Average Age	38.8	37.8	38.4
Average Age (Male)	37.8	36.5	36.7
Average Age (Female)	38.9	39.5	40.4
HOUSEHOLDS & INCOME	1 MILE	3 MILES	5 MILES
Total Households	5,411	63,157	164,857
# of Persons per HH	2.4	2.3	2.2
Average HH Income	\$58,591	\$55,435	\$55,415
Average House Value	\$91,847	\$94,796	\$108,980

2020 American Community Survey (ACS)



## **CONTACT US**



#### FOR MORE INFORMATION, PLEASE CONTACT:



John T. Arthurs
PRINCIPAL
D: 248.663.0506
C: 248.563.3225
johna@pacommercial.com

#### P.A. Commercial

26555 Evergreen Road, Suite 1500 Southfield, MI 48076

**P:** 248.358.0100 **F:** 248.358.5300

pacommercial.com

#### Follow Us!





