

FOR SALE

601 Atlantic Ave

Fort Pierce, FL 34950

PROPERTY OVERVIEW

Two story 22,606 sf CBS construction office building, situated on 1.057 acres. Most recent use was for back office. The building was built in 1965 and renovated in 2007. The property has 58 parking spaces. C-3 Zoning District allows a wide array of uses, including professional offices, mixed use development, medical offices, Religious institutions, government, health services, and retail/restaurant /entertainment. Uses in the immediate neighborhood include various non-profit, government and private sector uses.

LOCATION OVERVIEW

Situated on Atlantic Ave and S 6th St, with the building fronting Atlantic Ave. Located just outside the Downtown Fort Pierce area.

OFFERING SUMMARY

Building Size: 22,606 SF Land Size: 1.057 Acres

PROPERTY VIDEO

SALE PRICE \$2,650,000



JEFFREY D.
CHAMBERLIN
PRESIDENT/BROKER, CCIM,
SIOR
Mobile 772.528.6056
chamberlin@slccommercial.com



JAIME CHAMBERLIN
VICE PRESIDENT, BROKER
Mobile 772.486.3330
jaime@slccommercial.com

772.220.4096 | slccommercial.com





Property Details

601 ATLANTIC AVE

FOR SALE

SALE PRICE \$2,650,000

Building Information

Building Size 22,606 SF
Year Built 1965
Number Of Floors 2
Number Of Buildings 1

Location Information

Street Address 601 Atlantic Ave
City, State, Zip Fort Pierce, FL 34950
County/Township St Lucie

Zoning / Land Use Details

Zoning C-3 General Commercial

Sale Bullets

- Four Parcels Totaling 1.057 Acres
- Full Service Generator
- 58 Parking Spots
- 1st Floor AC Unit 40 Tons (2020)
- 2nd Floor AC Unit 50 Tons (2020)
- Impact Windows
- 800 Amp 3 Phase 128/208 Power

Property Details

Property Type Office
Property Subtype Office Building
Lot Size 1.057 Acres
APN# 2410-701-0043-000-0
2410-701-0050-000-2
2410-701-0049-000-2
2410-701-0052-000-6

CLICK HERE FOR PERMITTED USES

PROPERTY VIDEO



Additional Photos

601 ATLANTIC AVE





Additional Photos

601 ATLANTIC AVE








Interior Photos

601 ATLANTIC AVE








Interior Photos

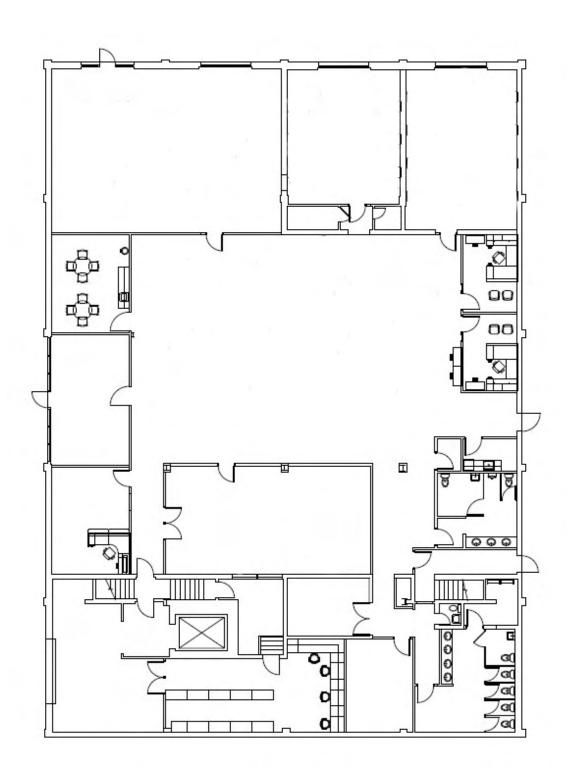
601 ATLANTIC AVE







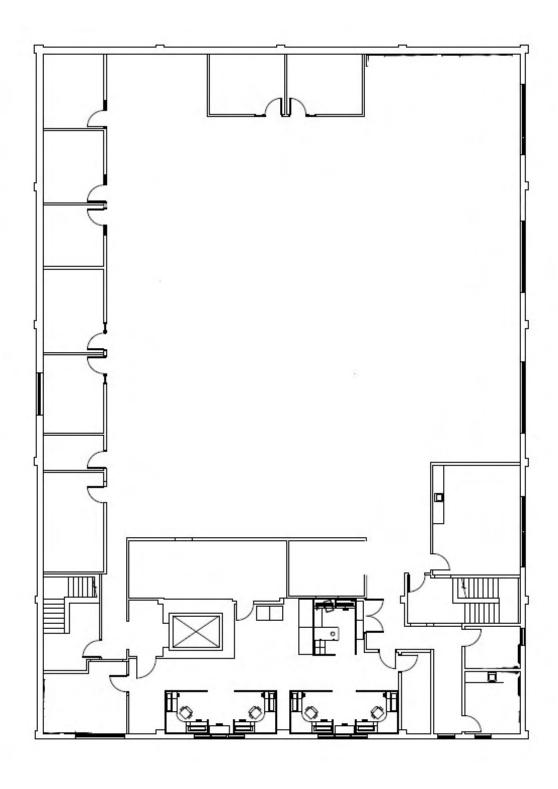
601 ATLANTIC AVE







601 ATLANTIC AVE





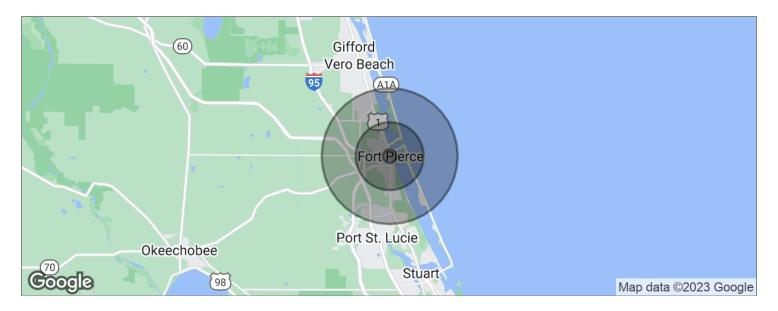


Map 601 ATLANTIC AVE



Demographics Map

601 ATLANTIC AVE



POPULATION	1 MILE	5 MILES	10 MILES
Total population	6,727	64,569	169,332
Median age	37.2	40.7	46.0
Median age (Male)	33.2	38.7	44.3
Median age (Female)	38.3	43.6	47.9
HOUSEHOLDS & INCOME	1 MILE	5 MILES	10 MILES
HOUSEHOLDS & INCOME Total households	1 MILE 2,805	5 MILES 30,546	10 MILES 77,427
Total households	2,805	30,546	77,427

 $^{^{\}ast}$ Demographic data derived from 2020 ACS - US Census



FOR SALE

Disclaimer 601 ATLANTIC AVE

This presentation package has been prepared by the company representing the property for informational purposes only and does not purport to contain all information necessary to reach a purchase decision.

The information herein has been given by the Owner or other sources believed to be reliable, but it has not necessarily been independently verified by the Company representing the property and neither its accuracy nor its completeness is guaranteed.

This information is subject to errors, omissions, changes, prior sale or withdrawal without notice by the Company representing the property and does not constitute a recommendation, endorsement or advice as to the value for the purchase of any property. Each prospective lessee or purchaser is to rely upon his/her own investigation, evaluation and judgment as to the advisability of leasing or purchasing the property.

Furthermore, any financial information and calculations presented in this analysis are believed to be accurate, but are not guaranteed and are intended for the purposes of projection and analysis only. The user of this financial information contained herein should consult a tax specialist concerning his/her particular circumstances before making any investment.

