

For Ground Lease 0.69 Acres | \$5,000.00 per month Zoned B6-P



+/-.69 AC Lot Zoned B6-P

2097 Harrodsburg Rd Lexington, Kentucky 40504

Property Highlights

- +/-.69 AC lot with existing +/-528 SF freestanding building
- Located on Harrodsburg Road adjacent to Staples and Home Depot
- Area retailers include Chick-Fil-A, Burger King, McDonald's, Raising Canes, Walgreens and more
- Close proximity to University of Kentucky campus, Saint Joseph Hospital, New Circle Road and downtown
- Excellent exposure with over 32,010 VPD on Harrodsburg Road
- Zoned B6-P, Commercial Center (https://bit.ly/B6-PZoning)
- Permitted uses include restaurants, many retail and office uses, self-serve car wash, convenience store and more
- Rental Rate: \$5,000/month NNN

SpaceRateSizeLot\$5,000 per month0.69 Acres

For More Information

Al Isaac

President O: 859 422 4400 alisaac@naiisaac.com | KY #223721

NO WARRANTY OR REPRESENTATION, EXPRESS OR IMPLIED, IS MADE AS TO THE ACCURACY OF THE NFORMATION CONTAINED HEREIN, AND THE SAME IS SUBMITTED SUBJECT TO ERRORS, OMISSIONS, CHANGE OF PRICE, RENTAL OR OTHER CONDITIONS, PRIOR SALE, LEASE OR FINANCING, OR WITHDRAWAL WITHOUT NOTICE, AND OF ANY SPECIAL LISTING CONDITIONS IMPOSED BY OUR PRINCIPALS NO WARRANTIES OR REPRESENTATIONS ARE MADE AS TO THE CONDITION OF THE PROPERTY OR ANY HAZARDS CONTAINED THEREIN ARE ANY TO BE IMPLIED.



For Ground Lease 0.69 Acres | \$5,000.00 per month Zoned B6-P




NO WARRANTY OR REPRESENTATION, EXPRESS OR IMPLIED, IS MADE AS TO THE ACCURACY OF THE INFORMATION CONTAINED HEREIN, AND THE SAME IS SUBMITTED SUBJECT TO ERRORS, OMISSIONS, CHANGE OF PRICE, RENTAL OR OTHER CONDITIONS, PRIOR SALE, LEASE OR FINANCING, OR WITHDRAWAL WITHOUT NOTICE. AND OF ANY SPECIAL LISTING CONDITIONS IMPOSED BY OUR PRINCIPALS NO WARRANTIES OR REPRESENTATIONS ARE MADE AS TO THE CONDITION OF THE PROPERTY OR ANY HAZARDS CONTAINED THEREIN ARE ANY TO BE IMPLIED.



For Ground Lease

0.69 Acres | \$5,000.00 per month Existing Freestanding Building





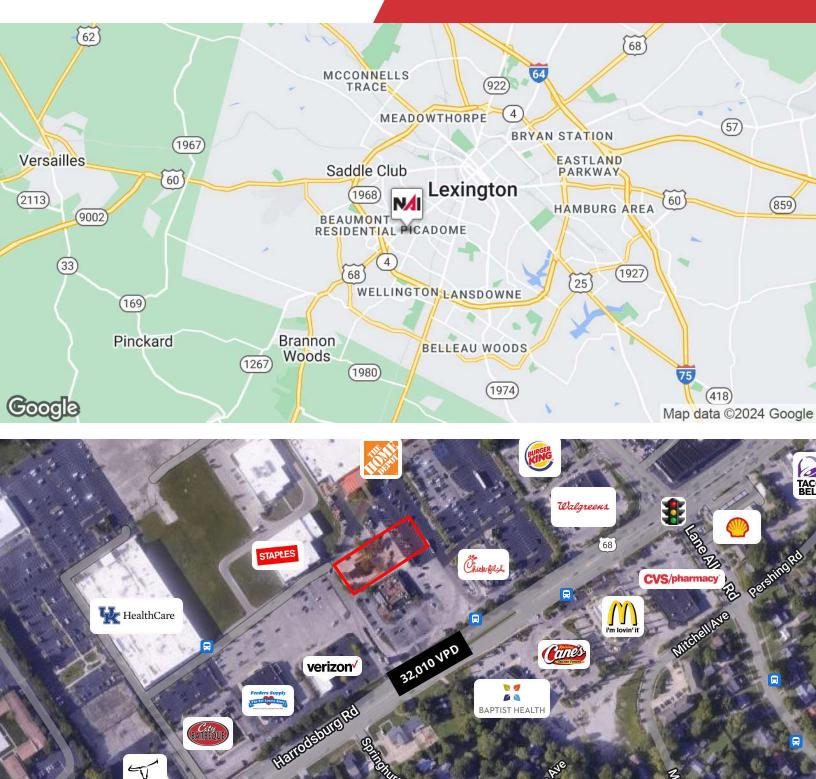


NO WARRANTY OR REPRESENTATION, EXPRESS OR IMPLIED, IS MADE AS TO THE ACCURACY OF THE INFORMATION CONTAINED HEREIN, AND THE SAME IS SUBMITTED SUBJECT TO ERRORS, OMISSIONS, CHANGE OF PRICE, RENTAL OR OTHER CONDITIONS, PRIOR SALE, LEASE OR FINANCING, OR WITHDRAWAL WITHOUT NOTICE, AND OF ANY SPECIAL LISTING CONDITIONS IMPOSED BY OUR PRINCIPALS NO WARRANTIES OR REPRESENTATIONS ARE MADE AS TO THE CONDITION OF THE PROPERTY OR ANY HAZARDS CONTAINED THEREIN ARE ANY TO BE IMPLIED.



For Ground Lease

0.69 Acres | \$5,000.00 per month Zoned B6-P



Survey, USDA/FPAC/GEO

Map data ©2023 Imagery ©2023 CNES / Airbus, Maxar Technologies, U.S. Geological

TSUD

VARRANTY OR REPRESENTATION, EXPRESS OR IMPLIED, IS MADE AS TO THE MATION CONTAINED HEREIN, AND THE SAME IS SUBMITTED SUBJECT TO ERRORS, OW E, RENTAL OR OTHER CONDITIONS, PRIOR SALE, LEASE OR FINANCING, OR WITHDRAW AND CONTRACT AND CONDITIONS, PRIOR SALE, LEASE OR FINANCING, OR WITHDRAW ACCURACY AND OF ANY SPECIAL LISTING CONDITIONS IMPOSED BY OUR PRINCIPALS NO WARRANTIES OR REPRESENTATIONS ARE MADE AS TO THE CONDITION OF THE PROPERTY OR ANY HAZARDS CONTAINED THEREIN ARE ANY TO BE IMPLIED.

City

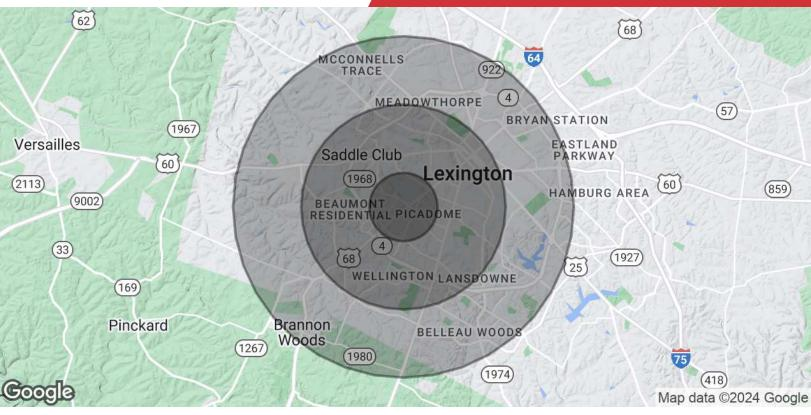
LONGHOR

Google



For Ground Lease

0.69 Acres | \$5,000.00 per month Zoned B6-P



Population Total Population	1 Mile	3 Miles	5 Miles
Average Age	38.9	35.8	36.1
Average Age (Male)	39.3	35.3	34.6
Average Age (Female)	40.3	36.7	37.9
Households & Income	1 Mile	3 Miles	5 Miles
Households & Income Total Households	1 Mile 5,621	3 Miles 40,026	5 Miles 96,845
Total Households	5,621	40,026	96,845

* Demographic data derived from 2023 STDB

NO WARRANTY OR REPRESENTATION, EXPRESS OR IMPLIED, IS MADE AS TO THE ACCURACY OF THE INFORMATION CONTAINED HEREIN, AND THE SAME IS SUBMITTED SUBJECT TO ERRORS, OMISSIONS, CHANGE OF PRICE, RENTAL OR OTHER CONDITIONS, PRIOR SALE, LEASE OR FINANCING, OR WITHOTROWAU WITHOUT NOTICE. AND OF ANY SPECIAL LISTING CONDITIONS IMPOSED BY OUR PRINCIPALS NO WARRANTIES OR REPRESENTATIONS ARE MADE AS TO THE CONDITION OF THE PROPERTY OR ANY HAZARDS CONTAINED THEREIN ARE ANY TO BE IMPLIED.