

STANDALONE BANK WITH DRIVE THRU FRONTING SHERWOOD FOREST BLVD

2927 S SHERWOOD FOREST BLVD BATON ROUGE, LA 70816



SALE: CONTACT BROKER LEASE: \$12/SF (NNN) ±3,089 SF

Screat visibility at S Sherwood Forest and Bricksome Ave – ±20,456 Daily Traffic

- > 4 Drive-thru lanes
- > Ample parking and multiple access points
- > ±0.5 Mile south of I-12

CONTACT:

JACOB LOVELAND WILL CHADWICK, MBA 225.460.0877 225.368.7667

OFFERING SUMMARY

🛤 ELIFIN

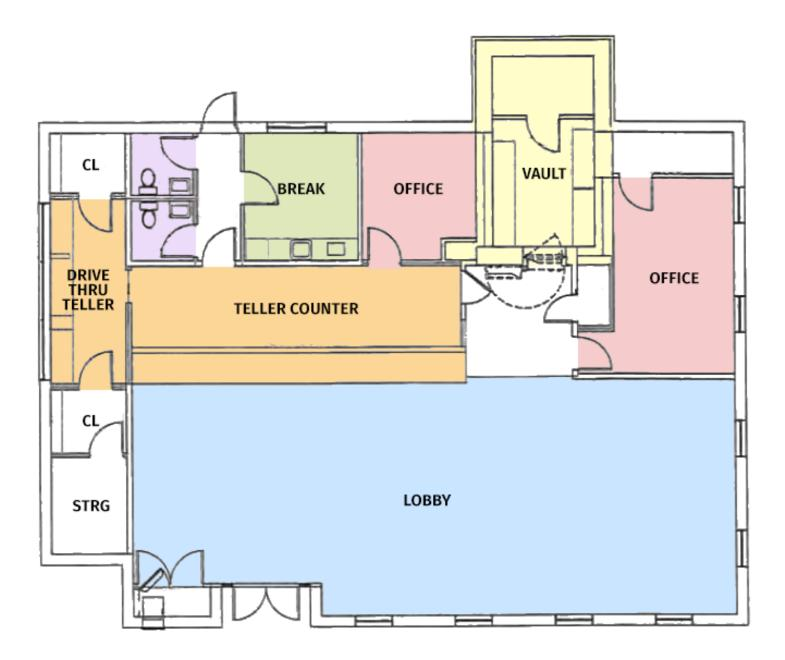


PROPERTY SUMMARY

- Now available for sale or lease, 2927 S Sherwood Forest Blvd features a ±3,089 SF standalone building, formerly utilized as a bank.
- The property enjoys great visibility on the corner of S Sherwood Forest and Bricksome Ave (±20,456 Daily Traffic).
- There are two different access points one fronting S Sherwood Forest Blvd and one fronting Bricksome Ave.
- > Property is located just ±0.5 mile south of I-12 at S Sherwood Forest.
- S Sherwood Forest is a retail-dense corridor with everything that you could need. Enjoy easy access to restaurants, grocers, convenience stores, coffee, office supplies, gas stations, and more.

🛤 ELIFIN 🗾

FLOORPLAN



🛤 ELIFIN 📃

INTERIOR PHOTOS













CONTACT: JACOB LOVELAND 225.460.0877

WILL CHADWICK, MBA 225.368.7667

🛤 ELIFIN 🗾

EXTERIOR PHOTOS




CONTACT: JACOB LOVELAND WILL CHADWICK, MBA 225.460.0877 225.368.7667



🛤 ELIFIN 📃

AERIAL PHOTOS



CONTACT: JACOB LOVELAND WILL CHADWICK, MBA 225.460.0877 225.368.7667

Section Section 1997

PROPERTY INFORMATION



LOCATION INFORMATION

Street Address	2927 S Sherwood Forest Blvd
City, State, Zip	Baton Rouge, LA 70816
County	East Baton Rouge
Market	LA - Baton Rouge
Cross-Streets	Sherwood Forest Blvd / Bricksome Ave
Side Of The Street	Northeast
Off-Street Parking	Yes
Road Type	Paved
Nearest Highway	I-12
Nearest Airport	Baton Rouge Metro



PROPERTY INFORMATION

Property Type	Office / Retail (Formerly utilized as a bank)
Zoning	LC2 – Light Commercial Two
Lot Size	±1.02 Acres
APN #	3136337, 3136329
Lot Frontage	±195 ft
Lot Depth	±308 ft
Corner Property	Yes
Traffic Count	±20,456

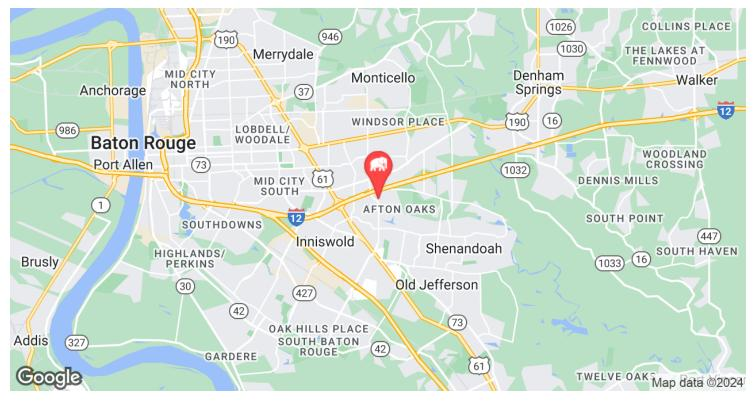
BUILDING INFORMATION

Building Size	±3,089 SF
Tenancy	Single
Number Of Floors	1
Parking Type	Surface
Free Standing	Yes
Number Of Buildings	1

225.460.0877



LOCATION MAP





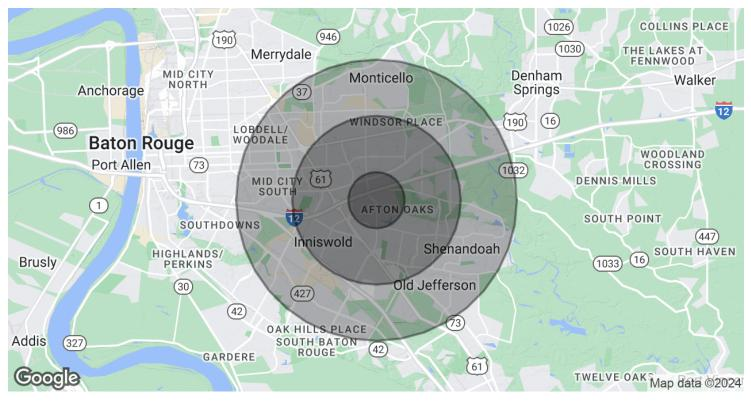
CONTACT:

JACOB LOVELAND W 225.460.0877 2

WILL CHADWICK, MBA 225.368.7667



DEMOGRAPHICS MAP & REPORT



POPULATION	1 MILE	3 MILES	5 MILES
Total Population	12,431	87,729	178,515
Average Age	34.8	37.0	37.7
Average Age (Male)	29.7	34.3	35.5
Average Age (Female)	36.6	38.8	39.4
HOUSEHOLDS & INCOME	1 MILE	3 MILES	5 MILES
HOUSEHOLDS & INCOME Total Households	1 MILE 5,980	3 MILES 38,511	5 MILES 80,005
Total Households	5,980	38,511	80,005
Total Households # of Persons per HH	5,980 2.1	38,511 2.3	80,005