

LAND FOR SALE \$680,000 (\$19,825.07/ACRE)

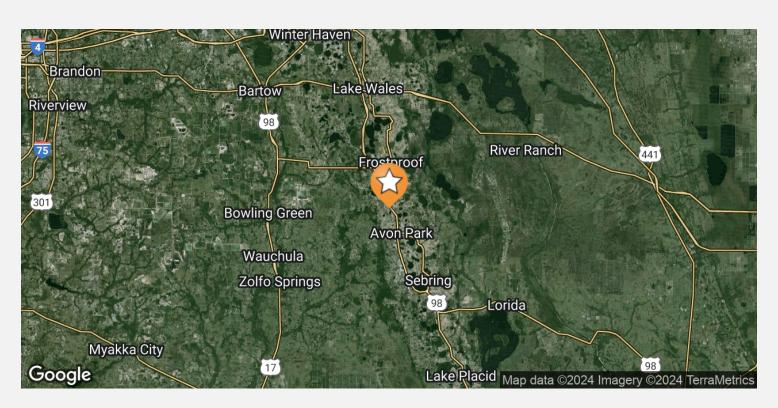
LAKE ADELAIDE FUTURE DEVELOPMENT SITE AND CITRUS GROVE

2982 NORTH BOWDEN ROAD, AVON PARK, FL 33825





Executive Summary 2



OFFERING SUMMARY

Listing Price

Acres	34.3 Acres
\$/Acre	\$19,825
County	Highlands
Zoning	AG
Utilities	12" Well
Soils	95% Tavares sand with 4% Placid fine sand
Parcel IDs	C05332802002300000
Coordinates	27.6464751, -81.5349474
RE Taxes	\$649.09

\$680,000

PROPERTY OVERVIEW

34.3 acre future Lakefront development site with 750' on Lake Adelaide at Avon Park, FL. Current use is a young and mature early and valencia grove. 12" diesel powered well and low volume irrigation system. Residential development is adjacent on the south side. Retail shopping is less than 5 minute drive.

PROPERTY HIGHLIGHTS

- 750' on Lake Adelaide
- · Adjacent residential development
- Retail shopping less than 5 minute drive
- Central state location to Tampa, Orlando, Sarasota, Fort Myers & West Palm Beach





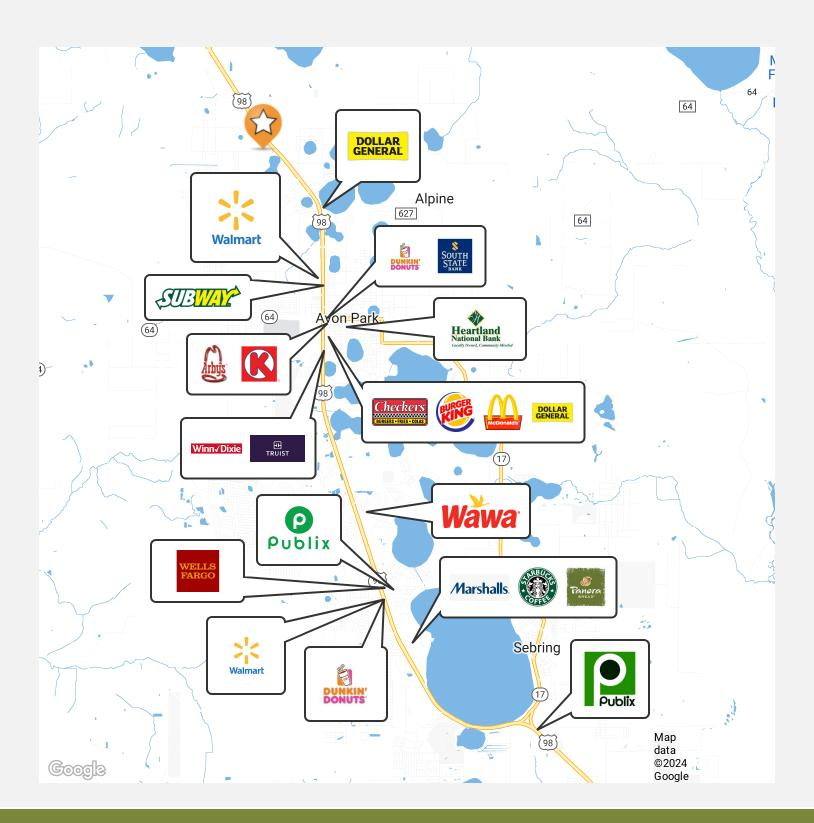
Additional Photos 3







Retailer Map 4







Additional Photos 5



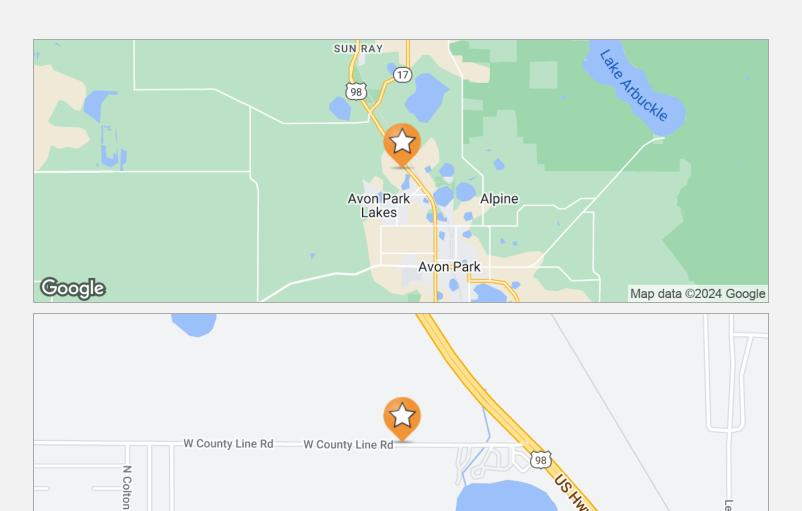








Coordinates: 27.6464751, -81.5349474



DRIVE TIMES

Avon Park 4 minutes Sebring Hospital 8 minutes Lake Wales 20 minutes Sarasota 70 minutes Walt Disney World 90 minutes

Rd

DRIVING DIRECTIONS

From Avon Park US 27 & SR 64, proceed north 4 miles to County Line Rd., left 3/10 mile, left to grove. From Lake Wales, US 27 & SR 60, proceed south 18.5 miles, Right on County Line Rd, then 3/10 mile

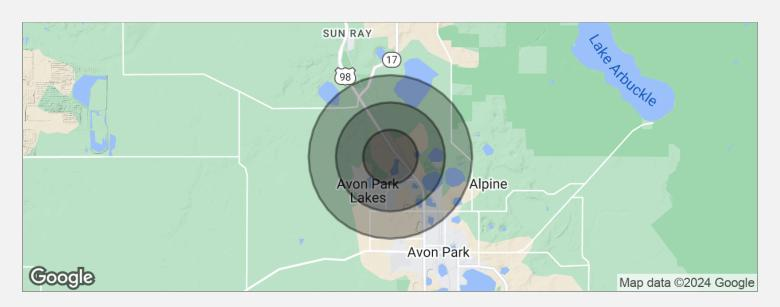


W Sun Pure Rd

Map data ©2024 Google



Demographics Map 7



POPULATION	1 MILE	2 MILES	3 MILES
Total population	2,051	7,064	10,075
Median age	47.9	44.5	41.2
Median age (male)	46.2	41.7	39.2
Median age (Female)	49.6	47.1	43.2
HOUSEHOLDS & INCOME	1 MILE	2 MILES	3 MILES
HOUSEHOLDS & INCOME Total households	1 MILE 851	2 MILES 2,757	3 MILES 3,998
Total households	851	2,757	3,998

^{*} Demographic data derived from 2020 ACS - US Census

