EXECUTIVE SUMMARY





OFFERING SUMMARY

Lease Rate:	\$1,550.00 per month (NNN)	
Building Size:	1,575 SF	
Available SF:	1,575 SF	

PROPERTY OVERVIEW

Just .31 miles from I-85, this 22,000+ S.F. lot has a 1,575 S.F. brick office. Office is ideally suited for a doctors office, therapy office, dental office, or insurance office. Traffic counts on I-85 are high, upwards of 125k. Traffic counts along Forest Avenue are between 6k and 15K daily. This office is located only two blocks from Jackson Hospital. Plenty of parking on Forest Avenue in front of the building. NEW covered patio back entrance. \$1,550 per month, including water. Tenant is to have electricity, gas, liability insurance, and security system. Call Ed Fleming at 334-652-2121 for more information or to schedule your showing.

PROPERTY HIGHLIGHTS

- NEW covered patio back entrance
- Metro Bus Stop at the Corner
- Close to Jackson Hospital
- Court yard needs to REMAIN AVAILABLE for Studio Photography

DEMOGRAPHICS	1 MILE	3 MILES	5 MILES
Total Households	3,964	27,761	56,595
Total Population	11,783	72,663	146,459
Average HH Income	\$41,236	\$54,304	\$52,875

ED FLEMING defleming7@gmail.com

334.652.2121

ADDITIONAL PHOTOS

















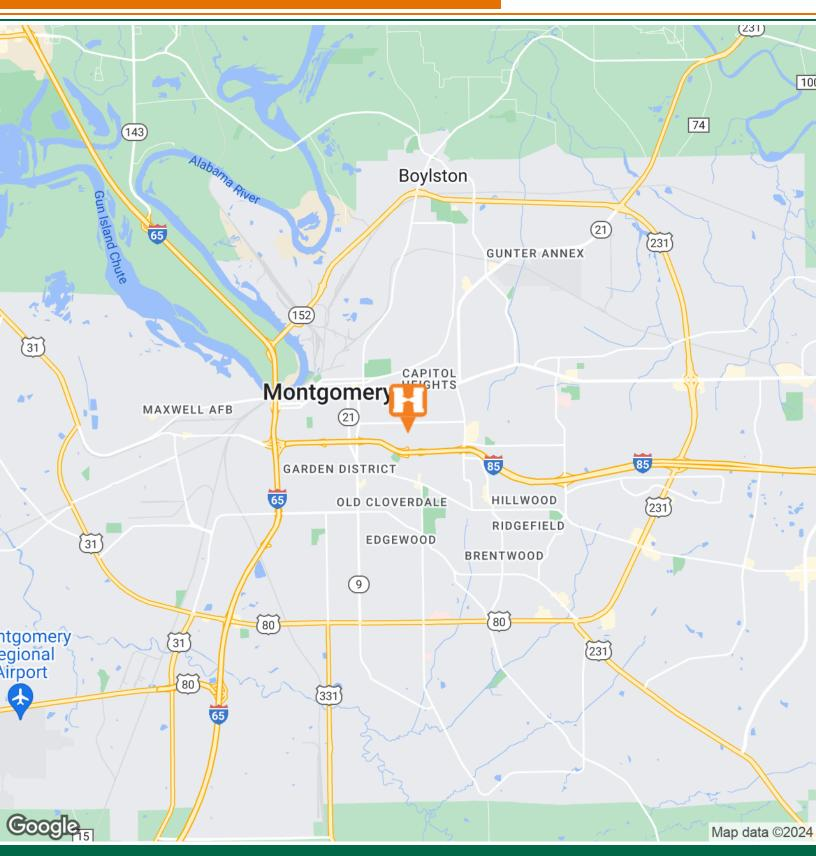




ED FLEMING defleming7@gmail.com 334.652.2121

LOCATION MAP

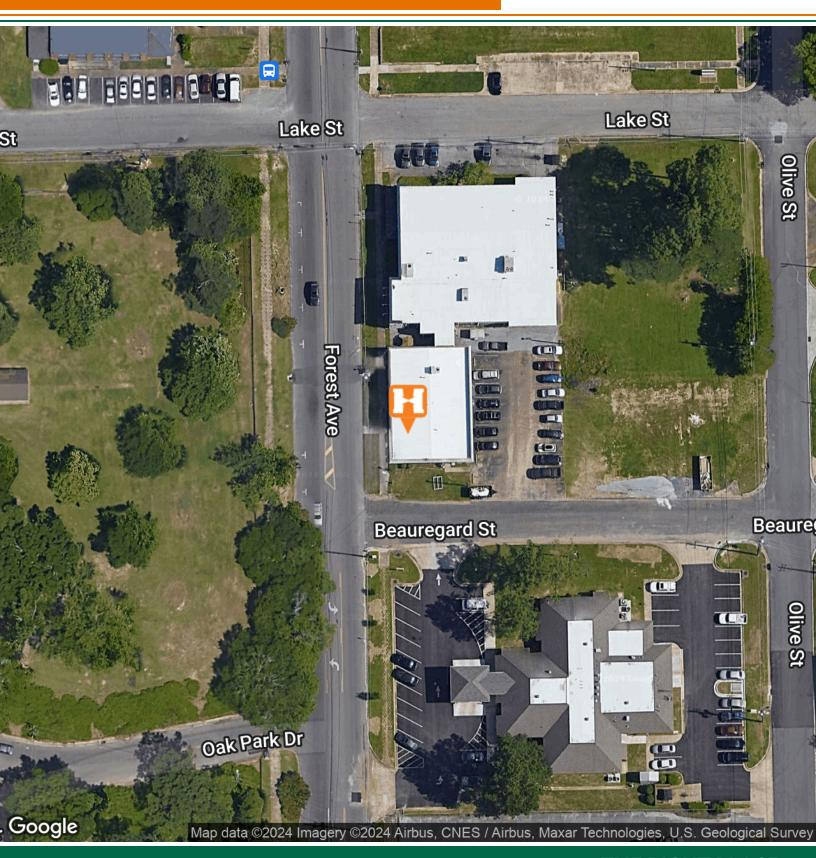




ED FLEMING defleming7@gmail.com 334.652.2121

AERIAL MAP

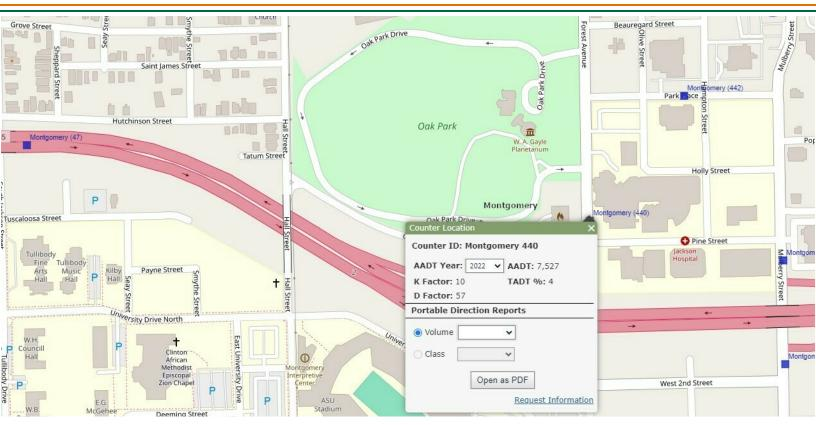


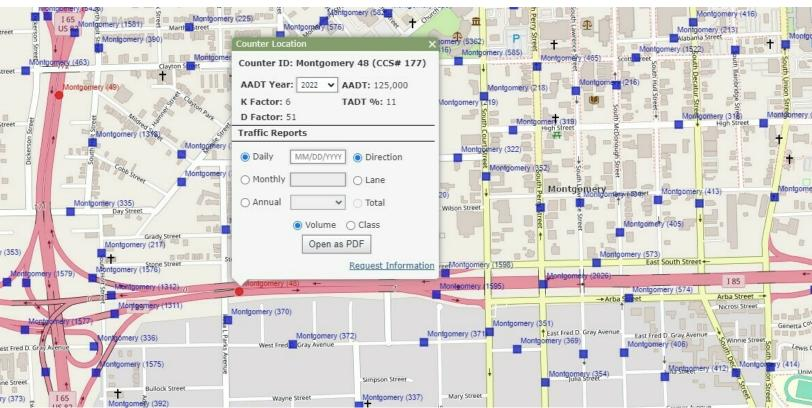


ED FLEMING defleming7@gmail.com 334.652.2121

TRAFFIC DATA



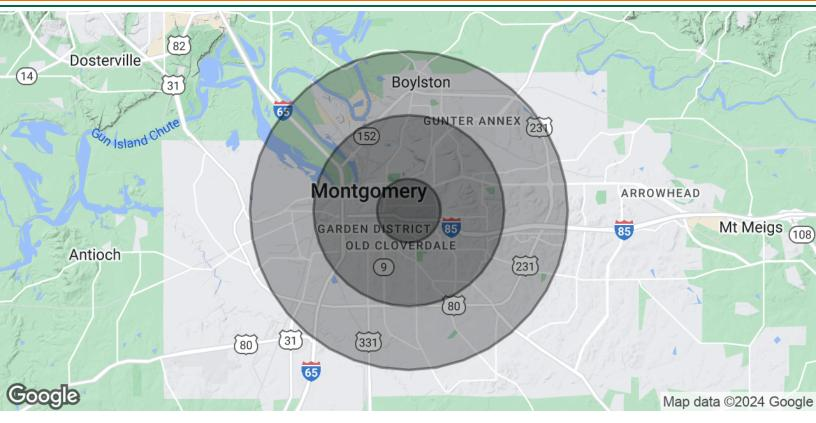




ED FLEMING defleming7@gmail.com 334.652.2121

925 FOREST AVENUE | OFFICE BUILDING FOR LEASE DEMOGRAPHICS MAP & REPORT





POPULATION	1 MILE	3 MILES	5 MILES
Total Population	11,783	72,663	146,459
Average Age	28.2	35.3	35.6
Average Age (Male)	26.5	32.8	32.9
Average Age (Female)	29.9	37.9	37.9
HOUSEHOLDS & INCOME	1 MILE	3 MILES	5 MILES
Total Households	3,964	27,761	56,595
# of Persons per HH	3.0	2.6	2.6
Average HH Income	\$41,236	\$54,304	\$52,875
Average House Value	\$87,484	\$180,620	\$153,754
Average House value	Ç07,404	\$100,020	\$155,75

^{*} Demographic data derived from 2020 ACS - US Census