281 HARTFORD TPKE, VERNON ROCKVILLE, CT 06066





PROPERTY DESCRIPTION

Multiple professional office suites available. 325-3019 sq ft. Highly visible location with great access to Route 30 & 83 and Interstate 84. Located in the heart of Vernon's largest commercial area with access to numerous amenities.

PROPERTY HIGHLIGHTS

- Multiple Office Suites Available
- 325-3019 Sq Ft
- Highly Visible
- Great Access to Route 30 & 83 and 184

OFFERING SUMMARY

Lease Rate:	\$16.00 - 18.00 SF/yr (Gross)
Number of Units:	55
Available SF:	325 - 3,019 SF
Lot Size:	2.29 Acres
Building Size:	43,442 SF

DEMOGRAPHICS	1 MILE	3 MILES	5 MILES
Total Households	2,036	20,255	49,330
Total Population	4,452	45,472	111,215
Average HH Income	\$99,540	\$102,157	\$93,991


CARL BERMAN CCIM, MICP

281 HARTFORD TPKE, VERNON ROCKVILLE, CT 06066







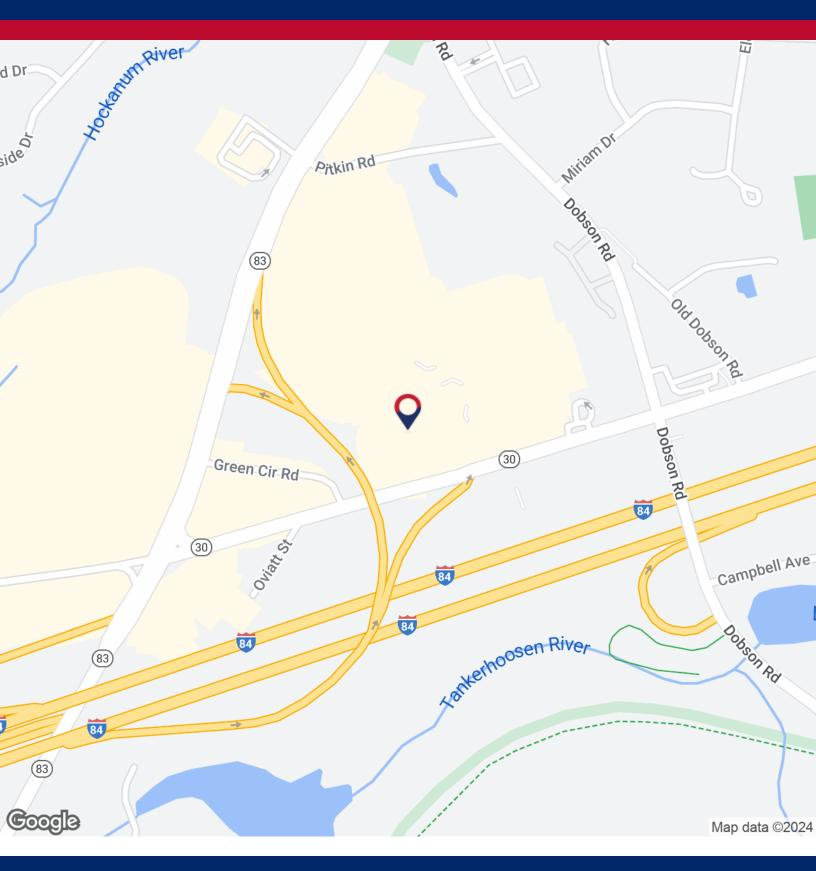




CARL BERMAN CCIM, MICP

281 HARTFORD TPKE, VERNON ROCKVILLE, CT 06066

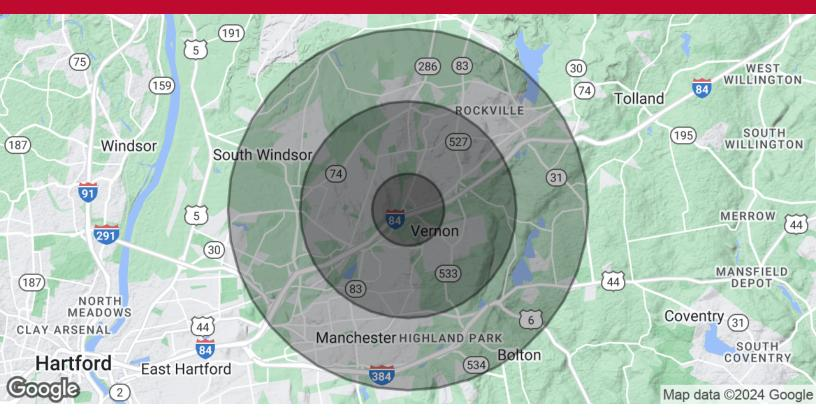




CARL BERMAN CCIM, MICP

281 HARTFORD TPKE, VERNON ROCKVILLE, CT 06066





POPULATION	1 MILE	3 MILES	5 MILES
Total Population	4,452	45,472	111,215
Average Age	45.1	42.4	39.5
Average Age (Male)	41.0	40.8	37.7
Average Age (Female)	49.8	43.6	41.1
HOUSEHOLDS & INCOME	1 MILE	3 MILES	5 MILES
Total Households	2,036	20,255	49,330
# of Persons per HH	2.2	2.2	2.3
Average HH Income	\$99,540	\$102,157	\$93,991
Average House Value	\$215,416	\$216,504	\$200,182

^{*} Demographic data derived from 2020 ACS - US Census

CARL BERMAN CCIM, MICP