110 & 106 RIVER RD, LISBON, CT 06351





PROPERTY DESCRIPTION

5.1 ACRE COMERCIAL DEVELOPMENT SITE LOCATED AT INTERCHANGE OFF I-395 AND CT ROUTE 12 **PYLON SIGNAGE POSSIBLE**

PROPERTY HIGHLIGHTS

- 5.1 ACRES DEVELOPMENT PROPERTY
- VISIBLE TO HIGH TRAFFIC I-395
- PROPERTY LOCATED AT INTERCHANGE (3) GAS STATION NEXT **DOOR**
- NEAR REGIONAL POWER SHOPPING CENTER
- ALL UTILITIES AVAILABLE

OFFERING SUMMARY

Sale Price:			\$1,200,000
Lot Size:			5.1 Acres
DEMOGRAPHICS	1.5 MILES	3 MILES	5.5 MILES
Total Households	1,501	4,699	15,881
Total Population	3,084	10,145	33,015
Average HH Income	\$73,267	\$74,860	\$71,183

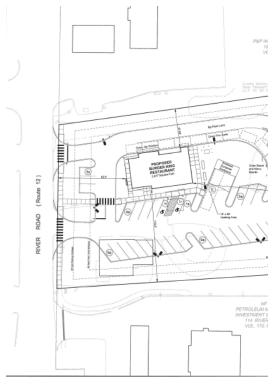
HUGH SCHNIP, MICP Senior Director 877.327.3755 x702 hschnip@elite-cres.com

110 & 106 RIVER RD, LISBON, CT 06351







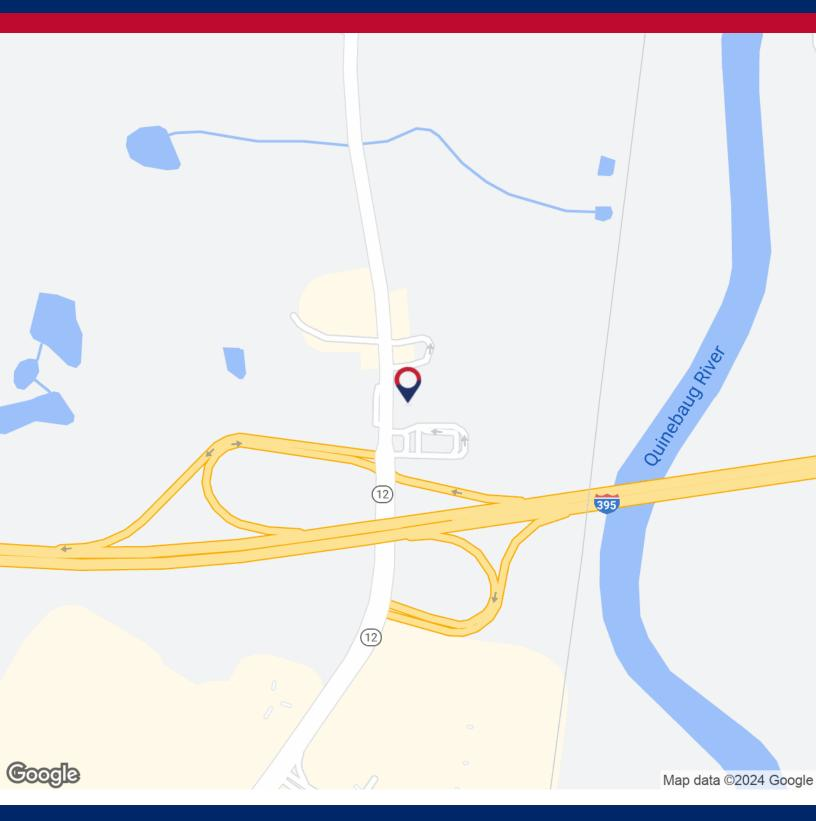




HUGH SCHNIP, MICP Senior Director 877.327.3755 x702 hschnip@elite-cres.com

110 & 106 RIVER RD, LISBON, CT 06351

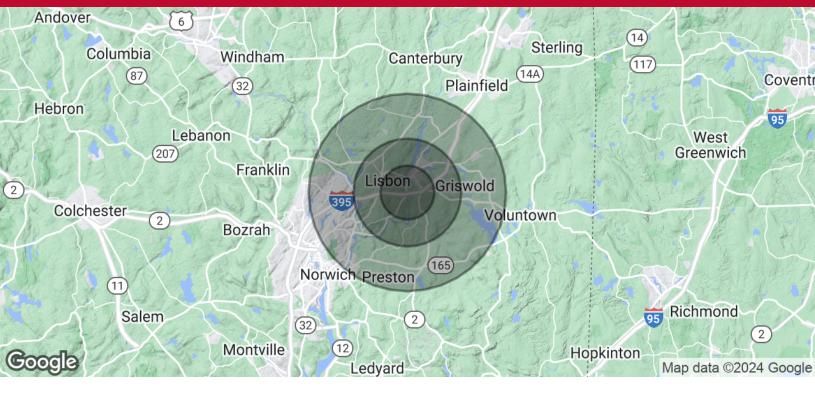




HUGH SCHNIP, MICP Senior Director 877.327.3755 x702 hschnip@elite-cres.com

110 & 106 RIVER RD, LISBON, CT 06351





POPULATION	1.5 MILES	3 MILES	5.5 MILES
Total Population	3,084	10,145	33,015
Average Age	44.0	42.7	43.8
Average Age (Male)	36.9	38.8	42.0
Average Age (Female)	47.4	43.9	44.9
HOUSEHOLDS & INCOME	1.5 MILES	3 MILES	5.5 MILES
Total Households	1,501	4,699	15,881
# of Persons per HH	2.1	2.2	2.1
Average HH Income	\$73,267	\$74,860	\$71,183
Average House Value	\$209,728	\$210,028	\$190,141

^{*} Demographic data derived from 2020 ACS - US Census

HUGH SCHNIP, MICP Senior Director 877.327.3755 x702 hschnip@elite-cres.com