975 HARTFORD PIKE, KILLINGLY, CT 06241





PROPERTY DESCRIPTION

99 ACRES OF RURAL FARM CURRENTLY PA 490 MANY CULTIVATED FIELDS 2400 FEET OF FRONTAGE ALONG ROUTE 101 FARM BUILDINGS WHETSTONE BROOK CROSSES THE PROPERTY

PROPERTY HIGHLIGHTS

- 99 ACRE FARM PA 490
- RURAL DEVELOPMENT ZONE FOR OTHER USES
- 2400 FEET FRONTAGE ON ROUTE 101
- 2100 FEET FRONTAGE ON VALLEY ROAD
- MANY POSSIBILITIES

OFFERING SUMMARY

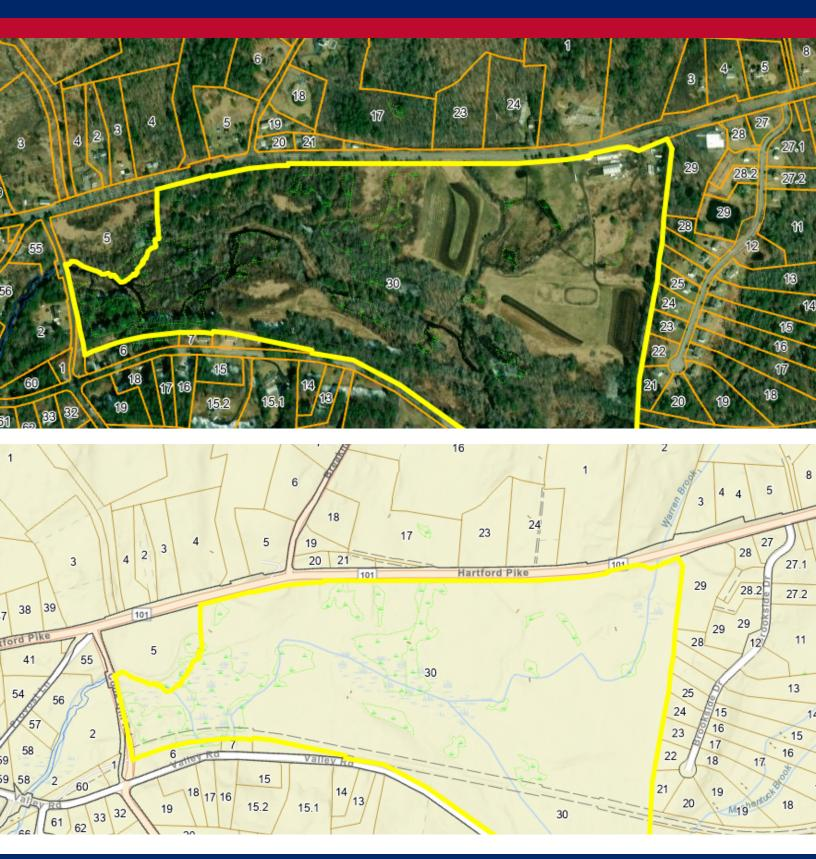
Sale Price:			\$950,000	
Lot Size:		99 Acres		
DEMOGRAPHICS	1 MILE	3 MILES	5 MILES	
Total Households	390	5.772	10.338	
Total Population	996	12,348	23,515	
Average HH Income	\$109,959	\$67,852	\$73,834	

HUGH SCHNIP, MICP

Senior Director 877.327.3755 x702 hschnip@elite-cres.com

975 HARTFORD PIKE, KILLINGLY, CT 06241

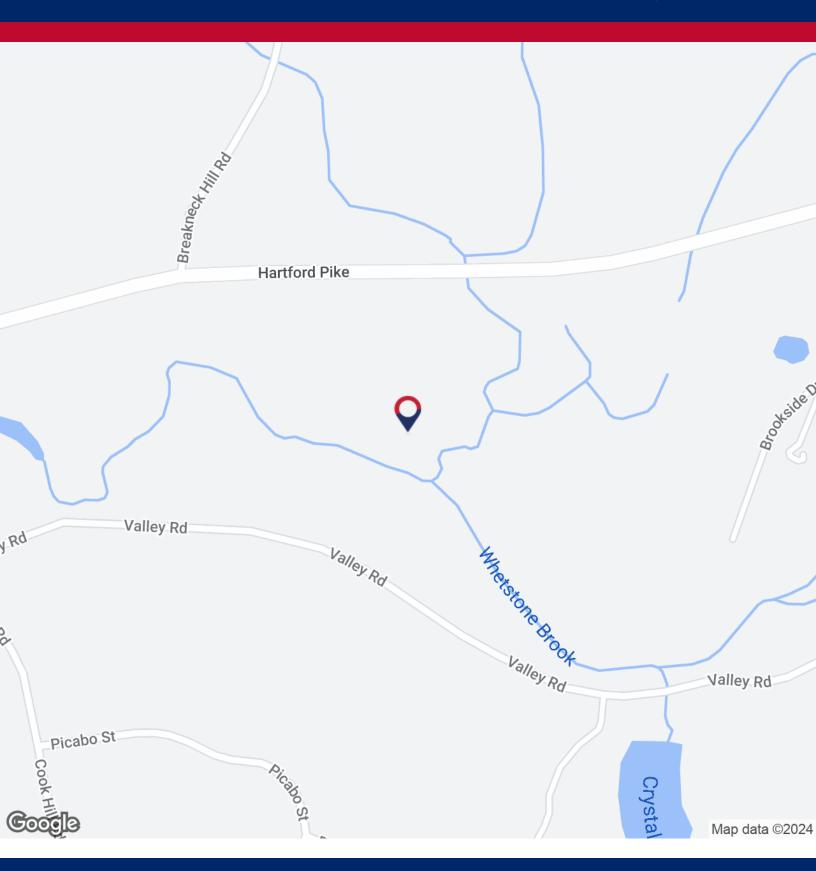




HUGH SCHNIP, MICP Senior Director 877.327.3755 x702 hschnip@elite-cres.com

975 HARTFORD PIKE, KILLINGLY, CT 06241



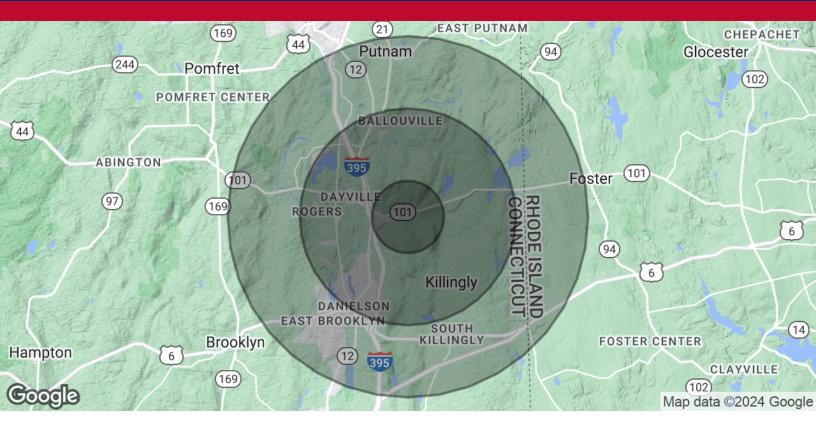


HUGH SCHNIP, MICP

Senior Director 877.327.3755 x702 hschnip@elite-cres.com

975 HARTFORD PIKE, KILLINGLY, CT 06241





POPULATION	1 MILE	3 MILES	5 MILES
Total Population	996	12,348	23,515
Average Age	43.1	41.3	43.0
Average Age (Male)	42.9	39.6	41.1
Average Age (Female)	42.1	42.7	44.9
HOUSEHOLDS & INCOME	1 MILE	3 MILES	5 MILES
Total Households	390	5,772	10,338
# of Persons per HH	2.6	2.1	2.3
Average HH Income	\$109,959	\$67,852	\$73,834
Average House Value	\$250,147	\$193,826	\$214,588

^{*} Demographic data derived from 2020 ACS - US Census

HUGH SCHNIP, MICP

Senior Director 877.327.3755 x702 hschnip@elite-cres.com