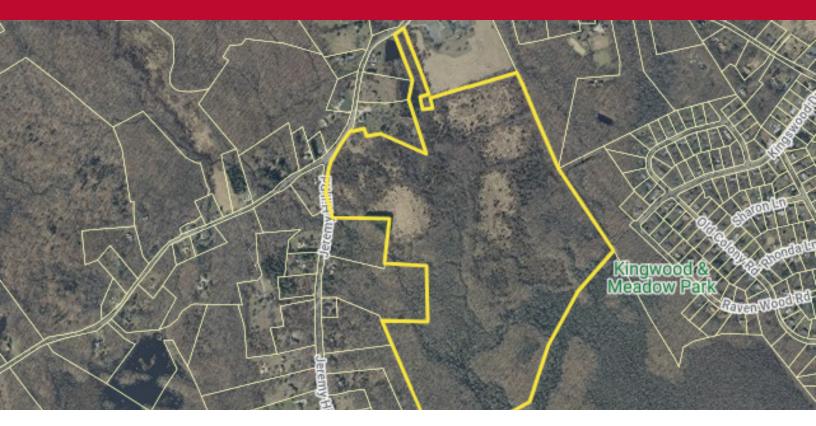
MYSTIC ROAD LAND- NORTH STONINGTON • LAND FOR SALE

MYSTIC ROAD, NORTH STONINGTON, CT 06359





PROPERTY DESCRIPTION

114 ACRES OF RESIDENTIAL DEVELOPEMNT LAND R-60 ZONING SUBDIVISION POTENTIAL OR PRIVATE ESTATE MINUTES TO MYSTIC AND I-95 BOARDERS OPEN SPACE

PROPERTY HIGHLIGHTS

- 114 ACRES OF RESIDENTIAL DEVELOPMENT LAND
- SUBDIVISION OR PRIVATE ESTATE
- MINUTES TO MYSTIC
- MINUTES TO I-95
- SHORT RIDE TO GOLF & BEACHES

OFFERING SUMMARY

Sale Price:			\$1,200,000
Lot Size:			114.26 Acres
DEMOGRAPHICS	1 MILE	3 MILES	5 MILES
Total Households	275	2,215	7,505
Total Population	605	4,554	16,105
Average HH Income	\$70,05	3 \$85,063	\$98,168

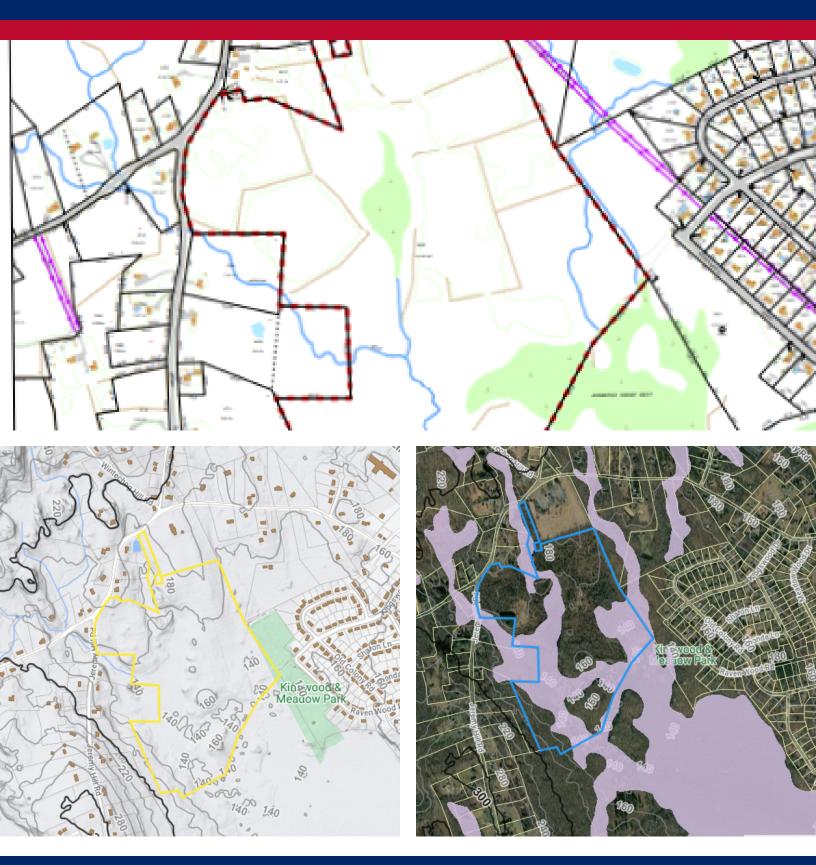
HUGH SCHNIP, MICP Senior Director 877.327.3755 x702

877.327.3755 x702 hschnip@elite-cres.com

MYSTIC ROAD LAND- NORTH STONINGTON · LAND FOR SALE

MYSTIC ROAD, NORTH STONINGTON, CT 06359





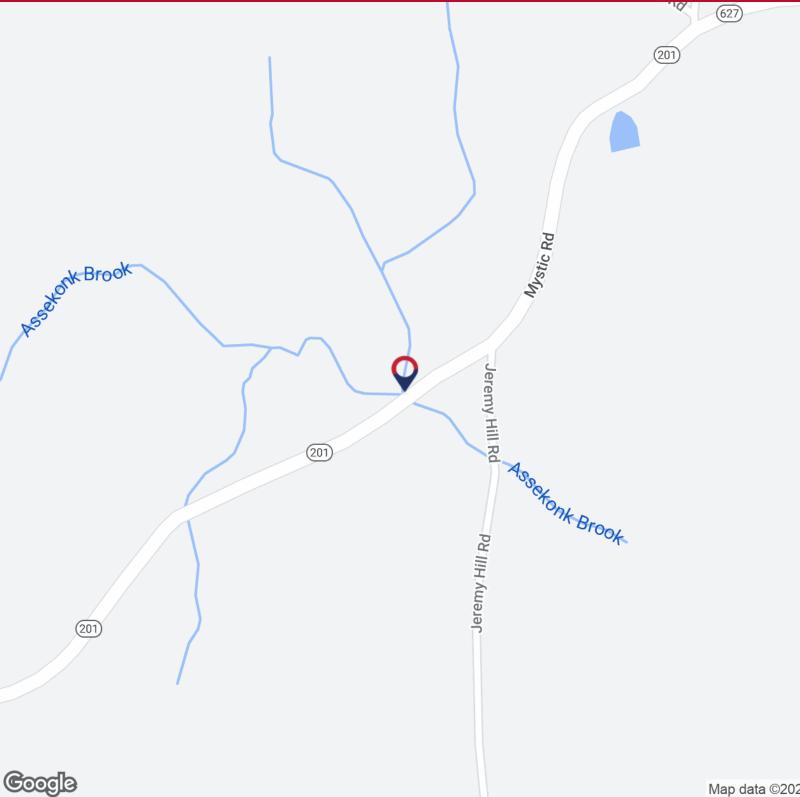
HUGH SCHNIP, MICP Senior Director 877.327.3755 x702 hschnip@elite-cres.com

901 Farmington Avenue, First Floor, West Hartford, CT 06119 • 877.327.3755 • elite-cres.com

MYSTIC ROAD LAND- NORTH STONINGTON • LAND FOR SALE

MYSTIC ROAD, NORTH STONINGTON, CT 06359





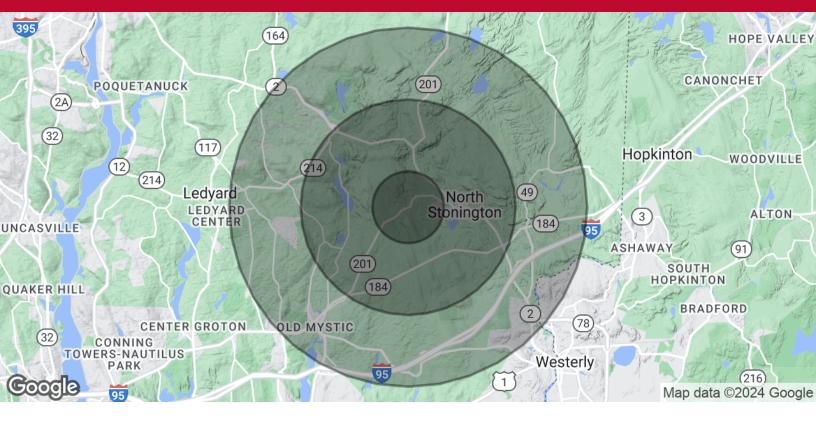
HUGH SCHNIP, MICP

Senior Director 877.327.3755 x702 hschnip@elite-cres.com Map data ©2024

MYSTIC ROAD LAND- NORTH STONINGTON · LAND FOR SALE

MYSTIC ROAD, NORTH STONINGTON, CT 06359





POPULATION	1 MILE	3 MILES	5 MILES
Total Population	605	4,554	16,105
Average Age	51.9	49.7	45.4
Average Age (Male)	56.8	49.2	43.7
Average Age (Female)	50.0	50.1	48.1
HOUSEHOLDS & INCOME	1 MILE	3 MILES	5 MILES
Total Households	275	2,215	7,505
# of Persons per HH	2.2	2.1	2.1
Average HH Income	\$70,053	\$85,063	\$98,168
Average House Value	\$266,301	\$275,307	\$286,974

* Demographic data derived from 2020 ACS - US Census

HUGH SCHNIP, MICP Senior Director 877.327.3755 x702 hschnip@elite-cres.com