


Mixed Use Building For Sale - St. Paul Central Business District

262 EAST FOURTH STREET, SAINT PAUL, MN



PRESENTED BY:

KW COMMERCIAL

2660 Arthur Street Roseville, MN 55113

CHAD HEER

CCIM | Managing Director & Broker 0: 612.963.5147 C: 612.963.5147 chadheer@kwcommercial.com

Property Summary



MIXED USE DOWNTOWN GEM!

Lowertown Saint Paul value add multifamily! An extremely well built 29 unit (27 Residential & 2 Commercial unit mix).

Residential units are loft style (Mostly 1 Bedroom units) with potential to convert into 41 total units, and almost double the bedroom count due to the size and uniqueness of units.

Known as an Artist loft building, art exudes the building and attracts great tenants in an amazing location! Walk to all the best downtown spots.

- + Tenants pay utilities through RUBs. District Energy heat
- + Historical Tax Credits remaining
- + Located in an Opportunity Zone
- + Commercial units on long term leases
- + EPDM Roof, in good condition, per report
- + In-Place 6.53% Cap Rate!
- + Land Use Code: 403 APARTMENTS (20-49 Rental Units)

OFFERING SUMMARY

Sale Price: \$2,750,000

Number of Units: 29

Building Size: 44,423 SF

2024 Property Taxes: \$46,362

Commercial Tenants: Lowertown Wine & Spirits Frame Shop

Zoning: B5, Central Business District

Chad Heer, CCIM

Broker Contacts: 612.963.5147 Adam Widder

DEMOGRAPHICS	1 MILE	3 MILES	5 MILES
Total Households	9,093	63,335	139,359
Total Population	17,440	169,353	357,818
Average HH Income	\$86,501	\$85,450	\$96,315



262.385.4409


Additional Photos



























Additional Photos









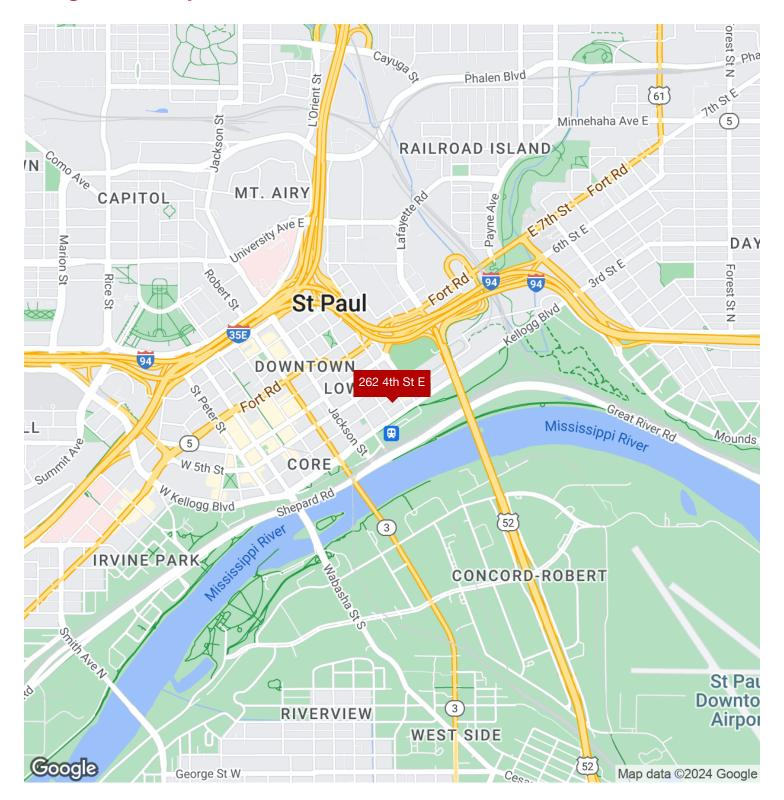






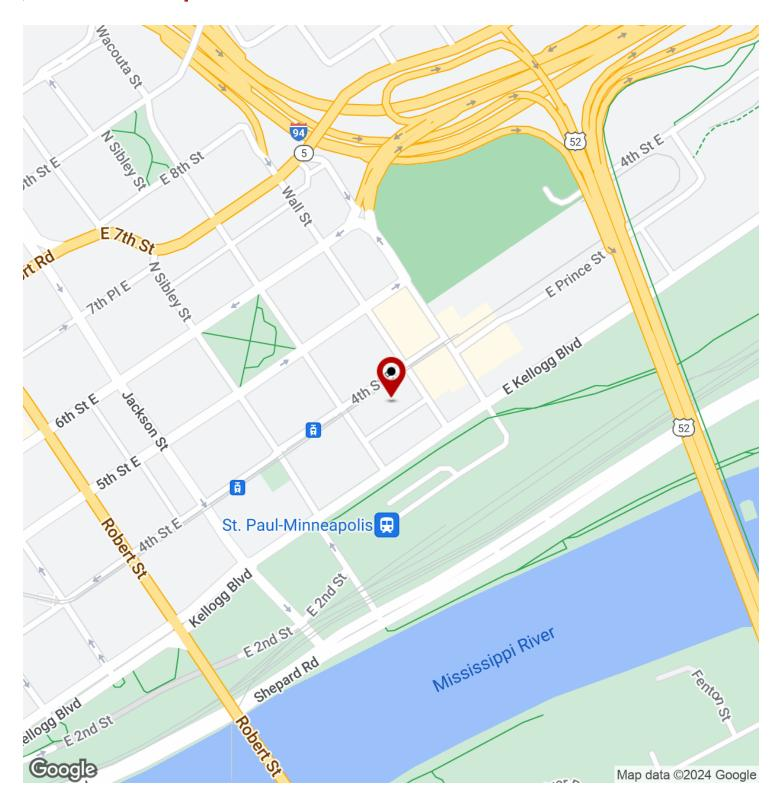


Regional Map



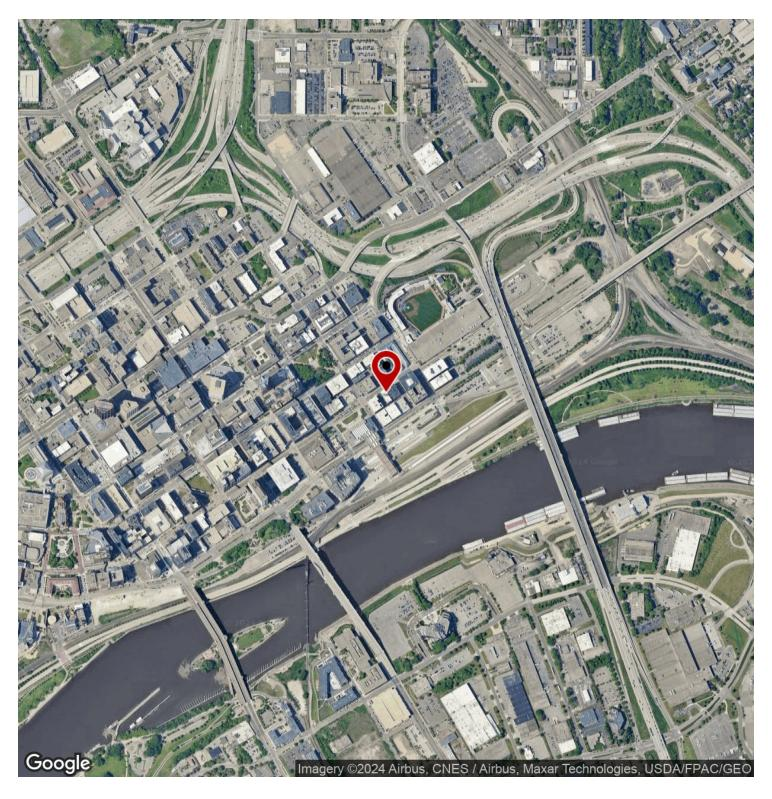


Location Map



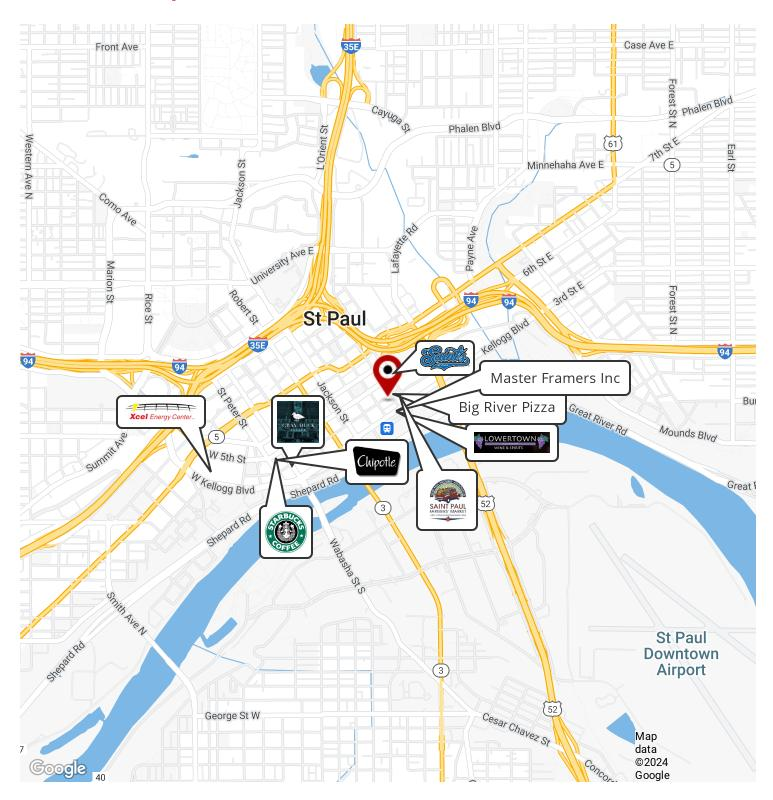


Aerial Map



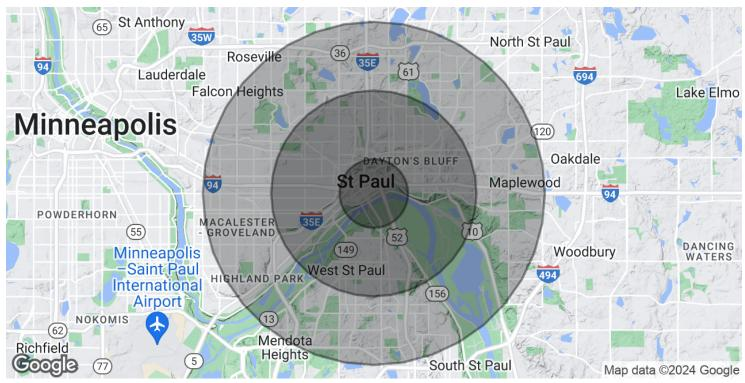


Retailer Map





Demographics Map & Report



POPULATION	1 MILE	3 MILES	5 MILES
Total Population	17,440	169,353	357,818
Average Age	40	36	37
Average Age (Male)	40	35	37
Average Age (Female)	41	36	38
HOUSEHOLDS & INCOME	1 MILE	3 MILES	5 MILES
Total Households	9,093	63,335	139,359
# of Persons per HH	1.9	2.7	2.6
Average HH Income	\$86,501	\$85,450	\$96,315
Average House Value	\$302,672	\$303,227	\$338,543
Demographics data derived from AlphaMap			

