# **EXECUTIVE SUMMARY**

• 1931 SW 27th Ave Ocala, FL 34471



## **OFFERING SUMMARY**

**Sale Price:** \$1,600,000

**Price / SF:** \$681.43

**Lot Size:** 1.38 Acres

Year Built: 1987

**Building Size:** 2,348 SF

Zoning: B2

**APN#:** 23628-003-00

## PROPERTY OVERVIEW

Redevelopment opportunity for retail and vehicle-related ventures. This 2,348 SF building and 864 SF canopy, situated in Ocala and zoned B2 provides an ideal canvas for a variety of business endeavors. With its prime location and versatile space, the property offers a strategic foothold in a thriving commercial hub.

Property will be sold with fuel restriction.

#### **LOCATION OVERVIEW**

Excellent location on the NE Corner of SW 27th Ave and SW 20th St in Ocala.

Just west of SW College Rd on lighted intersection.

The area boasts a strong consumer base and enjoys a steady stream of traffic, making it an attractive prospect for tenants and investors alike.

# **ADDITIONAL PHOTOS**

• 1931 SW 27th Ave Ocala, FL 34471

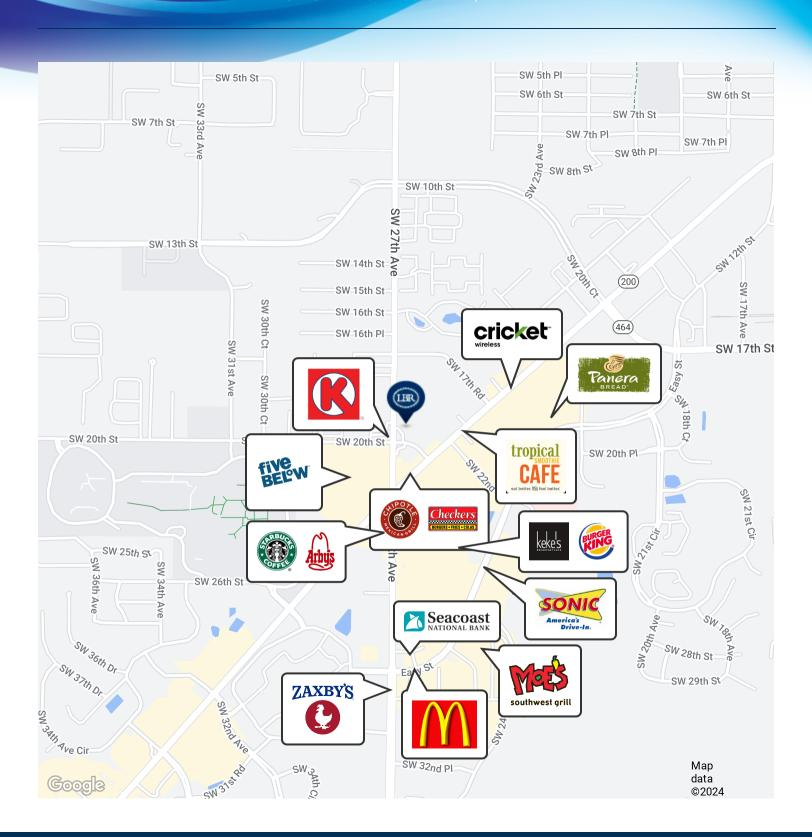




### Lightle Beckner Robison, Inc.

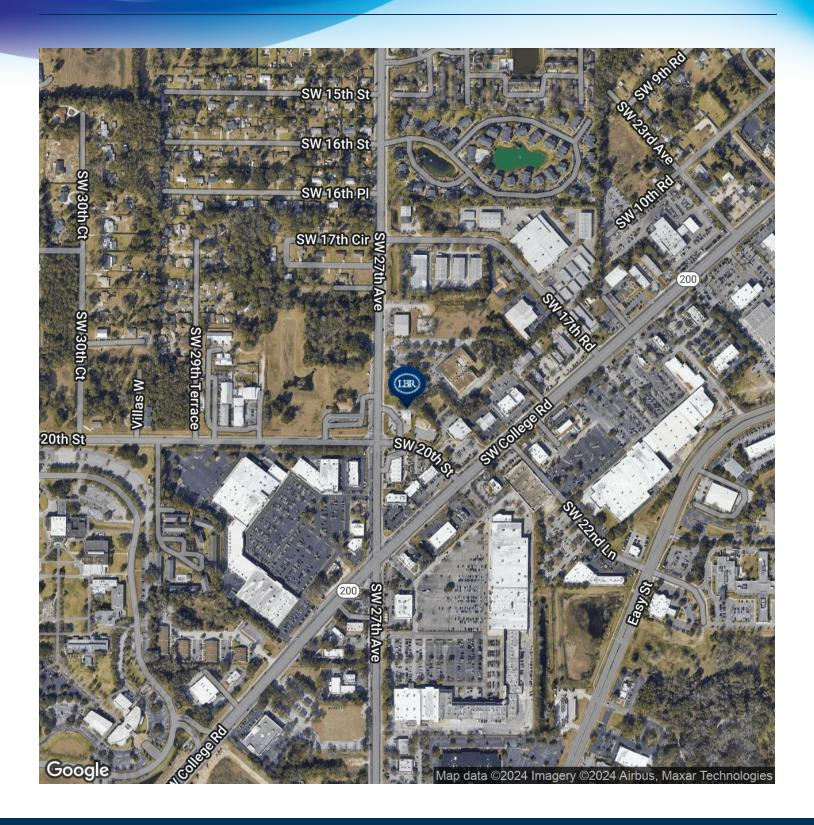
# **RETAILER MAP**

• 1931 SW 27th Ave Ocala, FL 34471



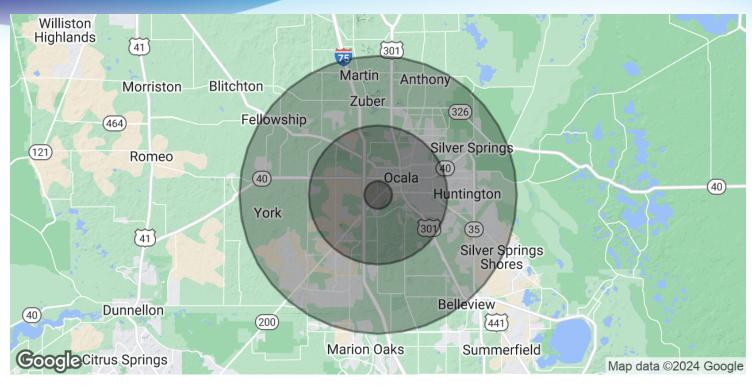
# **LOCATION MAP**

• 1931 SW 27th Ave Ocala, FL 34471



# **DEMOGRAPHICS MAP & REPORT**

• 1931 SW 27th Ave Ocala, FL 34471



POPULATION	I MILE	5 MILES	10 MILES
Total Population	5,650	80,720	226,418
Average Age	40	43	47
Average Age (Male)	38	42	45
Average Age (Female)	42	45	48
HOUSEHOLDS & INCOME	I MILE	5 MILES	10 MILES
Total Households	2,221	32,829	93,651
# of Persons per HH	2.5	2.5	2.4
Average HH Income	\$67,042	\$87,505	\$86,309
Average House Value	\$212,943	\$280,018	\$275,681

Demographics data derived from AlphaMap

J. BLAKE ROBISON