



Site On Apalachee Pkwy

1.6 Acres in Tallahassee, FL




Hotel Or Retail Site

918 E Lafayette Street, Tallahassee, FL 32301

Property Features

- Great location on the parkway for a hotel or retail site!
 Located next to Chuy's Texmex between Governor's
 Square Mall and The Capitol/CBD! Ability to expand lot to 3.29+/- Acres.
- Located within walking distance of the spectacular new Cascades Park (\$150,000,000 NAP Cascade Park Mixed Use Project) Loews Hotel (under construction) and The Capitol and less than 2 miles from Florida State University and Collegetown District
- · Corner location with direct access to Apalachee Parkway
- Traffic Count: 36,000 vehicles per day on the Parkway
- Zoned: High Intensity Urban Activity Center
- Tax ID#: 1131206180000

Sale Price: \$750,000



For more information:

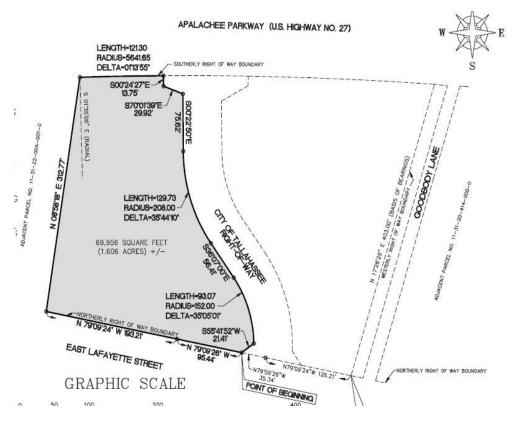
Frank L. Langston, CCIM

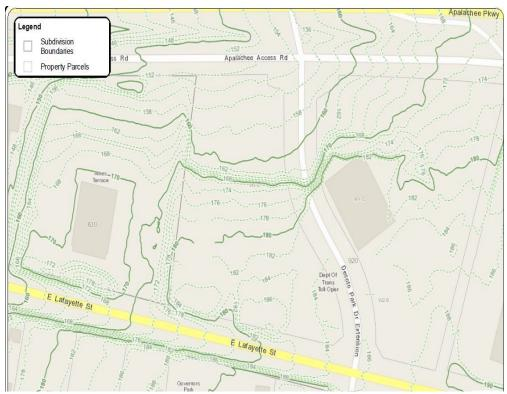
O: 850 224 2300 • frank@talcor.com

NO WARRANTY OR REPRESENTATION, EXPRESS OR IMPLIED, IS MADE AS TO THE ACCURACY OF THE INFORMATION CONTAINED HEREIN, AND THE SAME IS SUBMITTED SUBJECT TO ERRORS, OMISSIONS, CHANGE OF PRICE, RENTAL OR OTHER CONDITIONS, PRIOR SALE, LEASE OR FINANCING, OR WITHDRAWAL WITHOUT NOTICE, AND OF ANY SPECIAL LISTING CONDITIONS IMPOSED BY OUR PRINCIPALS NO WARRANTIES OR REPRESENTATIONS ARE MADE AS TO THE CONDITION OF THE PROPERTY OR ANY HAZARDS CONTAINED THEREIN ARE ANY TO BE IMPLIED.

NAI TALCOR 1018 Thomasville Road, Suite 200A, Tallahassee, FL 32303 850 224 2300

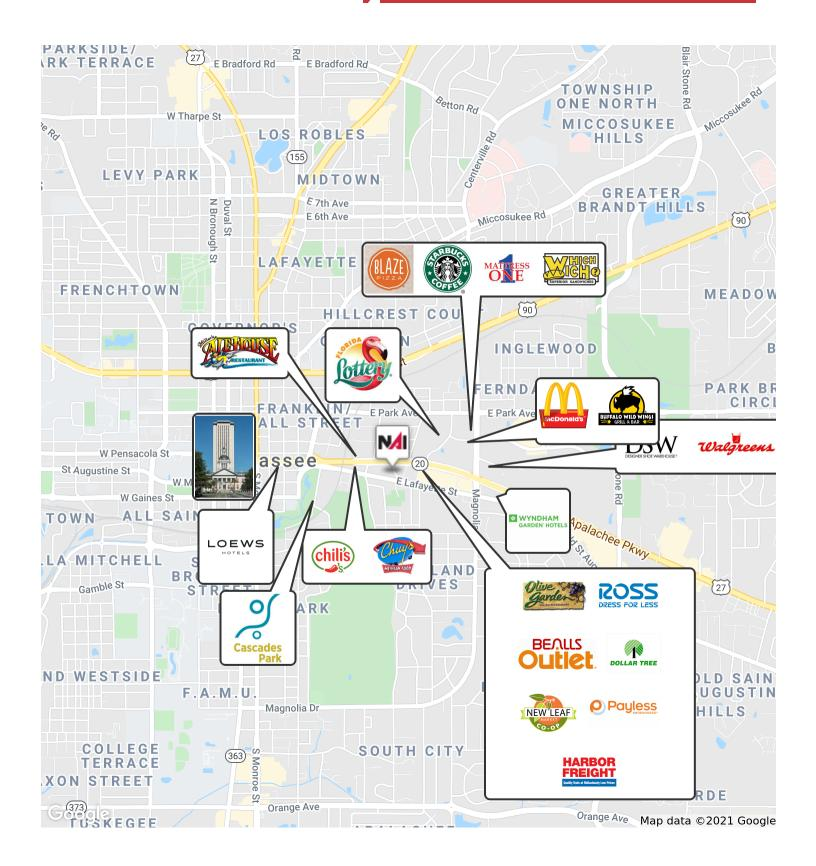
Survey & Topo Map





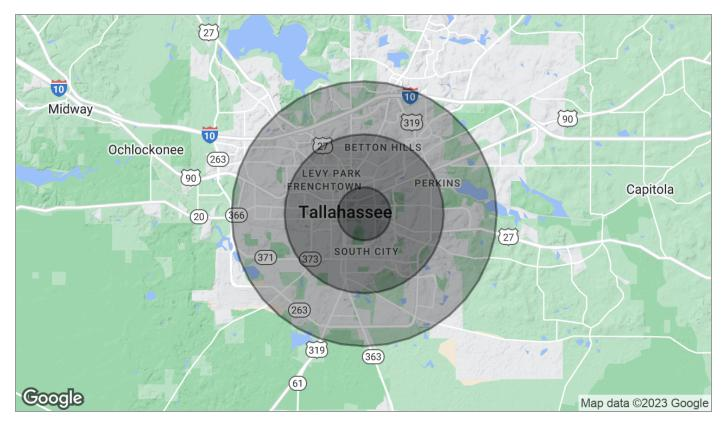


Surrounding Retail Aerial





Demographics Map



Population	1 Mile	3 Miles	5 Miles
TOTAL POPULATION	5,575	82,669	161,859
MEDIAN AGE	36.0	29.2	29.5
MEDIAN AGE (MALE)	34.0	28.4	28.7
MEDIAN AGE (FEMALE)	38.6	30.0	30.1
Households & Income	1 Mile	3 Miles	5 Miles
TOTAL HOUSEHOLDS	3,091	34,860	68,517
# OF PERSONS PER HH	1.8	2.4	2.4
AVERAGE HH INCOME	\$52,899	\$45,666	\$47,284
AVERAGE HOUSE VALUE	\$259,395	\$216,296	\$211,087
Race	1 Mile	3 Miles	5 Miles
% WHITE	71.8%	54.4%	54.6%
% BLACK	24.8%	38.5%	38.5%
% ASIAN	0.7%	2.5%	2.9%
% HAWAIIAN	0.2%	0.0%	0.0%
% INDIAN	0.2%	0.3%	0.3%
% OTHER	0.9%	2.0%	1.7%
Ethnicity	1 Mile	3 Miles	5 Miles
% HISPANIC	2.9%	5.3%	6.2%

^{*} Demographic data derived from 2020 ACS - US Census

