



## **Exclusively Listed By:**

Chris Long CCIM, Commercial Broker 605-939-4489 chris@rapidcitycommercial.com

# **PROPERTY INFORMATION**

TBD North Maple Avenue

Rapid City, SD 57701

Size: 3.02 Acres

**Zoning:** General Commercial

**Legal Description:** Lot 4, LJS Subd, R08E, T2N, S30

Tax ID: 67969; Recently replatted—Parent Tax ID:

62204

**Taxes (2016):** TBD

Assessed Value (2017): TBD

Special Assessment (2016): TBD

**Traffic Count (2016):** 4,922 cars per day (Up 30% from 2015)

Water: City of Rapid City

Sewer: City of Rapid City
Utilities:

Gas: MDU

Electricity: Black Hills Energy

**Highlights:** — Infrastructure is already built with curb,

gutter and sidewalks.

 Mall Drive is now complete all the way through to Elk Vale Road so traffic counts continue to grow in this new,

developing retail corridor.

Customers and employees will have easy access from the LaCrosse and

Haines Ave I-90 exits.

 Only \$2.27/SF - General Commercial land for Light Industrial price.



Street view from Mall Dr & Maple Ave



Southwest

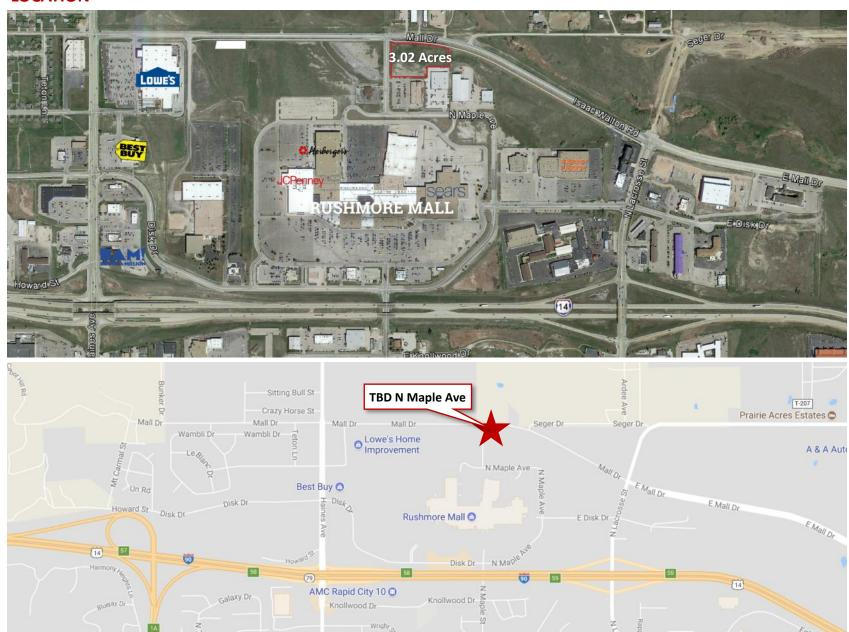




#### Disclaimer

The information contained herein has been given to us by the owner of the property or other sources we deem reliable. We have no reason to doubt its accuracy, but we do not guarantee it. All information should be verified prior to purchase or lease.

### **LOCATION**

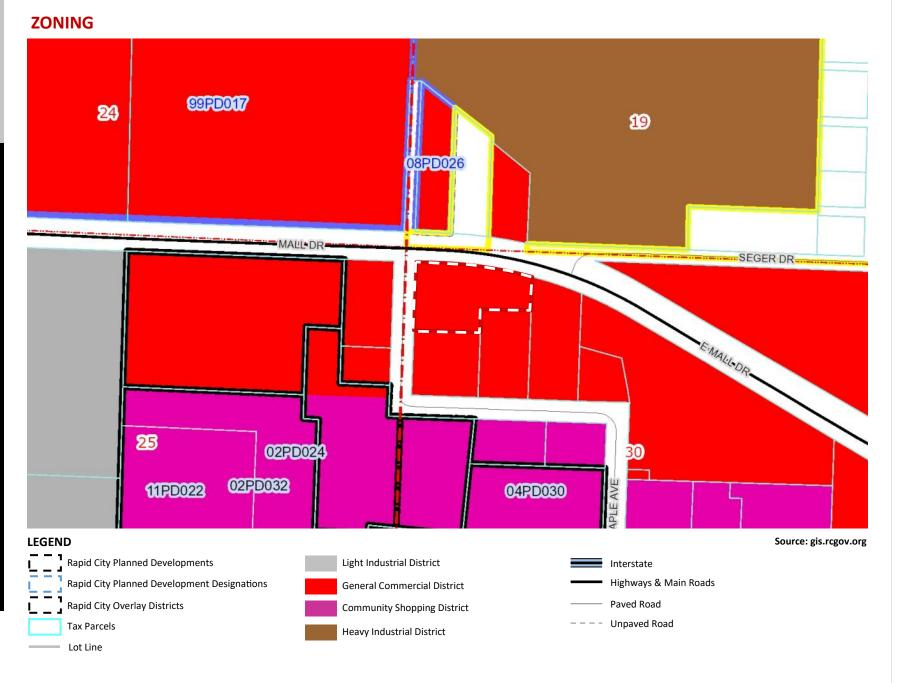




### Disclaimer

The information contained herein has been given to us by the owner of the property or other sources we deem reliable. We have no reason to doubt its accuracy, but we do not guarantee it. All information should be verified prior to purchase or lease.

Curtis St

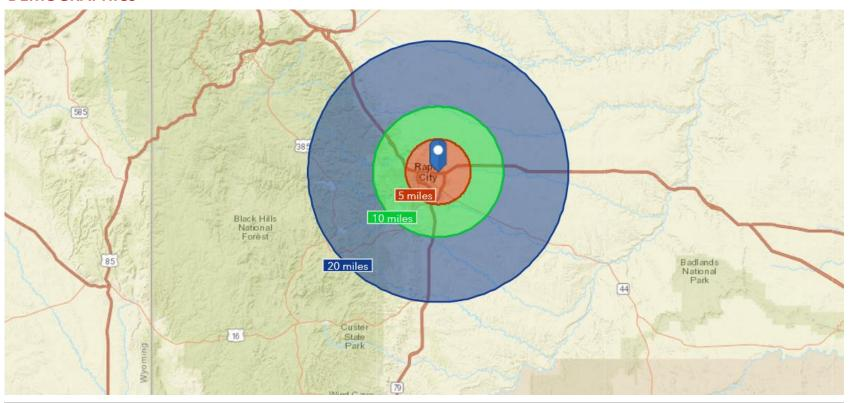




### Disclaimer

The information contained herein has been given to us by the owner of the property or other sources we deem reliable. We have no reason to doubt its accuracy, but we do not guarantee it. All information should be verified prior to purchase or lease.

## **DEMOGRAPHICS**



YEAR: 2017	5 MILES	10 MILES	20 MILES
Total Population	65,633	109,520	125,259
Annual Rate: 2017-2022	1.42%	1.40%	1.37%
Median Age	34.6	35.9	37.1
Male Population	50.2%	49.9%	50%
Female Population	49.8%	50.1%	50%
Total Households	26,834	44,415	50,760
# of Persons Per HH	2.36	2.40	2.40
Average HH Income	\$44,662	\$51,267	\$53,072



### Disclaimer

The information contained herein has been given to us by the owner of the property or other sources we deem reliable. We have no reason to doubt its accuracy, but we do not guarantee it. All information should be verified prior to purchase or lease.