



## Property Summary





#### **OFFERING SUMMARY**

Sale Price: \$495,000 "As-Is"

Year Built: 1903 - 1910

Building Size: +/- 6,000 SF includes

courtyard

Zoning: B-4 (City of

Hattiesburg)

#### **PROPERTY OVERVIEW**

Historic building on Main Street in Downtown Hattiesburg, MS

#### **PROPERTY HIGHLIGHTS**

- OPPORTUNITY ZONE: Building is located in an Opportunity Zone
- 519 N. Main (c. 1907) & 523 N. Main (c. 1903): These buildings are listed as one, but could possibly be split back into two properties. 519 N. Main is currently a towering facade that opens into a +/- 1,200 SF courtyard. 523 N. Main (+/- 5,000 SF) is a former bank branch consisting of 2 stories.

## Main Street Yesterday & Today












# Main Street View



# Courtyard










### 523 N. Main Street





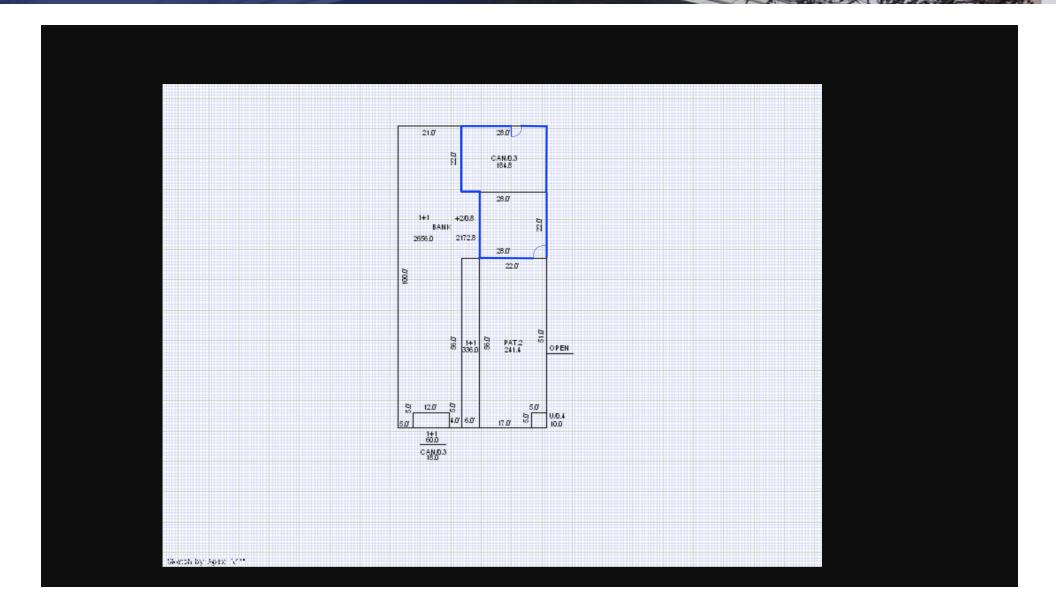








## Floor Plan - Bank Building/Courtyard



### Additional Photos



#### Historic Resources Inventory Fact Sheet

Search Results

**Fact Sheet** 

Architectural

Photos

Мар

#### Location Information

(for the commercial building)

Name: commercial building Address: 523 Main Street, North

City/County: Hattiesburg, Forrest County

#### Architectural Information

Construction Date: c.1903

No. of Stories: 2

Remodeling Date: c.1970

#### Registration Information

NR District Name: Hub City (Boundary Increase II)

NR Status: Non-Contributing

Element No.: 30

#### Context/Comments

Formerly element#55 in Hattiesburg Hub City Historic

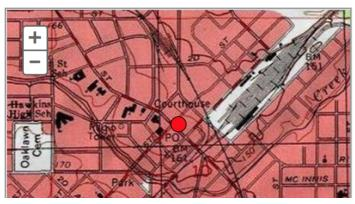
District.

10-12-2012

Russell Archer







### Additional Photos





#### Historic Resources Inventory Fact Sheet

Search Results

Fact Sheet

Architectural

**Photos** 

Map

#### Location Information

(for the National Bank of Commerce)

Name: National Bank of Commerce [First

National Bank]

Address: 519 Main Street, North

City/County: Hattiesburg, Forrest County

#### Architectural Information

Construction Date: 1907

Architectural Styles(s): Neoclassical

No. of Stories: 2

#### Registration Information

NR District Name: Hub City (Boundary Increase II)

**NR Status:** Non-Contributing

Element No.: 28

#### Context/Comments

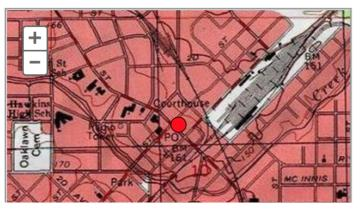
Formerly element#54 in Hattiesburg Hub City Historic District.

10-12-2012


#### Russell Archer








# Rehab Next Door - Carter Building

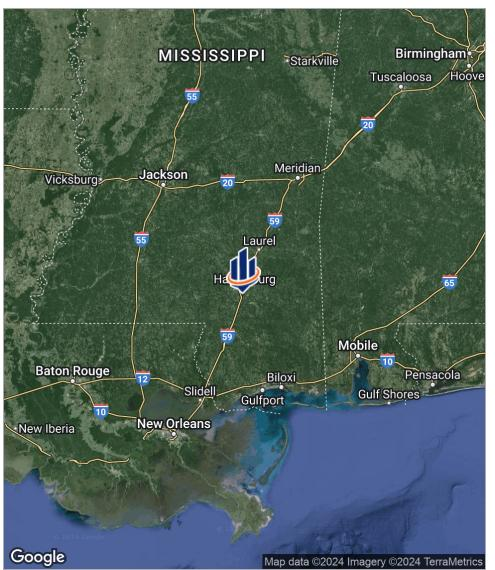


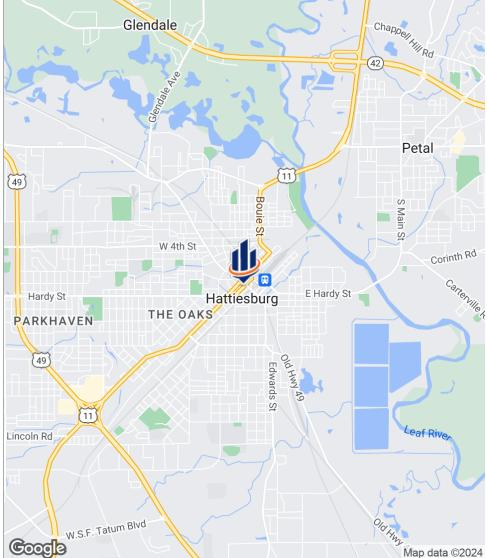
## Rehab Next Door - Hawkins & Co. Bldg.





# Location Maps





## Demographics Report

	1 MILE	3 MILES	5 MILES
Total population	5,497	31,401	59,982
Median age	31.4	29.9	30.7
Median age (male)	29.5	28.1	29.8
Median age (female)	32.7	31.3	31.5
Total households	2,088	12,052	23,287
Total persons per HH	2.6	2.6	2.6
Average HH income	\$35,043	\$37,564	\$44,451
Average house value	\$106,654	\$113,549	\$150,122

<sup>\*</sup> Demographic data derived from 2020 ACS - US Census



1700 S. 28th Avenue, Suite C Hattiesburg, MS 39402 601.264.4622 SouthgateRealtyLLC.com