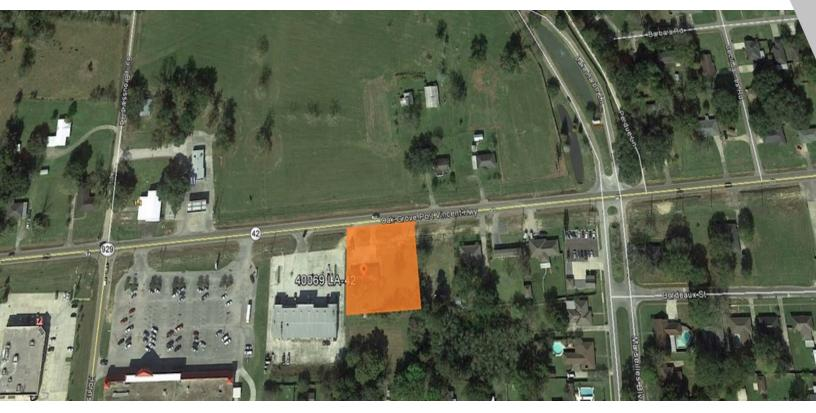
## **OFFICE FOR SALE**

## OFFICE SPACE FOR SALE

40069 Hwy 42, Prairieville, LA 70769





| SALE PRICE:    | \$299,000  |
|----------------|------------|
| LOT SIZE:      | 0.65 Acres |
| BUILDING SIZE: | 2,010 SF   |
| TRAFFIC COUNT: | 16,465 CPD |
| ZONING:        | CC         |
|                |            |

### **PROPERTY OVERVIEW**

Retail parcel with existing office building. Located adjacent to Rouses market. Great opportunity for retail uses along Hwy 42. Currently has city water & private sewer. Can be connected to city sewer. Contact Broker for additional information.

### KW COMMERCIAL

8686 Bluebonnet Boulevard, Suite A Baton Rouge, LA 70810

### **DAVID VERCHER**










## KW COMMERCIAL 8686 Bluebonnet Boulevard,

8686 Bluebonnet Boulevard Suite A Baton Rouge, LA 70810

## **DAVID VERCHER**









## KW COMMERCIAL 8686 Bluebonnet Boulevard,

Suite A
Baton Rouge, LA 70810

## **DAVID VERCHER**



# Louisiana Flood Map 40069 LA-42



## Visible Layers

Effective FIRM (08/16/2007)

Bing Hybird

## Point Coordinates

| Point # | Lat., Long.       |  |  |
|---------|-------------------|--|--|
| 1       | 30.3223, -90.9369 |  |  |

Flood information in this table is from the: Effective FIRM (08/16/2007)

| Point | Panel ID                 | Flood Zone           | BFE | Ground Elevation | BWS('13)*   |
|-------|--------------------------|----------------------|-----|------------------|-------------|
| 1     | 22005C0035E<br>8/16/2007 | X PROTECTED BY LEVEE | out | 24.6             | 100-109 mph |

- 1. Ground Elevation is provided by USGS's elevation web service which provides the best available data for the specified point. If unable to find elevation at the specified point, the service returns an extremely large, negative value (-1.79769313486231E+308).
- 2. BWS is provided by the LSU AgCenter's basic wind speed web service developed for the 2012 IRC building codes.

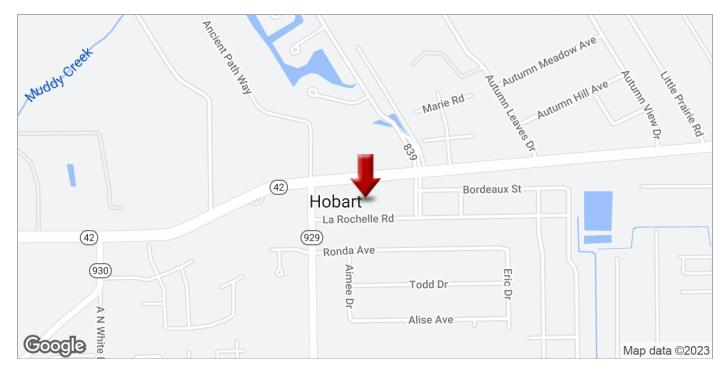
Floodplain data that is shown on this map is the same data that your flood plain administrator uses. This web product is not considered an official FEMA Digital Flood Insurance Rate Map (DFIRM). It is provided for information purposes only, and it is not intended for insurance rating purposes. Please contact your local floodplain administrator for more information or to view an official copy of the FIRM or DFIRM.

### KW COMMERCIAL

8686 Bluebonnet Boulevard, Suite A Baton Rouge, LA 70810

### **DAVID VERCHER**







### **KW COMMERCIAL**

8686 Bluebonnet Boulevard, Suite A Baton Rouge, LA 70810

### **DAVID VERCHER**



| Qid Jazan Gold Jazan G | Prairieville 929 Dutch Town 938 | 933       | Colyell  French Settlement  16 22  Map data ©2023 |
|--|---------------------------------|-----------|---|
| POPULATION   | 1 MILE                          | 3 MILES   | 5 MILES   |
| TOTAL POPULATION   | 3,720                           | 26,280    | 60,244  |
| MEDIAN AGE   | 33.0                            | 33.8      | 34.3  |
| MEDIAN AGE (MALE)  | 32.6                            | 32.7      | 32.7  |
| MEDIAN AGE (FEMALE)  | 34.3                            | 35.0      | 35.6  |
| HOUSEHOLDS & INCOME  | 1 MILE                          | 3 MILES   | 5 MILES   |
| TOTAL HOUSEHOLDS   | 1,279                           | 9,296     | 21,352  |
| # OF PERSONS PER HH  | 2.9                             | 2.8       | 2.8   |
| AVERAGE HH INCOME  | \$90,547                        | \$85,797  | \$85,185  |
| AVERAGE HOUSE VALUE  |                                 | \$184,773 | \$186,294   |
| RACE   | 1 MILE                          | 3 MILES   | 5 MILES   |
| % WHITE  | 85.8%                           | 85.6%     | 86.0%   |
| % BLACK  | 10.8%                           | 11.1%     | 10.5%   |

### **KW COMMERCIAL**

% ASIAN

% INDIAN % OTHER

**ETHNICITY** 

**% HISPANIC** 

% HAWAIIAN

8686 Bluebonnet Boulevard, Suite A Baton Rouge, LA 70810

### **DAVID VERCHER**

1.3%

0.1%

0.5%

0.5%

1 MILE

2.3%

Director 0: 225.405.3257 yourccim@kw.com 1.1%

0.0%

0.4%

0.9%

3 MILES

2.8%

1.1%

0.0%

0.2%

1.1%

5 MILES 3.7%

<sup>\*</sup> Demographic data derived from 2020 ACS - US Census