


Carmel By the Sea



Gibbs Planning Group



Gibbs Planning Group

Carmel By the Sea







Gibbs Planning Group

Delray Beach Shopability Analysis

Nantucket



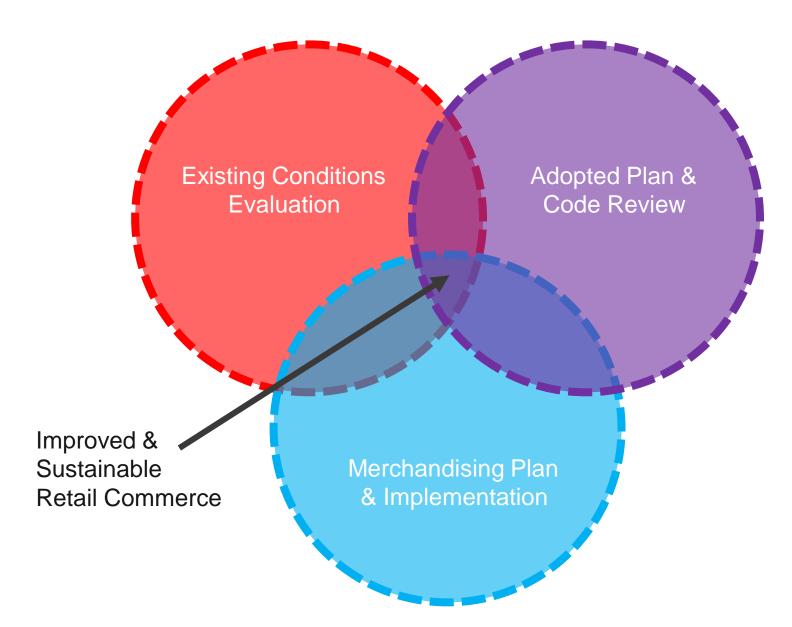


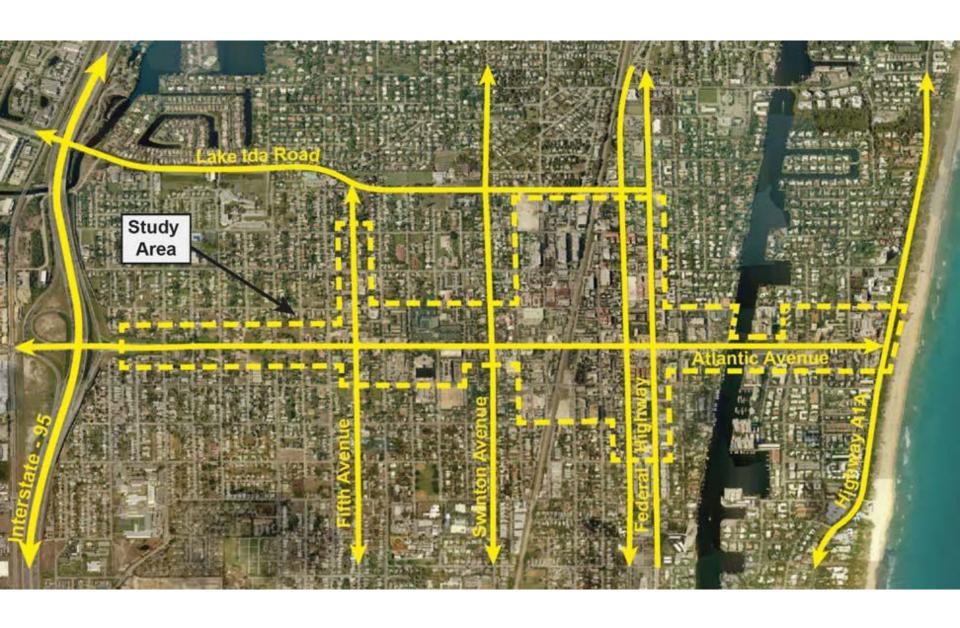


Table 9: 2017 & 2022 Supportable Retail Table Delray Beach Study Area Primary Trade Area

Retail Category	Estimated Supportable SF	2017 Sales/SF	2017 Estimated Retail Sales	2022 Sales/SF	2022 Estimated Retail Sales	No. of Stores
Retailers						
Apparel Stores	28,100	\$550	\$15,455,000	\$580	\$16,298,000	12 - 14
Auto Parts Stores	12,600	\$345	\$4,347,000	\$360	\$4,536,000	1 - 2
Beer, Wine & Liquor Stores	13,000	\$395	\$5,135,000	\$415	\$5,395,000	4 - 5
Book & Music Stores	6,200	\$275	\$1,705,000	\$290	\$1,798,000	1 - 2
Cosmetics	10,300	\$505	\$5,201,500	\$530	\$5,459,000	7 - 8
Department Store Merchandise	67,900	\$460	\$31,234,000	\$485	\$32,931,500	13 - 15
Electronics & Appliance Stores	14,200	\$535	\$7,597,000	\$560	\$7,952,000	5 - 7
Furniture Stores	17,600	\$440	\$7,744,000	\$460	\$8,096,000	5 - 6
Gift Stores	9,800	\$505	\$4,949,000	\$530	\$5,194,000	7 - 8
Grocery Stores	70,500	\$585	\$41,242,500	\$615	\$43,357,500	2 - 3
Hardware	49,100	\$295	\$14,484,500	\$310	\$15,221,000	5 - 7
Home Furnishings Stores	19,900	\$460	\$9,154,000	\$485	\$9,651,500	6 - 7
Lawn & Garden Supply Stores	2,100	\$285	\$598,500	\$300	\$630,000	1
Miscellaneous Store Retailers	8,400	\$500	\$4,200,000	\$525	\$4,410,000	3 - 4
Pharmacy	14,300	\$575	\$8,222,500	\$605	\$8,651,500	2 - 3
Shoe Stores	6,800	\$475	\$3,230,000	\$500	\$3,400,000	3 - 4
Sporting Goods & Hobby Stores	12,200	\$450	\$5,490,000	\$475	\$5,795,000	4 - 5
Retailer Totals	363,000	\$449	\$169,989,500	\$472	\$178,776,000	81 - 101
Restaurants						
Bars, Breweries & Pubs	9,500	\$650	\$6,175,000	\$685	\$6,507,500	4 - 5
Full-Service Restaurants	25,000	\$755	\$18,875,000	\$7 95	\$19,875,000	7 - 8
Limited-Service Eating Places	30,700	\$750	\$23,025,000	\$790	\$24,253,000	10 - 12
Special Food Services	5,900	\$550	\$3,245,000	\$580	\$3,422,000	3 - 4
Restaurant Totals	71,100	\$676	\$51,320,000	\$713	\$54,057,500	24 - 29
Retailer & Restaurant Totals	434,100	\$492	\$221,309,500	\$518	\$232,833,500	105 - 130

Shopability Analysis






Current Issues: Parking











Gibbs Planning Group

Delray Beach Shopability Analysis

Parking Best Practices

- Implement a consumer-focused meter system
- Phased implementation starting with Atlantic Ave
- Install individual meters, not kiosks
- Price most convenient spaces highest
- Offer inexpensive surface lot parking
- First two-hours free in garages
- Reasonable monthly permit parking for employees
- Remove inefficient time limits 2-3 hours standard
- Move valet drop-off to secondary streets, do not include most valuable spaces in valet service
- Evaluate effects of pricing and enforcement hours
- Reinvest revenues into parking system/downtown
- Commission capacity and utilization study











Current Issues: National Chains











Gibbs Planning Group

Delray Beach Shopability Analysis

National Chains Best Practices



- 1/3 National, 1/3 Regional, 1/3 Local
- National stores must conform to highest standards & maintain historic buildings
- National stores should join City organizations
- Use realized revenue increases for local store assistance, façade improvement, incubator/pop-ups etc.





Gibbs Planning Group

Existing Conditions Evaluation



Parking













Gibbs Planning Group

Delray Beach Shopability Analysis

Parking Signage























Gibbs Planning Group

Delray Beach Shopability Analysis

Parking Signage





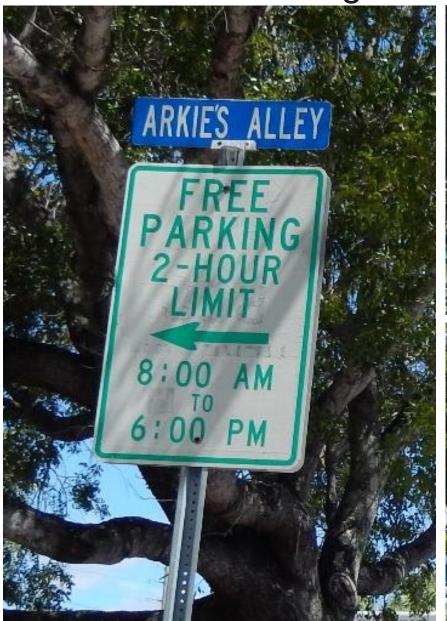




Gibbs Planning Group

Delray Beach Shopability Analysis

Parking Time Limits







Underutilized Parking





Wayfinding









Wayfinding











Gibbs Planning Group


Delray Beach Shopability Analysis

Site Furnishings

























Delray Beach Shopability Analysis

Gibbs Planning Group

Site Furnishings







Walkability - Pavers









Gibbs Planning Group


Delray Beach Shopability Analysis

Walkability











Gibbs Planning Group

Delray Beach Shopability Analysis

Walkability – Deceleration Lanes







Gibbs Planning Group

Delray Beach Shopability Analysis

Walkability - Crosswalks, Mid-Block Crossings



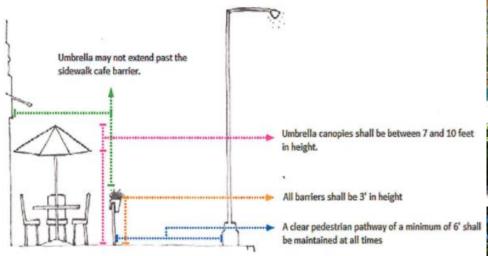




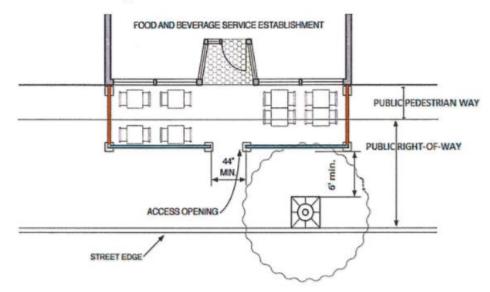
Gibbs Planning Group

Delray Beach Shopability Analysis

Outdoor Dining







Sidewalk Café Plan View Diagram (Example)







Delray Beach Shopability Analysis

Parklets



Gibbs Planning Group

Delray Beach Shopability Analysis

Dining Decks



Storefronts



Gibbs Planning Group

Storefronts

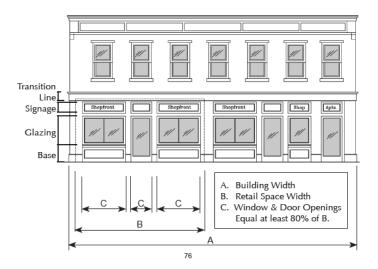
STOREFRONTS

Applies to All Styles

Storefronts are required for the ground floor of all buildings located on streets designated with Required Retail Frontage and may be incorporated on any building in the Central Business District.

In order to maintain the historic pattern of development that defines downtown Delray Beach's character, the maximum width of an individual store or restaurant on the ground floor adjacent to the street is 75 feet on Atlantic Avenue, Pineapple Grove Way, and Ocean Boulevard. Stores and restaurants in other locations do not have a size limit.

Storefronts are generally composed of a base, one to three feet tall, with clear glazing that extends from the base to at least eight feet above the sidewalk level. Commercial windows and doors extend along at least 80% of the length of the facade of the space. The base ensures structural resiliency in response to both climate and street-front location pressures. The proper position of glazing on the facade ensures pedestrians are afforded a view of the merchandise and an interesting urban environment. The location and lighting of signage is integral to the facade design. Storefronts may incorporate arcades or awnings to provide shade and shelter. All of these elements can be successfully composed in a traditional architecture or modern designs.





155 MAIN STREET SALT LAKE CITY, UTAH This storefront has a facade with a high base, framed openings, and traditional detailing. Though the overall facade transparency is lower using a taller base line, the location of the windows provide a clear view into the store for passersby.



244 WORTH AVENUE PALM BEACH, FL. This storefront is a modern, sleek design. The clean lines, colors, and materials result in a minimalistic facade that supports the main street environment.

Storefronts: Strip Centers



Storefronts: Signage & Awnings









Gibbs Planning Group

Delray Beach Shopability Analysis

Storefronts: Signage & Awnings











Gibbs Planning Group

Delray Beach Shopability Analysis

Storefronts: Signage & Awnings

9.2.3 Blade Sign



Storefronts: Front Doors, Tinted Glass, Blank Walls













Underutilized Property







NE 1st Avenue is closed to vehicular traffic in Phase I. This street should be re-opened and designed in such a way that it can be closed off during the few special events that will require additional space, and remain open for vehicular access the rest of the year. Openness and visibility have a direct impact in safety and a sense of belonging.

with a liner commercial building. The the idea of expanding the park, while at the same time reducing its area and enclosing it with a blank wall for the benefit of the automobile doesn't make sense. Parking should be analyzed district-wide, and this location, although housing parking today, becomes senseless once the idea of the park expansion is instated.

Underutilized Property







3. Infill vacant property

The images on the right are figure ground drawings of Atlantic Avenue through the Beach District. Existing buildings are represented in black. The gaps, or infill opportunities, are represented in yellow.

Wherever the buildings are pushed back from the street line, an ambivalent zone is created. This, together with the disparity of building heights and types, blurs the structure of the Avenue. The existing condition, in general, accentuates the primacy of the single building. The street therefore disintegrates into a series of isolated buildings. It is seen as open land into which buildings are introduced as objects. As a general rule, the dignity of freestanding object is accorded to public monuments, while the ordinary fabric takes form out of more or less contiguous buildings, as if the streets were carved out of what was once a solid mass.



Filling in the Gaps Along the Avenue

The parking lot that fronts the Tennis Center is seldom used to its maximum capacity, except during special events and for a few days during the season. Although the Center is a positive addition to the City, its location, size, parking and street closures had a negative impact on Delray's fabric.



Underutilized Property



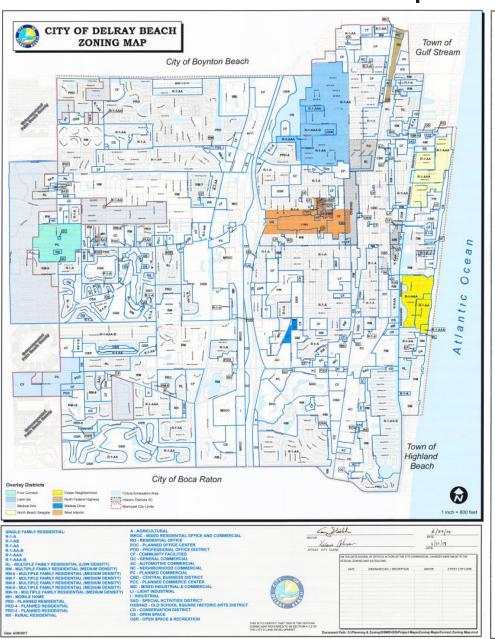
Pop-Up Shops

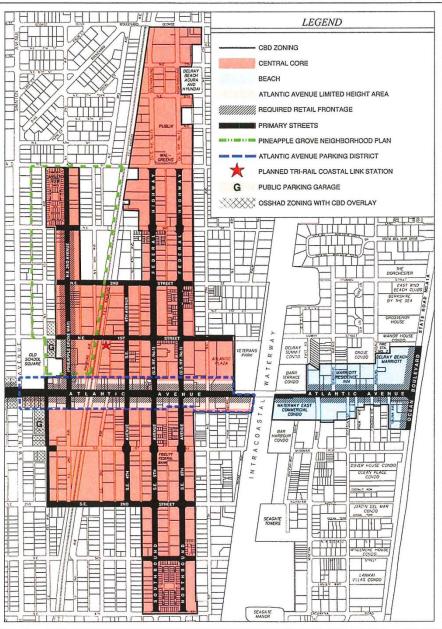


Pop-Up Shops



Land Development Regulations





Form-Based Codes

3.2.5 COMMERCIAL BLOCK



A. Description

A commercial block is a multi-story building designed to facilitate a vertical mix of uses, with pedestrian-friendly ground floor retail or service uses and upper floor residential, hospitality, o r office uses. A commercial block makes up the primary component of a neighborhood main street or downtown main street, therefore being integral to creating a walkable, mixed-use environment.

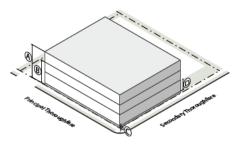
B. Frontage Elements

The following frontage elements are allowed for the commercial block building type, subject to the requirements of Section 3.3:



 Plazas are allowed for commercial block buildings only in the N-1D and N-1C zones.

E. Height



Building Height

(A)	Building height (max)		
	N-1D	1.75 times the width of the widest adjacent thoroughfare ¹	
	N-1C	1.25 times the width of the widest adjacent thoroughfare	
	N-2C, N-2E, N-3C, N-3E	3 stories, 4412	
B	Building height (min)		
	N-1D	4 stories	
	N-1C, N-2C, N-2E, N-3C, N-3E	2 stories	

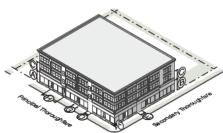
Supplemental Standards

- Buildings that are taller than 1.75 times the width of the widest adjacent thoroughfare in the N-1D zone must comply with the standards for towers in Section 3.2.12.
- See Section 3.2.1.G for height limit exceptions which apply along specified sections of Delaware Avenue, Main Street, and Niagara Street in the N-2C and N-2E zones.

Story Height

0	Finished ground floor level (min/max)	0'/2'	
0	Ground story height (min)	15'	

F. Activation



Transparency

	A	Ground floor transparency, front facade (min)	70%
	®	Ground floor transparency, comer side facade (min)	40%
	0	Upper floor transparency, front and corner facades (min)	25%
	0	Ground floor blank wall width, front facade (max)	10'
	(E)	Ground floor blank wall width, corner side facade (max)	30'
	Ē	Ground floor window sill height, front and corner facades (min/max)	0.5'/2.5'

Pedestrian Access

G	Main entrance location (required)	Front facade
Θ	Entrance spacing along front facade (preferred)	At least 1 entrance every 30 ¹¹

Supplemental Standards

 See Section 3.2.1.J for entrance spacing requirements which apply in specified sections of Elmwood Village.

Adopted Plans

DOWNTOWN DELRAY BEACH MASTER PLAN

City of Delray Beach, Florida













TREASURE COAST REGIONAL PLANNING COUNCIL



DELRAY BEACH


CENTRAL BUSINESS DISTRICT

ARCHITECTURAL DESIGN GUIDELINES















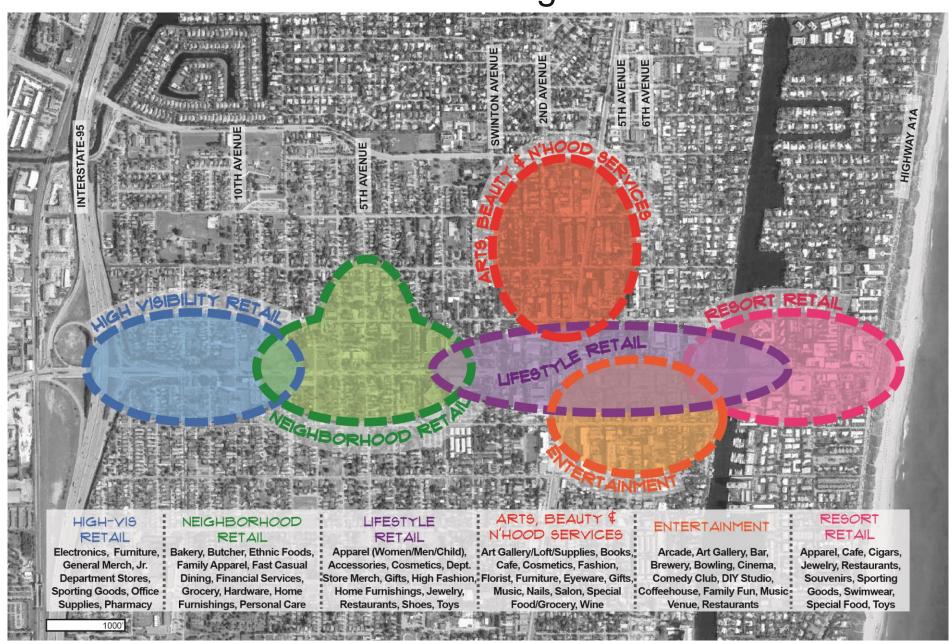




Gibbs Planning Group

Delray Beach Shopability Analysis

Merchandising Plan



Short-Term Implementation Strategies



- Pilot meter system
- Study parking capacity
- Establish parking fund
- Consistent parking signage
- Clean parking garages
- Relocate valet parking
- Consolidate parking time limits
- Use library/courthouse parking
- Private parking standard
- National chain policy
- Clean public surfaces
- Improve crosswalks
- Fix pavers
- Trim landscaping
- Outdoor dining enforcement
- Storefront guidelines
- Update worn storefronts
- Review LDRs
- Update plans

Medium-Term Implementation Strategies



- Comprehensive parking plan
- Branding, wayfinding, signage
- On-street striping
- Downtown Roundabout stops
- Site furnishings
- Infill city owned parcels
- Desire paths
- Deceleration lanes
- Bike routes
- Façade improvement grants
- Sunset nonconforming stores
- Sign Code
- Consolidate CBD zoning
- Private parking pool
- City-wide valet
- Business recruitment

Long-Term Implementation Strategies



- Old School Square
- Liner shop infill
- The Set large parcels
- Downtown Master Plan
- Atlantic Ave road diets



Gibbs Planning Group

Delray Beach Shopability Analysis

Implementation Strategies



Short-Term Medium-

- Install a pilot parking meter system on Atlantic Avenue
- Study parking capacity and utilization in the entire study area
- Establish parking management fund to receive PILOP and meter revenues and fund parking improvements
- Install uniform signage for parking garages surface lots and parking wayfinding
- Clean and maintain parking garages, fix elevators
- Relocate valet parking drop-off and reserved garage parking to underutilized areas
- Remove ineffective parking time limits
- Utilize library and courthouse parking structures during periods of high demand
- Implement private off-street parking standards
- Clean, repair or replace vandalized or worn signage, furnishings, light poles etc.
- Improve crosswalk design and striping
- Remove buckling brick pavers
- Clean sidewalks and other public surfaces on weekly schedule
- Trim overgrown landscaping
- Enforce existing outdoor dining regulations for placements, umbrella, clear widths etc.
- Enforce existing storefront and architectural guidelines
- Coordinate with business/ property owners to update worn storefronts
- Review existing LDRs and consider recommendations
- Consider proposed revisions to Old School Square Master Plan and The Set Transformation Plan

Medium-Term

- Implement a comprehensive parking management plan with provisions for on-street parking meters, garage and surface lots, employee parking and valet services
- Adopt national chain store policy
- · Study on-street parking striping
- Explore rebranding as a means to unify wayfinding and signage throughout study area
- Improve Downtown Roundabout signage, marketing, and stop location furnishings
- Install consistent site furnishing theme for benches, bike racks, receptacles
- Infill city-owned information center on A1A with shops, café and/or flex space at
- Evaluate "desire paths" for permanent paving
- Evaluate removal of deceleration lanes
- Extend bike routes through study area
- Review existing storefront standards and revise to promote exceptional storefront design
- Create graphic driven sign standards that promote the study area's authenticity
- Create façade improvement grant program, offer technical assistance
- Consolidate study area zoning into comprehensive formbased and architectural standards that honor historic character of Delray Beach
- Create parking pool among private property owners
- Procure city-wide valet program
- Hire business recruitment coordinator and implement Cluster Analysis recruitment program

Long-Term

- Develop liner shop on both sides of Old School Square
- Reopen NE 1st Avenue, install lane along Old School Square liner shops
- Promote development of liner shops in front of Marriot and the Tennis Center
- Redevelop large parcels fronting Atlantic in The Set
- Revisit Downtown Master Plan and engage in new planning process if necessary
- Implement road diet strategies for Atlantic Avenue in The Set and Beach District



Gibbs
Planning Group

