



Corner of Richmond & Moore's Lane

Richmond & Moores Ln Texarkana, Texas 75503

Property Description

3.56 acres now available at the corner of Moore's Lane and Richmond Rd. in Texarkana, TX.

Richmond Rd. is Texarkana's busiest retail hub, offering consistent, high traffic counts, and is close to Interstate-30.

Nearby businesses include Walmart Neighborhood Market, Schlotzsky's, Orange Leaf, Subway, and Texana Bank.

OFFERING SUMMARY			
Sale Price	\$2,560,871		
Lot Size	3.56 Acres		

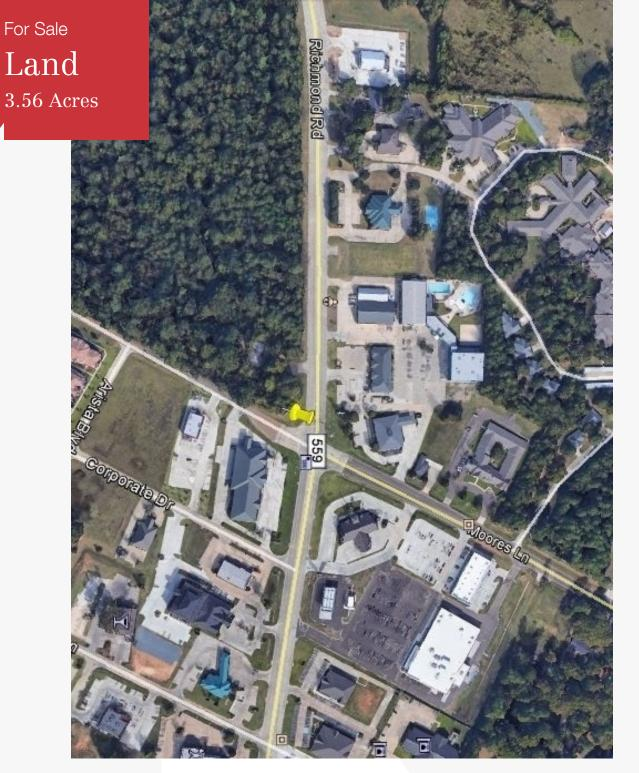
DEMOGRAPHICS					
Stats	Population	Avg. HH Income			
1 Mile	2,435	\$81,603			
5 Miles	61,927	\$55,724			
10 Miles	106,833	\$55,812			

For more information

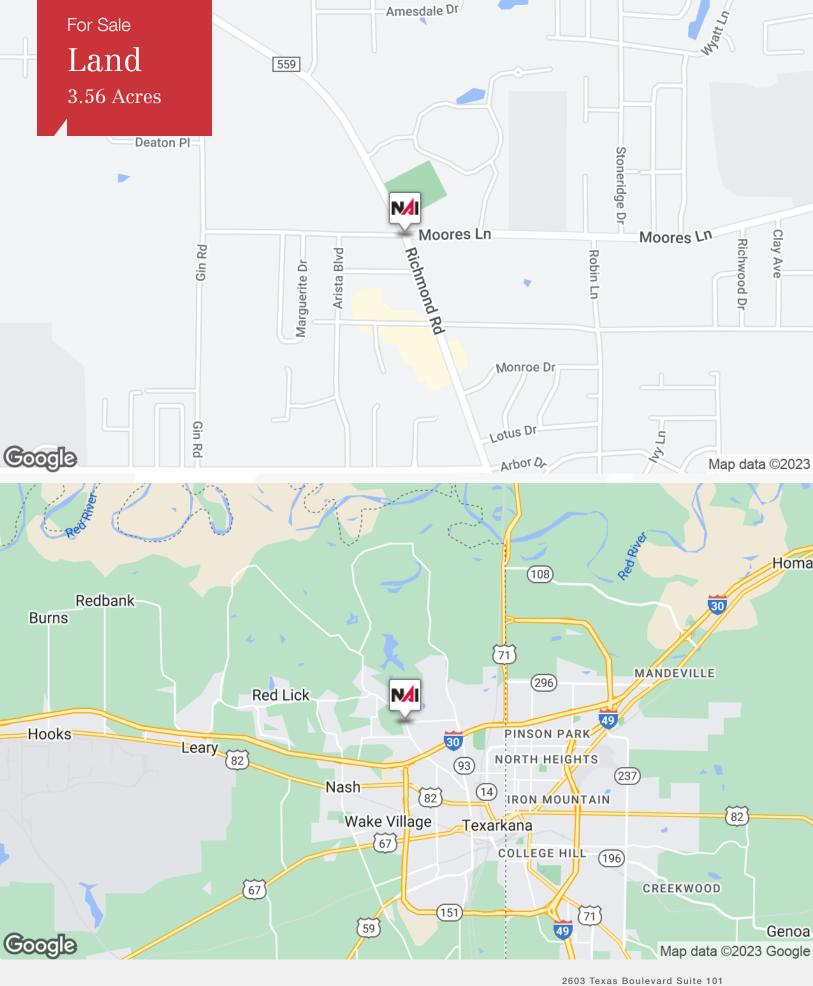
Jerry Brewer

O: 903 793 2666 jerry@amreal.com



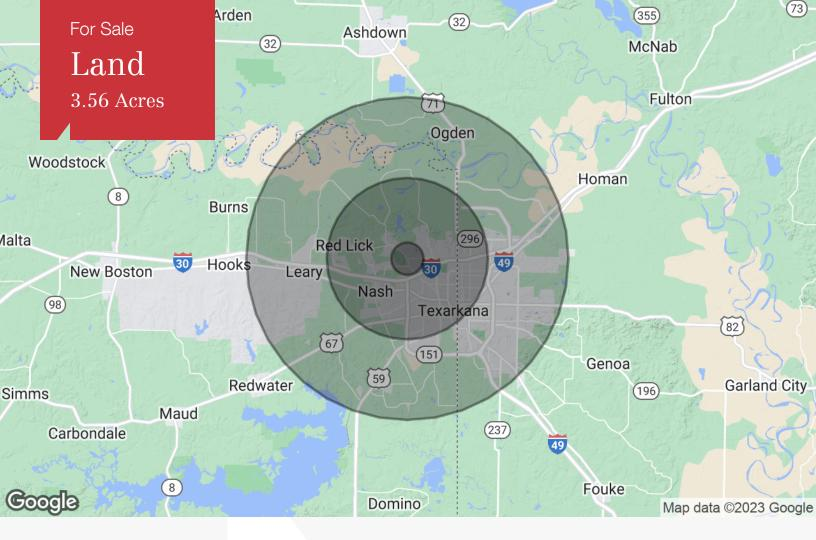








2603 Texas Boulevard Suite 101 Texarkana, TX 75503 903 793 2666 tel amreal.com



Population	1 Mile	5 Miles	10 Miles
TOTAL POPULATION	2,435	61,927	106,833
MEDIAN AGE	38.2	35.4	36.2
MEDIAN AGE (MALE)	32.6	32.3	34.1
MEDIAN AGE (FEMALE)	43.4	38.5	38.6
Households & Income	1 Mile	5 Miles	10 Miles
TOTAL HOUSEHOLDS	1,020	24,085	39,930
# OF PERSONS PER HH	2.4	2.6	2.7
AVERAGE HH INCOME	\$81,603	\$55,724	\$55,812
AVERAGE HOUSE VALUE	\$173,319	\$137,883	\$138,657
Race	1 Mile	5 Miles	10 Miles
% WHITE	83.1%	64.5%	65.2%
% BLACK	9.4%	31.0%	31.0%
% ASIAN	1.5%	0.6%	0.8%
% HAWAIIAN	0.0%	0.0%	0.0%
% INDIAN	1.3%	0.6%	0.6%
% OTHER	4.7%	3.2%	2.4%
Ethnicity	1 Mile	5 Miles	10 Miles
% HISPANIC	9.2%	6.6%	5.6%

^{*} Demographic data derived from 2020 ACS - US Census

