LAND FOR SALE

2.29+/- ACRE TRACT AVAILABLE FOR SALE

15219 Hwy 44, Gonzales, LA 70737





SALE PRICE: \$179,000

AVAILABLE SF:

LOT SIZE: 2.29 Acres

ZONING: MU

PRICE / SF: \$1.79

PROPERTY OVERVIEW

Great tract for commercial or residential development. Pipeline crosses the front of property. Property measures 95x995 sf.

PROPERTY HIGHLIGHTS

- Mobile Allowed
- · City Water and Sewer

KW COMMERCIAL

8686 Bluebonnet Boulevard, Suite A Baton Rouge, LA 70810

DAVID VERCHER

LAND FOR SALE

2.29+/- ACRE TRACT AVAILABLE FOR SALE

15219 Hwy 44, Gonzales, LA 70737







KW COMMERCIAL

8686 Bluebonnet Boulevard, Suite A Baton Rouge, LA 70810

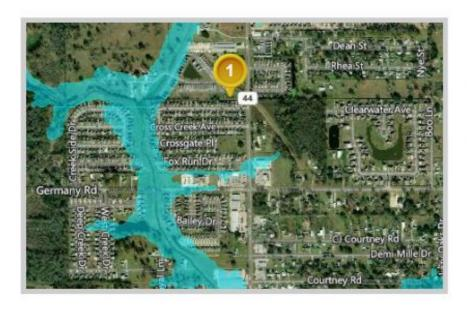
DAVID VERCHER

2.29+/- ACRE TRACT AVAILABLE FOR SALE

15219 Hwy 44, Gonzales, LA 70737



Louisiana Flood Map 15000 Hwy 44 Gonzales LA 70737



Visible Layers Effective FIRM Bing Hybird

Point Coordinates Point # Lat., Long. 1 30.288, -90.9223

Flood information in this table is from the:

Effective FIRM

Point	Panel ID	Flood Zone	BFE	Ground Elevation	Wind Speed*
1	22005C0045E 8/16/2007	X PROTECTED BY LEVEE	out	17.4	128 mph

- Ground Elevation is provided by USGS's elevation web service which provides the best available data for the specified point. If unable to find elevation at the specified point, the service returns an extremely large, negative value (-1.79769313486231E+308).
- LRC (Louisiana Residential Code) Wind Speed as of February 1, 2018 is provided by Applied Technology Council's Wind Speed Service. This
 "Ultimate Design Wind Speed" must be used with the 2015 and later versions of the International Residential Code. See wind speed maps
 (http://maps.lsuagcenter.com/windspeed/) for earlier standards and applicable code versions.

Floodplain data that is shown on this map is the same data that your flood plain administrator uses. This web product is not considered an official FEMA Digital Flood Insurance Rate Map (DFIRM). It is provided for information purposes only, and it is not intended for insurance rating purposes. Please contact your local floodplain administrator for more information or to view an official copy of the FIRM or DFIRM.

KW COMMERCIAL

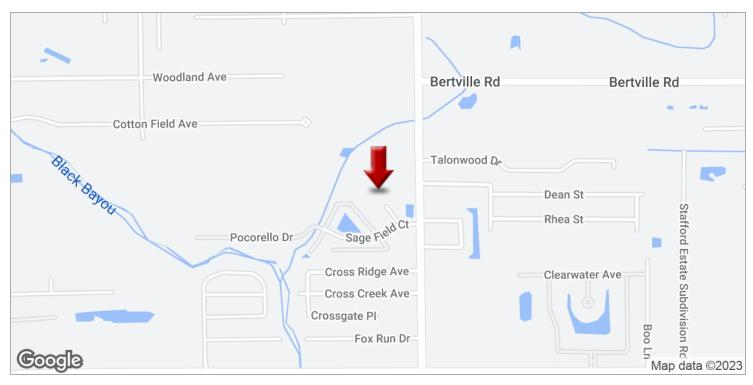
8686 Bluebonnet Boulevard, Suite A Baton Rouge, LA 70810

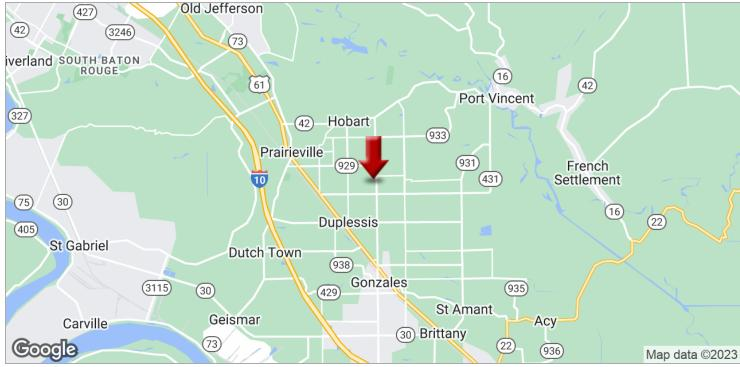
DAVID VERCHER

2.29+/- ACRE TRACT AVAILABLE FOR SALE



15219 Hwy 44, Gonzales, LA 70737





KW COMMERCIAL

8686 Bluebonnet Boulevard, Suite A Baton Rouge, LA 70810

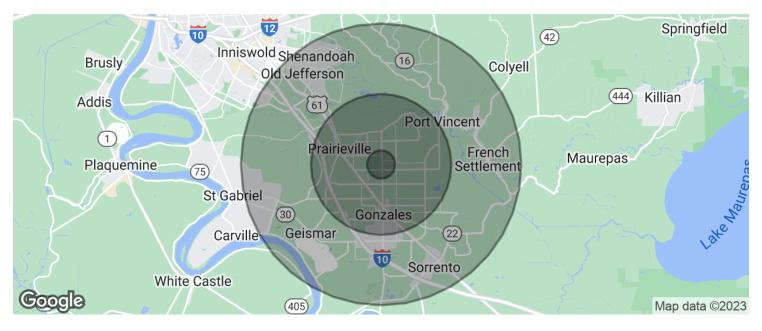
DAVID VERCHER

LAND FOR SALE

2.29+/- ACRE TRACT AVAILABLE FOR SALE



15219 Hwy 44, Gonzales, LA 70737



POPULATION	1 MILE	5 MILES	10 MILES
Total population	2,732	66,794	138,871
Median age	36.0	34.0	34.9
Median age (Male)	32.8	32.4	33.2
Median age (Female)	36.7	35.7	36.5
HOUSEHOLDS & INCOME	1 MILE	5 MILES	10 MILES
Total households	1,012	23,640	49,329
# of persons per HH	2.7	2.8	2.8
Average HH income	\$68,322	\$78,256	\$83,217
Average house value	\$184,776	\$166,834	\$208,632

^{*} Demographic data derived from 2020 ACS - US Census

KW COMMERCIAL

8686 Bluebonnet Boulevard, Suite A Baton Rouge, LA 70810 DAVID VERCHER