



OFFERING SUMMARY

OFFERING SUMMARY	
Available SF:	2,900 SF
Lease Rate:	\$24.00 SF/yr (MG)
Lot Size:	1.5 Acres
Year Built:	1999
Building Size:	13,290
Renovated:	2018
Zoning:	B-3 CUD
Market:	Raleigh-Durham
Submarket:	Johnston County
Traffic Count:	10,000
Partr	Adam C

PROPERTY OVERVIEW

This shopping center is located in the heart of the hotel and restaurant district along I-95 between exits 95 and 97, a quarter mile south of the Carolina Premium Outlets. It's facade was updated summer 2018. Firehouse Subs, Tropical Smoothie Cafe, Vero's Pizzeria, Burney's Sweets & More and a 15 year nail salon tenant anchor the center. This area experiences high overnight traffic from I-95, along with it's local traffic draw.

PROPERTY HIGHLIGHTS

- High visibility and easy access for Interstate and local traffic
- High draw from existing tenants: Firehouse Subs, Burney's, Venero's Pizzeria, and a nail salon
- Cross access easement with adjoining center with Starbucks, Chipotle and Buffalo Wild Wings




Adam Capani, CCIMJim Perricone919.585.5569919.585.5321acapani@partnerscrnc.comjperricone@partnerscrnc.com

EXECUTIVE SUMMARY

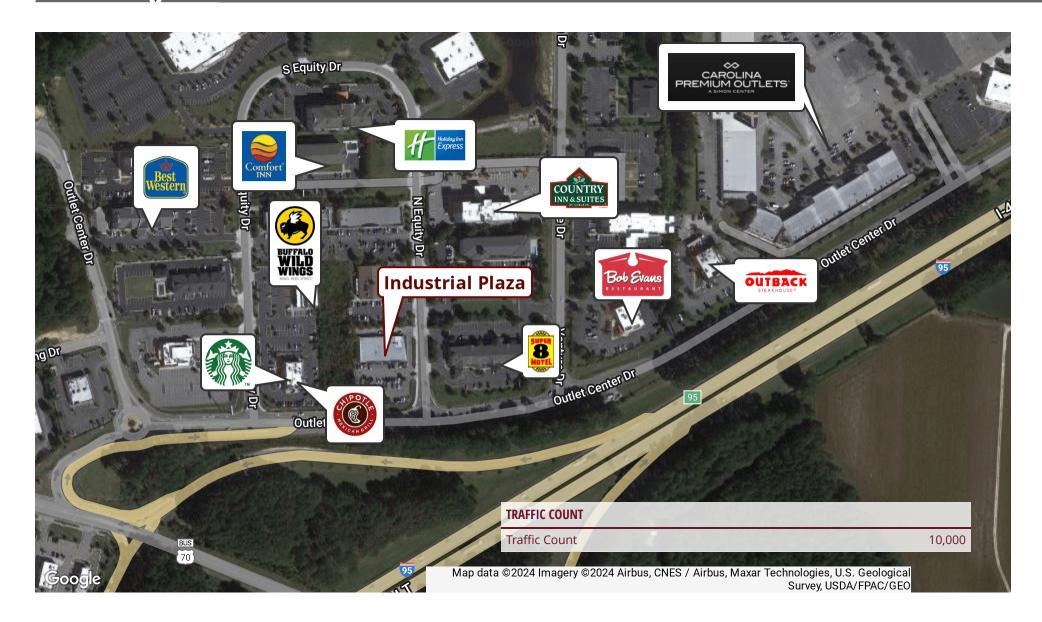




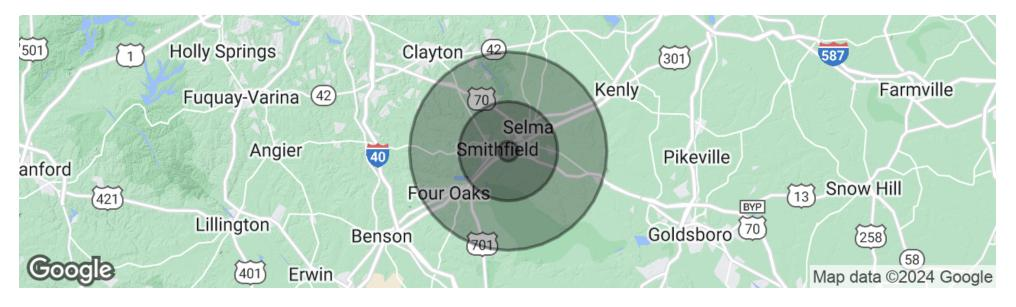
SUITE	TENANT	SIZE (SF)	LEASE TYPE	LEASE RATE	DESCRIPTION
511 Outlet Center Drive	Tropical Smoothie Cafe	1,300 SF	Modified Gross	N/A	Leased
513 Outlet Center Dr	Available	2,900 SF	Modified Gross	\$24.00 SF/yr	2nd gen. retail
515 Outlet Center Drive	Firehouse Subs	1,960 SF	Modified Gross	N/A	Leased
517 Outlet Center Drive	Burneys Bakery	1,900 SF	Modified Gross	N/A	Leased
519 Outlet Center Drive	Vero's Pizzeria	2,100 SF	Modified Gross	N/A	Leased
521 Outlet Center Drive	Perfect 10 Nails	3,230 SF	Modified Gross	N/A	Leased











1 MILE	5 MILES	10 MILES
941	21,842	64,583
43.2	39.8	37.9
36.5	36.9	36.1
47.9	42.1	39.5
1 MILE	5 MILES	10 MILES
380	8,533	24,381
2.5	2.6	2.6
\$49,422	\$52,996	\$54,884
+++++++++++++++++++++++++++++++++++++++		\$180,652
	941 43.2 36.5 47.9 1 MILE 380 2.5 \$49,422	941 21,842 43.2 39.8 36.5 36.9 47.9 42.1 1 MILE 5 MILES 380 8,533 2.5 2.6

* Demographic data derived from 2020 ACS - US Census

