




27325 Juban Rd Denham Springs, LA 70726



Property Description

Vacant lot on Juban Road near I-12 and Buddy Ellis Rd, this +/- 1.296 Acre Lot is located in a rapidly developing area. Located in Flood Zone X.

Property Highlights

- +/- 1.296 Acres
- Easy Access to I-12 and Juban Crossing
- Flood Zone X
- 4,634 AADT (2005)

Location Description

Located on Juban Rd across from Buddy Ellis Rd near the I-12 Exit

Offering Summary

| Sale Pric | e: | \$699,000 |
|-----------|----|-------------|
| Lot Size: | | 1.296 Acres |

Brent Garrett

225.978.2071



27325 Juban Rd Denham Springs, LA 70726

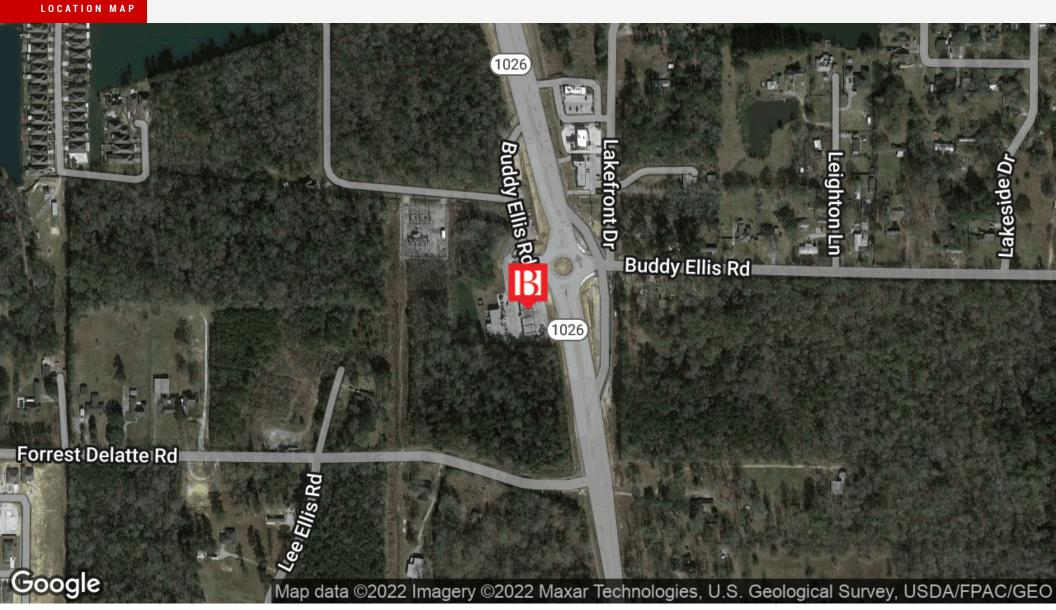


Brent Garrett

225.978.2071



27325 Juban Rd Denham Springs, LA 70726



Brent Garrett

225.978.2071

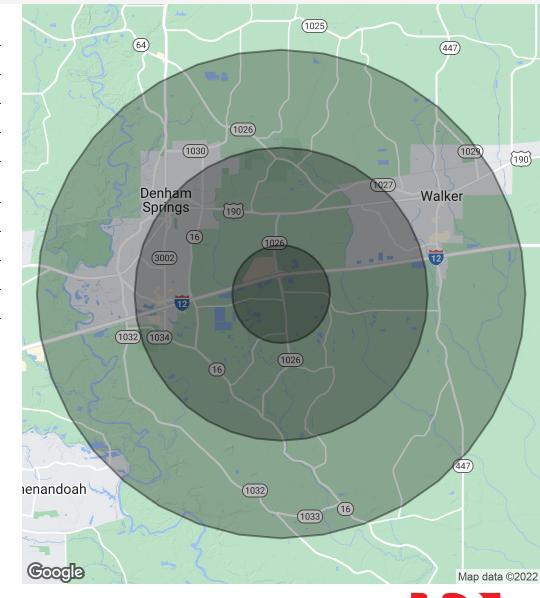


27325 Juban Rd Denham Springs, LA 70726

DEMOGRAPHICS MAP & REPORT

| Population | 1 Mile | 3 Miles | 5 Miles |
|----------------------|-----------|-----------|-----------|
| Total Population | 2,866 | 28,545 | 64,772 |
| Average Age | 45.6 | 36.6 | 37.0 |
| Average Age (Male) | 45.9 | 35.2 | 35.4 |
| Average Age (Female) | 45.3 | 36.0 | 36.9 |
| Households & Income | 1 Mile | 3 Miles | 5 Miles |
| Total Households | 1,172 | 10,741 | 26,244 |
| # Of Persons Per HH | 2.4 | 2.7 | 2.5 |
| Average HH Income | \$88,480 | \$74,825 | \$72,164 |
| Average House Value | \$398,080 | \$248,254 | \$228,610 |

^{*} Demographic data derived from 2020 ACS - US Census



Brent Garrett

225.978.2071

